

SAN FRANCISCO PLANNING DEPARTMENT

Executive Summary Conditional Use

HEARING DATE: JUNE 12, 2014 CONSENT CALENDAR 1650 Mission St. Suite 400 San Francisco, CA 94103-2479

Reception:

415.558.6378

Fax: **415.558.6409**

Planning Information: 415.558.6377

Date: May 30, 2014 Case No.: **2013.1656C**

Project Address: 722 South Van Ness Avenue

Zoning: RTO-M (Residential, Transit-Oriented – Mission Neighborhood)

Mission Alcohol Beverage Special Use Subdistrict Fringe Financial Service Residential Use District

50-X Height and Bulk District

Block/Lot: 3590/003

Project Sponsor: Andy Wong & Victoria Lam

238 Tulare Street Brisbane, CA 94005

Staff Contact: Danielle J. Harris – 415.575.9102

danielle.j.harris@sfgov.org

Recommendation: Approval with Conditions

PROJECT DESCRIPTION

The Project Sponsor seeks a Conditional Use Authorization, pursuant to Planning Code Sections 209.3(f), 303, and 317 to allow the conversion of a two-story single-family dwelling unit over garage into a childcare facility for a maximum of 50 children (d.b.a. Petit Explorer Day School). The proposed child-care facility is approximately 4,000 square feet with an approximately 1,200 square foot garage below. The proposed facility consists of two class rooms, a kitchen, and a children's restroom on the main level occupying a total area of approximately 2,000 square feet. The second floor consists of three classrooms, three office spaces and a break room, totaling approximately 2,000 square feet. The garage floor consists of two existing off-street parking spaces, storage space, a new accessible entry and lift. The proposed facility will have access to a 1,129 square foot outdoor play area in the rear yard of the subject property. The proposed facility would operate Monday through Friday from 7:30 AM to 6:00 PM, serving children from ages two to five years, and will be operated by seven teachers and one administrative staff member. The Project Sponsor expects the proposed facility to typically provide care for 32-50 children throughout the day. Drop-off times for children will be between 7:30 and 10:00 AM and pick-up time for children will be between 3:00 and 6:00 PM. There is an existing white curb for passenger loading in front of the subject property as well as at the adjacent church site, providing for approximately four vehicles at one time. In addition, the Project Sponsor is proposing staff and parent volunteers to facilitate student drop-offs and pick-ups. The operator will also be required to obtain a State issued license to operate the proposed childcare facility and adhere to the Child-care Center General Licensing Requirements of the State of California. Physical improvements to the existing building include restroom upgrades to comply with Americans with Disabilities Act (ADA) regulations and adding an ADA Limited Use/Limited Application (LULA) lift for handicap access. No physical expansion of the existing building is proposed.

Executive Summary Hearing Date: June 12, 2014

SITE DESCRIPTION AND PRESENT USE

The project is located on the west side of South Van Ness Avenue, between 18th and 19th Streets, Lot 003 of Assessor's Block 3590. The subject lot is approximately 3,794 square feet. The subject property is located within the Residential, Transit-Oriented-Mission Neighborhood (RTO-M) Zoning District and the 50-X Height and Bulk District. The property is developed with a three-story residential building, which served as the former parish house of the adjacent Korean Presbyterian Church. It currently serves as the Sunday school for the church; however the last legal use for the building was a single-family residence. The building has not been used as a residence for over 20 years.

SURROUNDING PROPERTIES AND NEIGHBORHOOD

The project site is located on the western side of the 700 block of South Van Ness Avenue. The immediate neighborhood context along South Van Ness Avenue is characterized by primarily multi-family residential buildings with a mix of other uses, including a number of schools. Buildings in the vicinity typically range from two to four stories in height. The zoning districts beyond the RTO-M Zoning District are Neighborhood Commercial (NC-3), Urban Mixed Use (UMU), and Moderate Mixed Residential (RM-2) Zoning Districts.

ENVIRONMENTAL REVIEW

The Project is exempt from the California Environmental Quality Act ("CEQA") as a Class 1 categorical exemption.

HEARING NOTIFICATION

ТҮРЕ	REQUIRED PERIOD	REQUIRED NOTICE DATE	ACTUAL NOTICE DATE	ACTUAL PERIOD
Classified News Ad	20 days	May 23, 2014	May 23, 2014	20 days
Posted Notice	20 days	May 23, 2014	May 23, 2014	20 days
Mailed Notice	20 days	May 23, 2014	May 23, 2014	20 days

The proposal requires a Section 311-neighborhood notification, which was conducted in conjunction with the Conditional Use Authorization notification.

PUBLIC COMMENT

To date, the Department has received one phone inquiry regarding proposal, but no public opposition.

ISSUES AND OTHER CONSIDERATIONS

The proposed child-care facility will provide child-care for a maximum of 50 children, which permits up to one parking space for each 25 children per Planning Code Section 151.1. There are two off-street spaces provided in the existing garage.

Executive Summary CASE NO. 2013.1656C Hearing Date: June 12, 2014 722 South Van Ness Avenue

Based on the San Francisco Citywide Nexus Analysis from March 2014, it is projected that the childcare demand for preschool aged children is projected to increase approximately 17% by the year 2020. The proposed child-care facility will aid in accommodating this projected near-future demand.

The Project is proposing to be open until 6:00 P.M., which better accommodates parents that work full-time and low-income families.

REQUIRED COMMISSION ACTION

In order for the project to proceed, the Commission must grant Conditional Use Authorization to allow the establishment of a child-care facility for 15 or more children within the Residential, Transit-Oriented (RTO)-Mission Neighborhood Zoning District, pursuant to Planning Code Section 209.3(f),303, and 317.

BASIS FOR RECOMMENDATION

- The Project meets all applicable requirements of the Planning Code.
- The Project promotes small business ownership and employment opportunities. According to the Project Sponsor, the proposed child-care facility will be operated by a staff of seven full-time employees.
- The Project is compatible with the surrounding neighborhood and does not propose any exterior modifications or expansion to the existing building. Thus, neighborhood character is preserved.
- The use is desirable as it will provide a vital service for the residents of the neighborhood.
- The proposed child-care facility is desirable because it will improve the number of neighborhood serving amenities, which will help strengthen the sense of identity, generate greater neighborhood interest and participation in neighborhood activities, contribute to making a safer neighborhood, and provide a much needed service to the immediate residents.
- The General Plan encourages and supports child-care facility.
- The need for preschool services for children between the ages of 2 and 5 is projected to increase approximately 17% by the year 2020.
- The project would not displace any existing residential tenants.

RECOMMENDATION:

Approval with Conditions

Attachments:

Parcel Map Sanborn Map Aerial Photograph Zoning Map Height & Bulk Map Project Sponsor Submittal, including:

- Plans
- Site Photographs

Executive Summary Hearing Date: June 12, 2014

CASE NO. 2013.1656C 722 South Van Ness Avenue

Attachment Checklist

	Executive Summary		Project sponsor submittal
	Draft Motion		Child-care Facility Program
	Environmental Determination		Child-care Facility Pick-Up/Drop-Off Plan
	Zoning District Map		Drawings: Existing Conditions
	Height & Bulk Map		Check for legibility
	Parcel Map		Drawings: Proposed Project
	Sanborn Map		Check for legibility
	Aerial Photo		3-D Renderings (new construction or significant addition)
	Context Photos		Check for legibility
	Site Photos		Wireless Telecommunications Materials
			Health Dept. review of RF levels
			RF Report
			Community Meeting Notice
			Housing Documents
			Inclusionary Affordable Housing Program: Affidavit for Compliance
			Residential Pipeline
]	Exhibits above marked with an "X" are inc	cludeo	d in this packet <u>DJH</u>
			Planner's Initials

I:\Cases\2013\2013.1656 - 722 South Van Ness Avenue\722 South Van Ness ExecutiveSummary_v2.doc



SAN FRANCISCO PLANNING DEPARTMENT

Subject to: (Select only II applicable)	
☐ Affordable Housing (Sec. 415)	☐ First Source Hiring (Admin. Code)
☐ Jobs Housing Linkage Program (Sec. 413)	☐ Child Care Requirement (Sec. 414)

1650 Mission St. Suite 400 San Francisco, CA 94103-2479

Reception: 415.558.6378

Fax:

415.558.6409

Planning Information: **415.558.6377**

Planning Commission Draft Motion

□ Other

HEARING DATE: JUNE 12, 2014

Date: May 30, 2014 Case No.: **2013.1656C**

☐ Downtown Park Fee (Sec. 412)

Project Address: 722 SOUTH VAN NESS AVENUE

Zoning: RTO-M (Residential, Transit-Oriented – Mission Neighborhood)

Mission Alcohol Beverage Special Use Subdistrict Fringe Financial Service Residential Use District

50-X Height and Bulk District

Block/Lot: 3590/003

Project Sponsor: Andy Wong & Victoria Lam

238 Tulare Street Brisbane, CA 94005

Staff Contact: Danielle J. Harris – 415.575.9102

danielle.j.harris@sfgov.org

Recommendation: Approval with Conditions

ADOPTING FINDINGS RELATING TO THE APPROVAL OF A CONDITIONAL USE AUTHORIZATION PURSUANT TO PLANNING CODE SECTIONS 209.3(f), 303, AND 317 TO CONVERT A SINGLE FAMILY DWELLING INTO A CHILD-CARE FACILITY FOR 15 OR MORE CHILDREN (D.B.A. PETIT EXPLORER DAY SCHOOL) WITHIN AN RTO-M (RESIDENTIAL, TRANSIT-ORIENTED – MISSION NEIGHBORHOOD)ZONING DISTRICT, AND A 50-X HEIGHT AND BULK DISTRICT.

PREAMBLE

On November 14, 2013, Andy Wong and Victoria Lam (hereinafter "Project Sponsor") filed an application with the Planning Department (hereinafter "Department") for Conditional Use Authorization under Planning Code Sections 209.3(f), 303, and 317 to convert a single-family dwelling into a child-care facility for 15 or more children (d.b.a. Petit Explorer Day School) within an RTO-M (Residential, Transit-Oriented – Mission Neighborhood) Zoning District with a 40-X Height and Bulk designation.

On June 12, 2014, the San Francisco Planning Commission (hereinafter "Commission") conducted a duly noticed public hearing at a regularly scheduled meeting on Conditional Use Application No. 2013.1656C.

CASE NO. 2013.1656C 722 S. Van Ness Avenue

The Project is exempt from the California Environmental Quality Act ("CEQA") as a Class 1 categorical exemption under CEQA.

The Commission has heard and considered the testimony presented to it at the public hearing and has further considered written materials and oral testimony presented on behalf of the applicant, Department staff, and other interested parties.

MOVED, that the Commission hereby authorizes the Conditional Use requested in Application No. 2013.1656C, subject to the conditions contained in "EXHIBIT A" of this motion, based on the following findings:

FINDINGS

Having reviewed the materials identified in the preamble above, and having heard all testimony and arguments, this Commission finds, concludes, and determines as follows:

- 1. The above recitals are accurate and constitute findings of this Commission.
- 2. Site Description and Present Use. The project is located on the west side of South Van Ness Avenue, between 18th and 19th Streets, Lot 003 of Assessor's Block 3590. The subject lot is approximately 3,794 square feet. The subject property is located within the Residential, Transit-Oriented-Mission Neighborhood (RTO-M) Zoning District and the 50-X Height and Bulk District. The property is developed with a three-story residential building, which served as the former parish house of the adjacent Korean Presbyterian Church. It currently serves as the Sunday school for the church; however the last legal use for the building was a single-family residence. The building has not been used as a residence for over 20 years.
- 3. Surrounding Properties and Neighborhood. The project site is located on the western side of the 700 block of South Van Ness Avenue. The immediate neighborhood context along South Van Ness Avenue is characterized by primarily multi-family residential buildings with a mix of other uses, including a number of schools. Buildings in the vicinity typically range from two to four stories in height. The zoning districts beyond the RTO-M Zoning District are Neighborhood Commercial (NC-3), Urban Mixed Use (UMU), and Moderate Mixed Residential (RM-2) Zoning Districts.
- 4. Project Description. The Project Sponsor seeks a Conditional Use Authorization, pursuant to Planning Code Sections 209.3(f), 303, and 317 to allow the conversion of a two-story single-family dwelling unit over garage into a child-care facility for a maximum of 50 children (d.b.a. Petit Explorer Day School). The proposed child-care facility is approximately 4,000 square feet with an approximately 1,200 square foot garage below. The proposed facility consists of two class rooms, a kitchen, and a children's restroom on the main level occupying a total area of approximately 2,000 square feet. The second floor consists of three classrooms, three office spaces and a break room, totaling approximately 2,000 square feet. The garage floor consists of two existing off-street parking spaces, storage space, a new accessible entry and lift. The proposed facility will have access to a 1,129 square foot outdoor play area in the rear yard of the subject property. The

proposed facility would operate Monday through Friday from 7:30 AM to 6:00 PM, serving children from ages two to five years, and will be operated by seven teachers and one administrative staff member. The Project Sponsor expects the proposed facility to typically provide care for 32-50 children throughout the day. Drop-off times for children will be between 7:30 and 10:00 AM and pick-up time for children will be between 3:00 and 6:00 PM. There is an existing white curb for passenger loading in front of the subject property as well as at the adjacent church site, providing for approximately four vehicles at one time. In addition, the Project Sponsor is proposing staff and parent volunteers to facilitate student drop-offs and pick-ups. The operator will also be required to obtain a State issued license to operate the proposed child-care facility and adhere to the Child-care Center General Licensing Requirements of the State of California. Physical improvements to the existing building include restroom upgrades to comply with Americans with Disabilities Act (ADA) regulations and adding an ADA Limited Use/Limited Application (LULA) lift for handicap access. No physical expansion of the existing building is proposed.

- 5. **Public Comment.** To date, the Department has received one phone inquiry regarding proposal, but no public opposition.
- 6. **Planning Code Compliance:** The Commission finds that the Project is consistent with the relevant provisions of the Planning Code in the following manner:
 - A. **Institutions Child Care Facility.** Planning Code Section 209.3(f) requires Conditional Use authorization for child care facilities providing less than 24 hour care for 15 or more children by licensed personnel and meeting the open space and other requirements of the State of California within a RTO-M Zoning District.

The Project Sponsor seeks Conditional Use Authorization to establish a child care facility providing less than 24 hour care for more than 15 children within an RTO-M Zoning District.

B. **Floor Area Ratio.** Planning Code Section 124 requires an FAR (Floor Area Ratio) of 1.8 to 1 in RTO-M Zoning Districts.

The Project would result in a non-residential FAR ratio of approximately 1.36. The maximum floor area allowed would be approximately 6,615 square feet. The Project proposes a non-residential area of approximately 5,000 square feet.

C. **Front Setback.** Planning Code Section 132 requires front setbacks so that buildings relate to the setbacks provided by adjacent buildings.

The subject building has an existing code complying front setback of approximately 12 feet, which is within the average depth of the two adjacent properties. No changes to the front setback are proposed.

CASE NO. 2013.1656C 722 S. Van Ness Avenue

D. **Rear Yard.** Planning Code Section 134 establishes rear yard requirements for all districts. In the RTO-M Zoning District, a minimum 45 percent rear yard is required, which, for the subject site, represents a rear yard depth of approximately 55 feet.

The subject building provides an existing code complying rear yard setback of approximately 42 feet, which is within the average depth of the two adjacent properties. No changes are proposed.

E. **Parking.** Planning Code Section 151.1 establishes off-street parking requirements for uses within the RTO-M Zoning District. The amount of parking permitted for a child-care facility is up to one space for each 25 children.

A child-care facility with a maximum of 50 children is not required to provide any off-street parking spaces within the RTO-M Zoning District. The proposed number of off-site parking spaces is 2 in an existing garage on the site. The proposed Project complies with Planning Code Section 151.1.

F. **Loading.** Planning Code Section 152 establishes freight loading requirements for uses within the RTO-M Zoning District. The freight loading is required for uses or structures with over 100,000 square feet of gross floor area.

The proposed child-care facility is approximately 4,000 square feet and does not require any freight loading.

G. **Bicycle Parking.** Planning Code Section 155 establishes bicycle parking requirements for all uses. The amount of bicycle parking required for a child-care facility is one Class 1 Bicycle Parking space for every 20 children and one Class 2 Bicycle Parking space for every 20 children.

A child-care facility with a maximum of 50 children is required to provide three Class 1 Bicycle Parking spaces and three Class 2 Bicycle Parking spaces. The three required Class 1 Bicycle Parking spaces are provided within the garage and the three required Class 2 Bicycle Parking spaces are provided within the front setback of the subject property. The Project complies with Planning Code Section 155.

- 7. **Planning Code Section 303** establishes criteria for the Planning Commission to consider when reviewing applications for Conditional Use approval. On balance, the project does comply with said criteria in that:
 - A. The proposed new uses and building, at the size and intensity contemplated and at the proposed location, will provide a development that is necessary or desirable, and compatible with, the neighborhood or the community.

The Project is compatible with the surrounding neighborhood as the proposed child care facility will occupy the existing single-family residence. The Project will not expand the existing building envelope and will not create any further physical impacts upon light, air or midblock open space. The use is

desirable as it will provide a vital service for the residents of the neighborhood, especially those for patrons with children. The proposed use will complement the existing neighborhood services currently available and enhance services in this neighborhood.

The Project is desirable for and compatible with the neighborhood in that it provides a needed service for the neighborhood. The San Francisco Citywide Nexus Analysis from March 2014 has projected that the childcare demand for preschool aged children is projected to increase approximately 17% by the year 2020.

- B. The proposed project will not be detrimental to the health, safety, convenience or general welfare of persons residing or working in the vicinity. There are no features of the project that could be detrimental to the health, safety or convenience of those residing or working the area, in that:
 - i. Nature of proposed site, including its size and shape, and the proposed size, shape and arrangement of structures;

The Project is not detrimental to the area since it does not involve any physical expansion to the existing building. Changing the use from residential to a child-care facility will not be detrimental to the health, safety, convenience or general welfare of the nearby residents or workers. The Project will not be injurious to existing properties or improvements or potential developments in the area. The existing building will remain intact.

ii. The accessibility and traffic patterns for persons and vehicles, the type and volume of such traffic, and the adequacy of proposed off-street parking and loading;

The proposed child care facility is intended to meet the needs of the immediate neighborhood and should not generate significant amounts of vehicular trips citywide. The Project has an existing loading zone curb along the street frontage (shared with the adjacent church) that can accommodate approximately four cars at one time. The Project Sponsor is providing two off-site parking spaces on the site, although none are required by Code. South Van Ness Avenue is an arterial street with on-street parking. The existing loading zone will aid in allowing vehicles to safely access the site during drop off and pick up times.

iii. The safeguards afforded to prevent noxious or offensive emissions such as noise, glare, dust and odor;

No noxious or offensive emissions such as noise, glare, dust and odor are expected to be emitted during normal operations. The Project is exempt from environmental review.

iv. Treatment given, as appropriate, to such aspects as landscaping, screening, open spaces, parking and loading areas, service areas, lighting and signs;

CASE NO. 2013.1656C 722 S. Van Ness Avenue

The Project does not propose any change to the existing landscaping. Any proposed signage will be subject to the review and approval of the Planning Department.

C. That the use as proposed will comply with the applicable provisions of the Planning Code and will not adversely affect the General Plan.

The Project complies with all relevant requirements and standards of the Planning Code and is consistent with objectives and policies of the General Plan as detailed below

- 8. **Dwelling Unit Removal Guidelines.** The Planning Commission shall consider these criteria in the review of applications for Conversation of Residential Units, pursuant to Planning Code Section 317.
 - a. Whether conversion of the unit(s) would eliminate only owner occupied housing, and if so, for how long the unit(s) proposed to be removed were owner occupied;

The subject property has not been used as residential space for over 20 years. It currently owned and operated by the adjacent Korean Presbyterian Church and serves as a Sunday school for the church. The Project Sponsor is leasing this property for use as a child-care facility.

b. Whether Residential Conversation would provide desirable new non-residential use(s) appropriate for the neighborhood and adjoining district(s);

The Project is compatible with the surrounding neighborhood as the proposed child care facility will occupy an existing single-family residence. The area is characterized by primarily multifamily residential buildings with a mix of other uses, including a number of schools. The child-care facility is compatible with many of the education and children oriented uses within the area. The Project will not expand the existing building envelope and will not create any further physical impacts upon light, air or midblock open space. The Project would enhance services in this largely residential neighborhood, specifically those for children. Given that there would be no change to the building, the Project is appropriate for the neighborhood.

In districts where Residential Uses are not permitted, whether Residential Conversion
will bring the building closer into conformance with the uses permitted in the zoning
district;

Residential Uses are permitted within the RTO-M Zoning District at a permitted density not exceeding one dwelling unit for each 600 square feet of lot area (3,794 square feet). Therefore, six dwelling units are permitted on the lot. The prevailing density in the area is three or more units per lot. The conversion of the structure from residential to a child-care facility will not change the prevailing character in the surrounding neighborhood, as it will maintain the building's current size. No physical expansion is proposed to the existing building.

d. Whether conversion of the unit(s) will be detrimental to the City's housing stock;

The loss of one dwelling unit through the conversion of the structure from residential to a child-care facility will not be detrimental to the City's housing stock, since the residence has not been housed residential tenants for over 20 years. Additionally, the kitchen is being maintained so that future conversion back into a residential use is possible.

e. Whether the conversion of the unit(s) is necessary to eliminate design, functional, or habitability deficiencies that cannot otherwise be corrected.

There are no design or functional deficiencies in the structure. However, the conversion of the structure from residential to a child-care facility will not remove the kitchen. Therefore, the future conversion back into a single-family residential unit is possible.

f. Whether the Residential Conversion will remove Affordable Housing, or units subject to the Rent Stabilization and Arbitration Ordinance.

Since the residence was originally used as the parish house and has not been housed a residential tenants for over 20 years, there is no record of the unit ever being under rent control or as an affordable housing unit.

9. **General Plan Compliance.** The Project is, on balance, consistent with the following Objectives and Policies of the General Plan:

COMMERCE AND INDUSTRY

Objectives and Policies

OBJECTIVE 1:

MANAGE ECONOMIC GROWTH AND CHANGE TO ENSURE ENHANCEMENT OF THE TOTAL CITY LIVING AND WORKINIG ENVIRONMENT.

Policy 1.1:

Encourage development which provides substantial net benefits and minimizes undesirable consequences. Discourage development that has substantial undesirable consequences that cannot be mitigated.

The Project would enhance the city living and working environment by providing needed child care services for residents and workers within the City. The Project would also need to comply with State licensing requirements for child care facilities, thus minimizing possible undesirable consequences from such an operation.

OBJECTIVE 2:

MAINTAIN AND ENHANCE A SOUND AND DIVERSE ECONOMIC BASE AND FISCAL STRUCTURE FOR THE CITY.

Draft Motion No. CASE NO. 2013.1656C Hearing Date: June 12, 2014 722 S. Van Ness Avenue

Policy 2.1:

Seek to retain existing commercial and industrial activity and to attract new such activity to the City.

Policy 3:

Maintain a favorable social cultural climate in the city in order to enhance its attractiveness as a firm location.

The Project will enhance the diverse economic base of the City by providing services for residents with children and ensuring families with children are accommodated. The proposed facility will also be open until 6:00 P.M., thus better accommodating parents that work full-time and low-income families.

OBJECTIVE 3:

EMPLOYMENT OPPORTUNITIES PROVIDE **EXPANDED** FOR CITY RESIDENTS, PARTICULARLY THE UNEMPLOYED AND ECONOMICALLY DISADVANTAGED

Policy 3.1:

Promote the attraction, retention and expansion of commercial and industrial firms which provide employment improvement opportunities for unskilled and semi-skilled workers.

The Project will provide additional employment opportunities for San Francisco residents. Also, the provision of child care services is an amenity that would attract and/or retain workers.

GOVERNMENT, HEALTH AND EDUCATION SERVICES

Objectives and Policies

OBJECTIVE 7:

ENHANCE SAN FRANCISCO'S POSITION AS A NATIONAL AND REGINAL CENTER FOR GOVERNMENT, HEALTH, AND EDUCATIONAL SERVICES.

Policy 7.2:

Encourage the extension of needed health and educational services, but manage expansion to avoid or minimize disruption of adjacent residential areas.

The proposed child care center will provide educational services for the children of San Francisco residents. No physical expansion is proposed to the existing building and a majority of the proposed child care facility's activities will take place indoors, hence the adjacent residential uses will not be disrupted.

- 10. Planning Code Section 101.1(b) establishes eight priority-planning policies and requires review of permits for consistency with said policies. On balance, the project does comply with said policies in that:
 - A. That existing neighborhood-serving retail uses be preserved and enhanced and future opportunities for resident employment in and ownership of such businesses be enhanced.

CASE NO. 2013.1656C 722 S. Van Ness Avenue

No neighborhood-serving retail would be displaced by the Project and the Project Sponsor is proposing to hire seven teachers and one administrative staff to operate the proposed child-care facility.

B. That existing housing and neighborhood character be conserved and protected in order to preserve the cultural and economic diversity of our neighborhoods.

The Project does not involve any physical alterations of expansion to the subject property and thus will not adversely affect existing housing or character of the neighborhood.

C. That the City's supply of affordable housing be preserved and enhanced,

The Project does not propose the removal of any affordable housing.

D. That commuter traffic not impede MUNI transit service or overburden our streets or neighborhood parking.

Due to the nature of the Project, there are no anticipated adverse effects upon MUNI service or on neighborhood parking. The site is located on South Van Ness Avenue and is well served by transit. There are five MUNI bus lines (12, 14, 22, 33, and 49) within two block of the project. Presumably, employees would commute by transit, thereby mitigating possible effects on street parking. Potentially parents and children could also commute by transit further reducing parking demands.

E. That a diverse economic base be maintained by protecting our industrial and service sectors from displacement due to commercial office development, and that future opportunities for resident employment and ownership in these sectors be enhanced.

The Project will not displace any service or industry establishment. Approval of this Project will not adversely affect any industrial or service sector jobs. Rather, it will create seven new service sector employment opportunities for workers of that sector.

F. That the City achieve the greatest possible preparedness to protect against injury and loss of life in an earthquake.

The Project will not impact the subject property's ability to withstand an earthquake and all interior improvements shall meet the structural and seismic safety requirements of the City Building Code

G. That landmarks and historic buildings be preserved.

No landmark or historic buildings will be adversely affected by the Project.

H. That our parks and open space and their access to sunlight and vistas be protected from development.

The project will have no negative impact on existing parks and open spaces.

- 11. The Project is consistent with and would promote the general and specific purposes of the Code provided under Section 101.1(b) in that, as designed, the Project would contribute to the character and stability of the neighborhood and would constitute a beneficial development.
- 12. The Commission hereby finds that approval of the Conditional Use authorization would promote the health, safety and welfare of the City.

DECISION

That based upon the Record, the submissions by the Applicant, the staff of the Department and other interested parties, the oral testimony presented to this Commission at the public hearings, and all other written materials submitted by all parties, the Commission hereby **APPROVES Conditional Use Application No. 2013.1656C** subject to the following conditions attached hereto as "EXHIBIT A" in general conformance with plans on file, dated October 18, 2011, and stamped "EXHIBIT B", which is incorporated herein by reference as though fully set forth.

APPEAL AND EFFECTIVE DATE OF MOTION: Any aggrieved person may appeal this Conditional Use Authorization to the Board of Supervisors within thirty (30) days after the date of this Motion No. XXXXX. The effective date of this Motion shall be the date of this Motion if not appealed (After the 30-day period has expired) OR the date of the decision of the Board of Supervisors if appealed to the Board of Supervisors. For further information, please contact the Board of Supervisors at (415) 554-5184, City Hall, Room 244, 1 Dr. Carlton B. Goodlett Place, San Francisco, CA 94102.

Protest of Fee or Exaction: You may protest any fee or exaction subject to Government Code Section 66000 that is imposed as a condition of approval by following the procedures set forth in Government Code Section 66020. The protest must satisfy the requirements of Government Code Section 66020(a) and must be filed within 90 days of the date of the first approval or conditional approval of the development referencing the challenged fee or exaction. For purposes of Government Code Section 66020, the date of imposition of the fee shall be the date of the earliest discretionary approval by the City of the subject development.

If the City has not previously given Notice of an earlier discretionary approval of the project, the Planning Commission's adoption of this Motion, Resolution, Discretionary Review Action or the Zoning Administrator's Variance Decision Letter constitutes the approval or conditional approval of the development and the City hereby gives **NOTICE** that the 90-day protest period under Government Code Section 66020 has begun. If the City has already given Notice that the 90-day approval period has begun for the subject development, then this document does not re-commence the 90-day approval period.

I hereby certify that the Planning Commission ADOPTED the foregoing Motion on June 12, 2014.

Jonas P. Ionin Commission S	ecretary
AYES:	
NAYS:	
ABSENT:	
ADOPTED:	June 12, 2014

EXHIBIT A

AUTHORIZATION

This authorization is for a conditional use to convert a single-family dwelling into a child-care facility for up to 50 children (d.b.a. Petit Explorer Day School) located at 722 South Van Ness Avenue, Block 3590, and Lot 003 pursuant to Planning Code Section(s) 209.3(f), 303, and 317 within the RTO-M (Residential, Transit-Oriented - Mission Neighborhood) Zoning District and a 50-X Height and Bulk District; in general conformance with plans, dated October 18, 2011, and stamped "EXHIBIT B" included in the docket for Case No. 2013.1656C and subject to conditions of approval reviewed and approved by the Commission on June 12, 2014 under Motion No XXXXXX. This authorization and the conditions contained herein run with the property and not with a particular Project Sponsor, business, or operator.

RECORDATION OF CONDITIONS OF APPROVAL

Prior to the issuance of the building permit or commencement of use for the Project the Zoning Administrator shall approve and order the recordation of a Notice in the Official Records of the Recorder of the City and County of San Francisco for the subject property. This Notice shall state that the project is subject to the conditions of approval contained herein and reviewed and approved by the Planning Commission on June 12, 2014 under Motion No XXXXXX.

PRINTING OF CONDITIONS OF APPROVAL ON PLANS

The conditions of approval under the 'Exhibit A' of this Planning Commission Motion No. XXXXXX shall be reproduced on the Index Sheet of construction plans submitted with the Site or Building permit application for the Project. The Index Sheet of the construction plans shall reference to the Conditional Use authorization and any subsequent amendments or modifications.

SEVERABILITY

The Project shall comply with all applicable City codes and requirements. If any clause, sentence, section or any part of these conditions of approval is for any reason held to be invalid, such invalidity shall not affect or impair other remaining clauses, sentences, or sections of these conditions. This decision conveys no right to construct, or to receive a building permit. "Project Sponsor" shall include any subsequent responsible party.

CHANGES AND MODIFICATIONS

Changes to the approved plans may be approved administratively by the Zoning Administrator. Significant changes and modifications of conditions shall require Planning Commission approval of a new Conditional Use authorization.

Conditions of Approval, Compliance, Monitoring, and Reporting

PERFORMANCE

1. Validity and Expiration. The authorization and right vested by virtue of this action is valid for three years from the effective date of the Motion. A building permit from the Department of Building Inspection to construct the project and/or commence the approved use must be issued as this Conditional Use authorization is only an approval of the proposed project and conveys no independent right to construct the project or to commence the approved use. The Planning Commission may, in a public hearing, consider the revocation of the approvals granted if a site or building permit has not been obtained within three (3) years of the date of the Motion approving the Project. Once a site or building permit has been issued, construction must commence within the timeframe required by the Department of Building Inspection and be continued diligently to completion. The Commission may also consider revoking the approvals if a permit for the Project has been issued but is allowed to expire and more than three (3) years have passed since the Motion was approved.

For information about compliance, contact Code Enforcement, Planning Department at 415-575-6863, www.sf-planning.org.

2. **Expiration and Renewal.** Should a Building or Site Permit be sought after the three (3) year period has lapsed, the project sponsor must seek a renewal of this Authorization by filing an application for an amendment to the original Authorization or a new application for Authorization. Should the project sponsor decline to so file, and decline to withdraw the permit application, the Commission shall conduct a public hearing in order to consider the revocation of the Authorization. Should the Commission not revoke the Authorization following the closure of the public hearing, the Commission shall determine the extension of time for the continued validity of the Authorization.

For information about compliance, contact Code Enforcement, Planning Department at 415-575-6863, www.sf-planning.org

3. **Diligent pursuit.** Once a site or Building Permit has been issued, construction must commence within the timeframe required by the Department of Building Inspection and be continued diligently to completion. Failure to do so shall be grounds for the Commission to consider revoking the approval if more than three (3) years have passed since this Authorization was approved.

For information about compliance, contact Code Enforcement, Planning Department at 415-575-6863, www.sf-planning.org

4. **Extension.** All time limits in the preceding three paragraphs may be extended at the discretion of the Zoning Administrator where implementation of the project is delayed by a public agency, an appeal or a legal challenge and only by the length of time for which such public agency, appeal or challenge has caused delay.

For information about compliance, contact Code Enforcement, Planning Department at 415-575-6863, www.sf-planning.org

DESIGN

5. Garbage, composting and recycling storage. Space for the collection and storage of garbage, composting, and recycling shall be provided within enclosed areas on the property and clearly labeled and illustrated on the architectural addenda. Space for the collection and storage of recyclable and compostable materials that meets the size, location, accessibility and other standards specified by the San Francisco Recycling Program shall be provided at the ground level of the buildings.

For information about compliance, contact the Case Planner, Planning Department at 415-558-6378, www.sf-planning.org.

PARKING AND TRAFFIC

6. Bicycle Parking. Pursuant to Planning Code Sections 155.1, 155.2, and 155.5, the Project shall provide no fewer than six bicycle parking spaces (three Class 1 spaces and three Class 2 spaces for the commercial portion of the Project).

For information about compliance, contact Code Enforcement, Planning Department at 415-575-6863, www.sf-planning.org

PROVISIONS

7. Transit Impact Development Fee. Pursuant to Planning Code Section 411, the Project Sponsor shall pay the Transit Impact Development Fee (TIDF) as required by and based on drawings submitted with the Building Permit Application. Prior to the issuance of a temporary certificate of occupancy, the Project Sponsor shall provide the Planning Director with certification that the fee has been paid.

For information about compliance, contact the Case Planner, Planning Department at 415-558-6378, www.sf-planning.org

MONITORING

8. Enforcement. Violation of any of the Planning Department conditions of approval contained in this Motion or of any other provisions of Planning Code applicable to this Project shall be subject to the enforcement procedures and administrative penalties set forth under Planning Code Section 176 or Section 176.1. The Planning Department may also refer the violation complaints to other city departments and agencies for appropriate enforcement action under their jurisdiction. For information about compliance, contact Code Enforcement, Planning Department at 415-575-6863, www.sf-planning.org

OPERATION

9. Community Liaison. Prior to issuance of a building permit to construct the project and implement the approved use, the Project Sponsor shall appoint a community liaison officer to deal with the issues of concern to owners and occupants of nearby properties. The Project Sponsor shall provide the Zoning Administrator with written notice of the name, business address, and telephone number of the community liaison. Should the contact information change, the Zoning Administrator shall be made aware of such change. The community liaison

shall report to the Zoning Administrator what issues, if any, are of concern to the community and what issues have not been resolved by the Project Sponsor.

For information about compliance, contact Code Enforcement, Planning Department at 415-575-6863, www.sf-planning.org

- 10. Garbage, Recycling, and Composting Receptacles. Garbage, recycling, and compost containers shall be kept within the premises and hidden from public view, and placed outside only when being serviced by the disposal company. Trash shall be contained and disposed of pursuant to garbage and recycling receptacles guidelines set forth by the Department of Public Works. For information about compliance, contact Bureau of Street Use and Mapping, Department of Public Works at 415-554-.5810, https://sfdpw.org
- 11. **Sidewalk Maintenance.** The Project Sponsor shall maintain the main entrance to the building and all sidewalks abutting the subject property in a clean and sanitary condition in compliance with the Department of Public Works Streets and Sidewalk Maintenance Standards. *For information about compliance, contact Bureau of Street Use and Mapping, Department of Public Works,* 415-695-2017, http://sfdpw.org/



SAN FRANCISCO PLANNING DEPARTMENT

CEQA Categorical Exemption Determination

PROPERTY INFORMATION/PROJECT DESCRIPTION

Project Address		Block/Lot(s)			
Case No.		Permit No.	Plans Dated		
Additio	m/	Demolition	New [Project Modification	
Alterati		(requires HRER if over 50 years old)	Construction	(GO TO STEP 7)	
		Planning Department approval.	Construction	(001001217)	
1 Toject desc	.iipuon ioi	Tailing Department approval.			
STEP 1: EX					
TO BE CO	MPLETED	BY PROJECT PLANNER			
Note: If ne	ither class	applies, an Environmental Evaluation App	olication is required.		
		Existing Facilities. Interior and exterior alt	•	der 10,000 sq. ft.; change	
		der 10,000 sq. ft. if principally permitted or		1	
	Class 3 – New Construction. Up to three (3) new single-family residences or six (6) dwelling unit		or six (6) dwelling units		
	in one bui	ilding; commercial/office structures; utility	extensions.		
	Class				
STEP 2: CE	QA IMPA	CTS			
	•	BY PROJECT PLANNER			
		below, an Environmental Evaluation App	lication is required.		
	Transpor	rtation: Does the project create six (6) or mo	ore net new parking sp	aces or residential units?	
	Does the project have the potential to adversely affect transit, pedestrian and/or bicycle safety				
	(hazards) or the adequacy of nearby transit, pedestrian and/or bicycle facilities?				
		ity: Would the project add new sensitive re	-		
	facilities, hospitals, residential dwellings, and senior-care facilities) within an air pollution hot				
	spot? (refer to EP _ArcMap > CEQA Catex Determination Layers > Air Pollution Hot Spots)				
		us Materials: If the project site is located or			
	hazardous materials (based on a previous use such as gas station, auto repair, dry cleaners, or				
	heavy manufacturing, or a site with underground storage tanks): Would the project involve 50				
	cubic yards or more of soil disturbance - or a change of use from industrial to residential? If yes,				
	this box must be checked and the project applicant must submit an Environmental Application				
	with a Phase I Environmental Site Assessment. <i>Exceptions: do not check box if the applicant presents</i>				
	documentation of enrollment in the San Francisco Department of Public Health (DPH) Maher program, a				
	DPH waiver from the Maher program, or other documentation from Environmental Planning staff that				
	hazardous material effects would be less than significant (refer to EP_ArcMap > Maher layer).				

	Soil Disturbance/Modification: Would the project result in soil disturbance/modification greater than two (2) feet below grade in an archeological sensitive area or eight (8) feet in a non-archeological sensitive area? (refer to EP_ArcMap > CEQA Catex Determination Layers > Archeological Sensitive Area)		
	Noise: Does the project include new noise-sensitive receptors (schools, day care facilities, hospitals, residential dwellings, and senior-care facilities) fronting roadways located in the noise mitigation area? (refer to EP_ArcMap > CEQA Catex Determination Layers > Noise Mitigation Area)		
	Subdivision/Lot Line Adjustment: Does the project site involve a subdivision or lot line adjustment on a lot with a slope average of 20% or more? (refer to EP_ArcMap > CEQA Catex Determination Layers > Topography)		
	Slope = or > 20%: : Does the project involve excavation of 50 cubic yards of soil or more, square footage expansion greater than 1,000 sq. ft., shoring, underpinning, retaining wall work, or grading on a lot with a slope average of 20% or more? Exceptions: do not check box for work performed on a previously developed portion of site, stairs, patio, deck, or fence work. (refer to EP_ArcMap > CEQA Catex Determination Layers > Topography) If box is checked, a geotechnical report is required and a Certificate or higher level CEQA document required		
	Seismic: Landslide Zone: Does the project involve excavation of 50 cubic yards of soil or more, square footage expansion greater than 1,000 sq. ft., shoring, underpinning, retaining wall work, grading –including excavation and fill on a landslide zone – as identified in the San Francisco General Plan? Exceptions: do not check box for work performed on a previously developed portion of the site, stairs, patio, deck, or fence work. (refer to EP_ArcMap > CEQA Catex Determination Layers > Seismic Hazard Zones) If box is checked, a geotechnical report is required and a Certificate or higher level CEQA document required		
	Seismic: Liquefaction Zone: Does the project involve excavation of 50 cubic yards of soil or more, square footage expansion greater than 1000 sq ft, shoring, underpinning, retaining wall work, or grading on a lot in a liquefaction zone? <i>Exceptions: do not check box for work performed on a previously developed portion of the site, stairs, patio, deck, or fence work.</i> (refer to EP_ArcMap > CEQA Catex Determination Layers > Seismic Hazard Zones) If box is checked, a geotechnical report will likely be required		
	Serpentine Rock: Does the project involve any excavation on a property containing serpentine rock? <i>Exceptions: do not check box for stairs, patio, deck, retaining walls, or fence work. (refer to EP_ArcMap > CEQA Catex Determination Layers > Serpentine)</i>		
	are checked above, GO TO STEP 3. If one or more boxes are checked above, an <i>Environmental</i> Application is required.		
Project can proceed with categorical exemption review. The project does not trigger any of the CEQA impacts listed above.			
Comments and Planner Signature (optional):			
	OPERTY STATUS – HISTORIC RESOURCE MPLETED BY PROJECT PLANNER		
PROPERTY IS ONE OF THE FOLLOWING: (refer to Parcel Information Map)			
Category A: Known Historical Resource. GO TO STEP 5.			
	Category B: Potential Historical Resource (over 50 years of age). GO TO STEP 4.		
Ca	Itegory C: Not a Historical Resource or Not Age Eligible (under 50 years of age). GO TO STEP 6.		

STEP 4: PROPOSED WORK CHECKLIST

TO BE COMPLETED BY PROJECT PLANNER

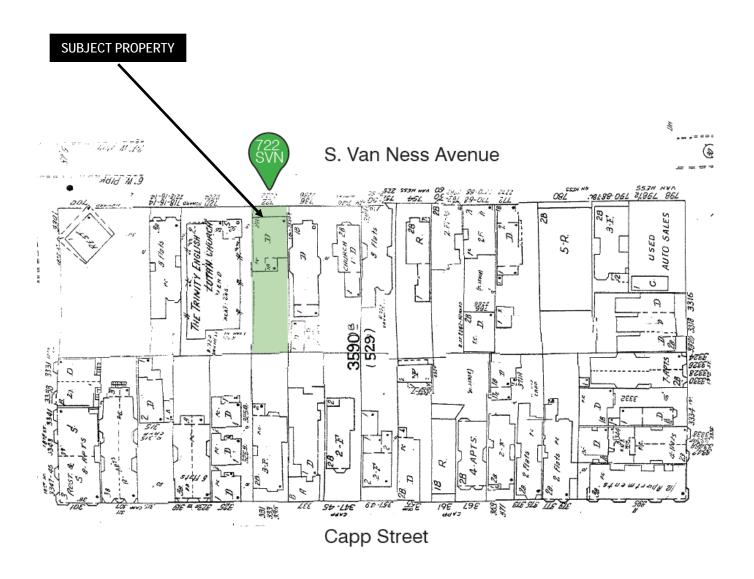
Che	ck all that apply to the project.			
	1. Change of use and new construction. Tenant improvements not included.			
	3. Regular maintenance or repair to correct or repair deterioration, decay, or damage to building.			
	4. Window replacement that meets the Department's <i>Window Replacement Standards</i> . Does not include storefront window alterations.			
	5. Garage work. A new opening that meets the <i>Guidelines for Adding Garages and Curb Cuts</i> , and/or replacement of a garage door in an existing opening that meets the Residential Design Guidelines.			
	6. Deck, terrace construction, or fences not visible from any immediately adjacent public right-of-way.			
	7. Mechanical equipment installation that is not visible from any immediately adjacent public right-ofway.			
	8. Dormer installation that meets the requirements for exemption from public notification under <i>Zoning Administrator Bulletin No. 3: Dormer Windows</i> .			
	9. Addition(s) that are not visible from any immediately adjacent public right-of-way for 150 feet in each direction; does not extend vertically beyond the floor level of the top story of the structure or is only a single story in height; does not have a footprint that is more than 50% larger than that of the original building; and does not cause the removal of architectural significant roofing features.			
Note	e: Project Planner must check box below before proceeding.			
	Project is not listed. GO TO STEP 5.			
	Project does not conform to the scopes of work. GO TO STEP 5.			
	Project involves four or more work descriptions. GO TO STEP 5.			
	Project involves less than four work descriptions. GO TO STEP 6.			
STEP 5: CEQA IMPACTS – ADVANCED HISTORICAL REVIEW TO BE COMPLETED BY PRESERVATION PLANNER				
Che	ck all that apply to the project.			
	1. Project involves a known historical resource (CEQA Category A) as determined by Step 3 and conforms entirely to proposed work checklist in Step 4.			
2. Interior alterations to publicly accessible spaces.				
3. Window replacement of original/historic windows that are not "in-kind" but are consistent with existing historic character.				
	4. Façade/storefront alterations that do not remove, alter, or obscure character-defining features.			
	5. Raising the building in a manner that does not remove, alter, or obscure character-defining features.			
	6. Restoration based upon documented evidence of a building's historic condition, such as historic photographs, plans, physical evidence, or similar buildings.			
	7. Addition(s) , including mechanical equipment that are minimally visible from a public right-of-way and meet the <i>Secretary of the Interior's Standards for Rehabilitation</i> .			

	8. Other work consistent with the Sec (specify or add comments):	cretary of the Interior Standards for the Treatment of Historic Properties	
	9. Reclassification of property status to Category C. (Requires approval by Senior Preservation Planner/Preservation Coordinator)		
	a. Per HRER dated:	(attach HRER)	
	b. Other (<i>specify</i>):		
Note	e: If ANY box in STEP 5 above is checked	d, a Preservation Planner MUST check one box below.	
	Further environmental review required. Based on the information provided, the project requires an <i>Environmental Evaluation Application</i> to be submitted. GO TO STEP 6.		
	Project can proceed with categorical exemption review. The project has been reviewed by the Preservation Planner and can proceed with categorical exemption review. GO TO STEP 6.		
Com	ments (optional):		
Prese	rvation Planner Signature:		
	6: CATEGORICAL EXEMPTION DETER E COMPLETED BY PROJECT PLANNE		
	Further environmental review required all that apply):	. Proposed project does not meet scopes of work in either (check	
	Step 2 – CEQA Impacts		
	Step 5 – Advanced Historical R		
	STOP! Must file an Environmental Eval	uation Application.	
	No further environmental review is req	uired. The project is categorically exempt under CEQA.	
	Planner Name:	Signature or Stamp:	
	Project Approval Action:		
	*If Discretionary Review before the Planning Commission is requested, the Discretionary Review hearing is the Approval Action for the project.		
	and Chapter 31 of the Administrative Code.	ament constitutes a categorical exemption pursuant to CEQA Guidelines ancisco Administrative Code, an appeal of an exemption determination treceiving the first approval action.	

Parcel Map



Sanborn Map*



*The Sanborn Maps in San Francisco have not been updated since 1998, and this map may not accurately reflect existing conditions.



Aerial Photo



Zoning Map



Height & Bulk Map



- 1. Reduced Plans. 11x17 project plans Z-folded to fit into 8 ½ x 11 case report: Drawings attached (18)
- 2. **Photos**. Site photos on 8 ½ x 11 paper (you can place multiple photos on each page) showing all relevant perspectives of project: **See photo sheets attached**
- 3. **Community Support.** If you have any signed petitions and/or letters of support for the project please include these. We are working closely with the Korean Presbyterian Church, a long established institution in this neighborhood, who are our direct neighbors. at this school and plan to support their large congregation in the neighborhood.
- 4. **Program.** Brief memo of activities planned for the child-care facility operation (operation)

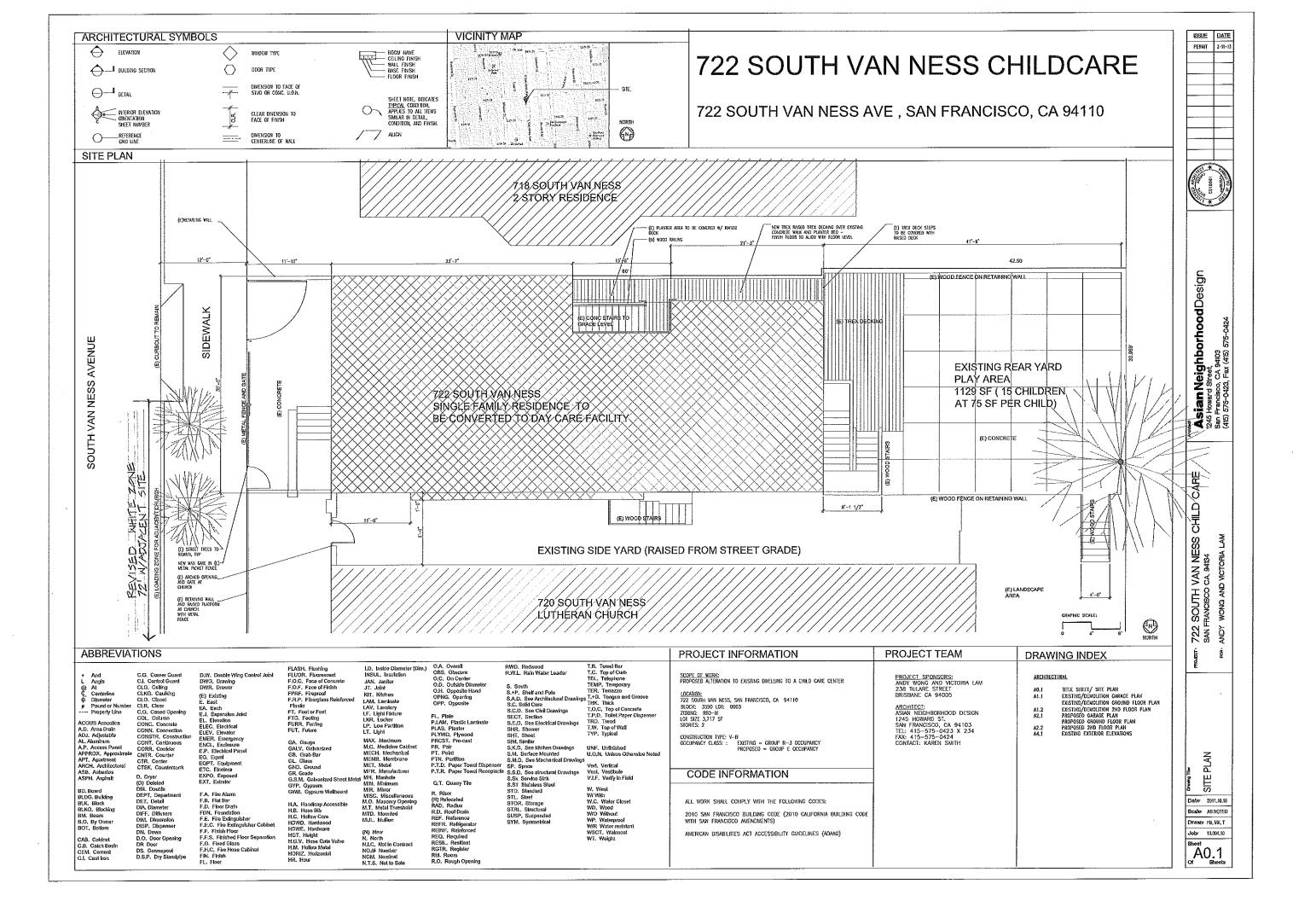
Our philosophy is that relationships are the key to learning and that each child thrives from individualized attention and care. We believe it's the authentic relationships that will open up preschoolers to a world of exploration. We believe that children are capable of amazing things, especially within the right supportive environment. Here are PEDS, we incorporate an emergent based curriculum influenced from philosophies such as the Reggio Emilia approach, HighScope, and Project Approach to allow children to explore and discover ideas initiated by their own interests and pace while being fully supported by our trained staff. Each and every day, children will have the power, choice, and autonomy to decide what interests them to learn and explore. At Petit Explorer Day School, we believe the fundamental driving force is the belief that children of all ages learn through questioning, exploration, and discovery. Students and families at PEDS can expect:

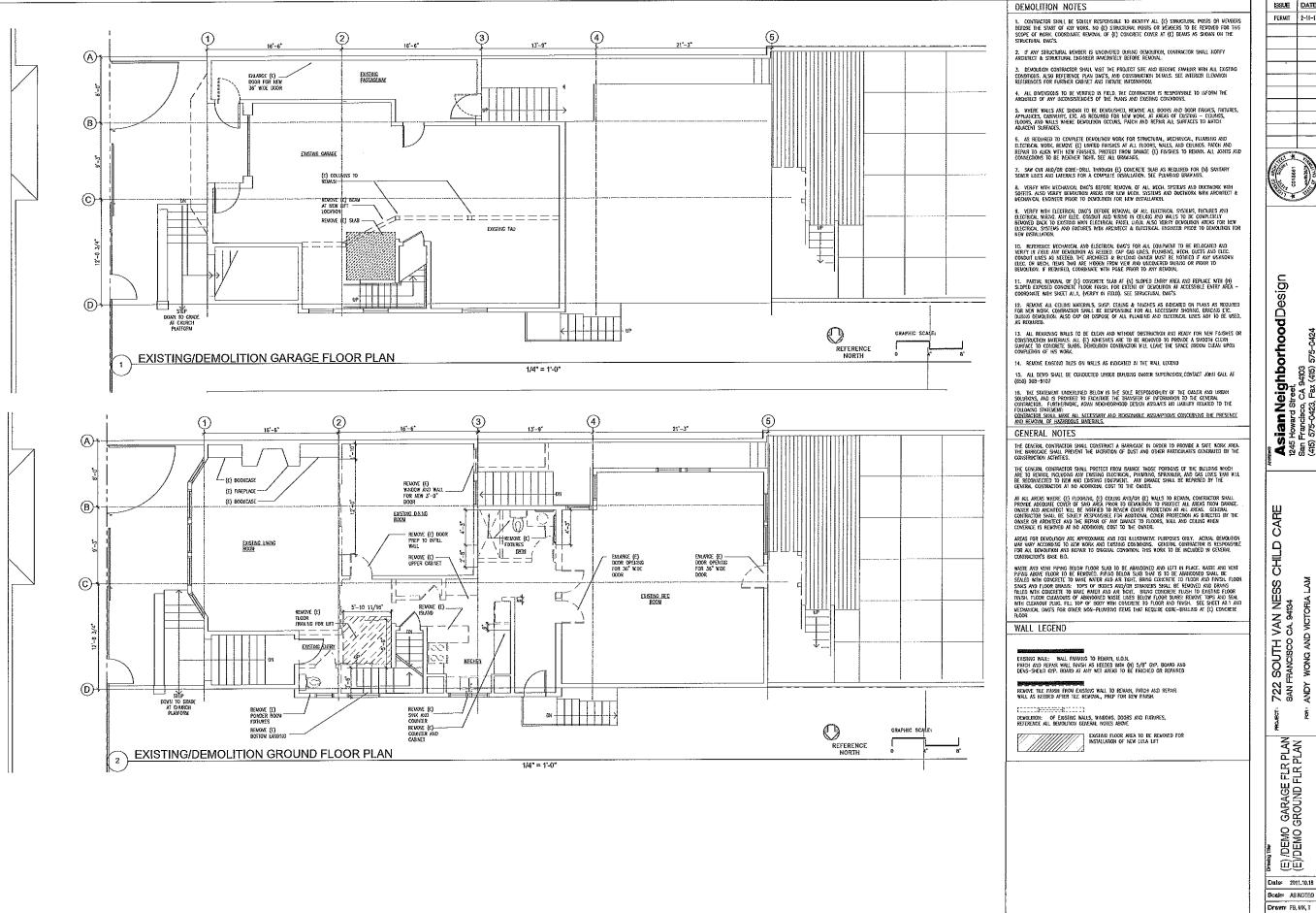
- Authentic and Joyous relationships. Relationships are key to learning so that each child thrives from individualized interactions and care;
- A Child-centered program based on ideas from those of Reggio Emilia "From the beginning of his/her education, the child should experience the joy of discovery;
- Regular and thoughtful communication between teachers, administration and families;
- Documentation of students work and progress;
- Experienced teachers dedicated to their students, crafts, and community;
- Diversity that reflects the beautiful Bay Area.
- 5. **Pick-Up/Drop-Off Plan**. Brief memo explaining how children will be dropped-off and picked up including times, location, and staff involvement.

It is our goal that a majority of the families who will utilize our services will be from the neighborhood and we are estimating about 35-40% of the families can and will walk their children to school. Unfortunately, walking is not always possible for working parents. To accommodate this, we will have 72ft of white zone in front of the church for drop-offs and pick-ups. This will accommodate 3 cars at one time. To help expedite the process, we can also assign contract hours for parents. What this does is assign each set of parents with a designated time to drop-off and pick-up their children. For example, we would assign 3 families to drop-off between 730-745am and the 2nd set of 3 families from 745-8am and so on. This would allow us to utilize the white zone effectively and efficiently. If we were to do this from 730am-10am, our white zone will effectively serve 30 children/vehicles per morning and afternoon which would be 60% of our licensed capacity.

It also appears that pursuant to Section 151 of the Planning Code, a proposed preschool of our size requires two off-street parking spaces which we have within our garage. That would mean our additional driveway space could also be utilized for drop-offs equating to 4 total available drop-off spaces at one time. It equates to a total of 40 available drop-off slots for drop-offs & pick-ups each day(80% of our licensed capacity).

Lastly, if needed, we can have a staff member assigned to assist with curb drop-offs to further expedite the drop-off/pick-up process.





SSUE DATE PERMIT 2-11-13

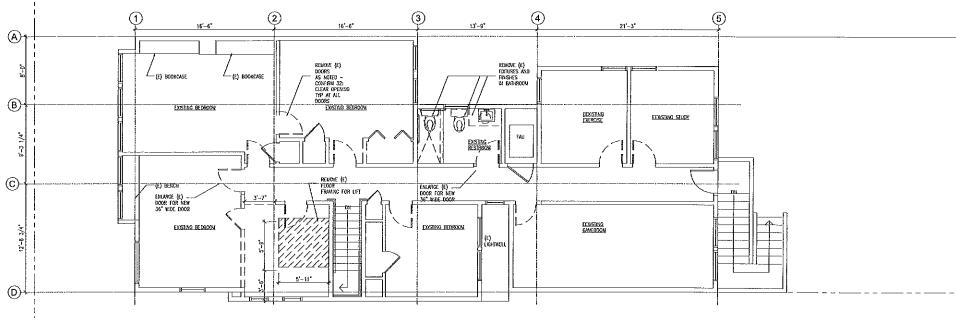
SOUTH VAN NESS RANCISCO CA. 94134 AND) WONG / 722 SAN F ANDY

GARAGE FLR PLAN GROUND FLR PLAN /DEMO $\widehat{\mathbb{H}}$

Date: 2011.10.18 Scale: AS NOTED

Drawn: FB, MK, T Job: 13.004.10

~A1.1



DEMOLITION NOTES

- CONTRACTOR SHALL BE SOLELY RESPONSIBLE TO LICENTRY ALL (E) STRUCTURAL POSTS OR MEMBERS
 BEFORE THE STATE OF ANY MORK. NO (E) STRUCTURAL POSTS OR MEMBERS TO BE REMOVED FOR THIS
 SOME OF WASK, COORDINATE REMOVAL OF (E) CONCRETE COVER AT (E) BEAUS AS SHOWN ON THE
 STRUCTURAL DAG'S.
- 2. IF ANY STRUCTURAL NEVBER IS UNCOVERED BURNING DEVOLUTION, CONTRACTOR SHALL NOBEY ARCHITECT & STRUCTURAL ENGINEER INVEDIATELY BEFORE REMOVAL.
- 3. DENOLITION CONTRACTOR SHALL WIST THE PROJECT SHE AND BECOVE FAVEUR WITH ALL EXSTING CONSINONS, ALSO REPERBACE FLAN DAYS, AND CONSTRUCTION DEFAILS, SEE INTERIOR ELEVATION REPERBACES FOR TWINTIER CONSTRUCTION FOR THE MOTORIADOR.
- 4. ALL DUENSIONS TO BE VERFIED IN FIELD. THE CONTRACTOR IS RESPONSIBLE TO INFORM THE ARCHITECT OF ANY INCONSISTENCES OF THE PLANS AND EXISTING CONDITIONS.
- 5. WHERE WALLS ARE SHOWN TO BE DIMOLSHED, REMOVE ALL DOORS AND DOOR FRAMES, FICTURES, APPLIANCES, CORNITRY, FICE AS REQUIRED FOR NEW WORK AT AREAS OF EXISTED CELLYGS, FLOORS, AND WALLS WHERE DEVOLITION OCCURS, PAICH AND REPAIR ALL SURFACES TO MARCH ADJACENT SURFACES.
- 6. AS REQUERED TO COMPLETE DENOLITIEN WORK FOR STRUCTURAL, MECHANCOL, PLUMBING AND ELECTRICAL WORK, REDUTE (§) LIMITED PROSELS AT ALL ROOSE, WALLS, AND CEARNES, PAICH AND REPAR TO ALKEN WITH KENT RESISTES, PROTECT FROM DRANGE (§) PRISSHES TO REMAIN, ALL JOHNS AND CONNECTRONS TO BE WARHER ROYL. SEE ALL DRAWNOS.
- 7. SAW CUT AND/OR CORE-DRAL THROUGH (E) CONCRETE SLAB AS REQUARED FOR (N) SANITARY SEMER LIMES AND LATERALS FOR A COUPLETE INSTALLATION. SEE PLUVBING DRAWNOS.
- 8. VERTY WITH MECHANICAL DWG'S BEFORE REMOVAL OF ALL MECH. SYSTEMS AND DILCTMORE WITH SOFTIES, ALSO MERFY DEMOLITION, AREAS FOR NEW MECH. SYSTEMS AND DUCTMORE WITH ARCHITECT & MECHANICAL DWG MERCHER PROPERTY DEMOLITION OF NEW MISTILLATION.
- 9. VEREY MITH ELECTRICAL DAW'S BEFORE REMOVAL OF ALL ELECTRICAL SYSTEMS, FIXTURES AND ELECTRICAL WARMS. ANY ELEC. CONDUST AND WERNE HI CELLING AND DWALES TO BE COPPLETED. REMOVED BLOCK TO KENTING WAR ELECTRICAL PARAL DOWN, ALSO VEREY DEMOURTANT AREAS FOR REV ELECTRICAL SYSTEMS AND FIXTURES WITH ARCHITECT & ELECTRICAL DEMOKET PRIOR TO DEPOSITION FOR TOWN RESTALLATION.
- 10. RETERENCE MECHANICAL AND ELECIRCAL DAG'S FOR ALL EQUIPMENT TO BE RELOCATED AND VERRY IN FELD ANY DEMOLRREN AS REEDED. CAP ONS LINES, PLUMPING, MICH. DACIS AND ELEC. COCCUMUL HILLS AS REEDED, THE ACOUNTED, CHANDO GAMER MUST BE MORRED FOR ANY INCOMINE ELEC, OR MICH. RIUS THAT ASE ROOLE FROM MECHAND MICROCREED DIRROS OR FROM TO DEMOLRANCE AND MICROCREED DIRROS OR FROM TO DEMOLRANCE.
- 11. PARINA REAGNAL OF (E) CONCRETE SLAB AT (N) SLOPED BHIRY AREA AND REPLACE WITH (N) SLOPED EXPOSED CONCRETE FLOOR FANSAL FOR EXTENT OF DEVOLUTION AT ACCESSIBLE EMBY AREA COORDINATE WITH SHEET ALL1, (VERFY BI RELD), SEE STRUCTURAL DAG'S.
- 12. RENOVE ALL COUNS MAIGRALS, SUSP. CELLING & FRISHES AS INDICATED ON PLANS AS REQUIRED FOR NEW NORK. CONTRACTOR SHALL BE, RESPONSIBLE FOR ALL RECESSARY SHORMS, BRACAGE ETC. DURKNO DEVOLUTION, ALSO CAP OR OSPOSE OF ALL PLUVRING AND ELECTRICAL LIKES NOT TO BE USED, AS REQUIRED.
- 13. ALL REMANING WALLS TO BE CLEAN AND WITHOUT OBSTRUCTION AND READY FOR NEW FINISHES OR CONSTRUCTION NATIONALS, ALL (E), ADMISSIAS ARE TO BE REMOVED TO PROVIDE A SMOOTH CLEAN SUBFACE TO CONCRETE SLAPS, DEVOLTION CONTRACTOR WALL LEAVE THE SPACE BROOM CLEAN UPON COMPLETION OF 165 YORK.
- 14. REMOVE EXISTING THES ON WALLS AS INDICATED IN THE WALL LEGEND
- 15. ALL DEWG SHALL BE COMDUCTED LARDER BUILDING DAINER SUPERVISION, CONTACT JOHN GALL AT $\{650\}\ 203-9107$
- 16. THE STATEVENT UNDERLINED BELOW IS THE SOLE RESPONSISHINY OF THE DANER AND UNDAY SOLUTIONS, AND IS PROMOTED TO FACULATE THE TRANSFER OF INTORNATION TO THE GENERAL CONTRICTION. PRINTERWARE, ANAL INCOMESSION OF DESIGN ASSUVES NO LINELITY RELATED TO THE FOLIANCE STATEVENT.

 FOLIANCE STATEVENT.

 CONTRICTION SHALL NAME ALL NECESSARY AND REASONARY ASSUUPPROVIS CONCERNING THE PRESENCE AND REASONAL OF HAZARDOUGH MATERIALS.

GENERAL NOTES

- THE GENERAL CONTRACTOR SIMIL CONSTRUCT A BARRICADE IN ORDER 10 PROVIDE A SAFE WORK AREA. THE BARRICADE SIMIL FREYENT THE MAGNATION OF BUST AND OTHER PARTICULATES GENERATED BY THE CONSTRUCTION ACTIONS.
- THE GENERAL CONTINUIOR SHALL PROTECT FROM DAWAGE THOSE PORTIONS OF THE BULDING WHICH AGE TO REMAIN, INCLUDING ANY EXCETNICAL PHUMBARS, SPRINGER, AND GAS TIMES THAT WILL BE RECONSECTED TO NEW AND EXISTING EQUIPMENT. ANY DIMAGE SHALL BE REPARED BY THE GENERAL CONTINUION AT MOT REMEMBER, COST TO THE DRANKE.
- AT ALL AREAS WHERE (E) FLORENSE, (E) CERUNG AND/OR (E) WALLS TO REMAIN, CONTRACTOR SHALL PREMIER AMERICANE CORRE OF SHOL AREA PROR TO DELICATION TO PROTECT ALL AREAS FROM DIMARE. DAMER AND AREAS CONTRACTOR SHALL BE SHOLLY RESPONSIBLE FOR MEDITIONAL CONTRACTOR SHALL BE SHALLY RESPONSIBLE FOR MEDITIONAL CORRESPONDED AT A DAMER OF MEDITIONAL AND CERUNG WHEN CONTRACTOR THE OWNER OF RECORDET AND THE REPORT OF MIT DAMER OF MEDITIONS, WALL AND CERUNG WHEN COST TO THE OWNER.
- AREAS FOR DEMOLFION ARE APPROXIMATE AND FOR ELUSTRATINE PURPOSES ONLY. ACTUAL DEMOLFION MAY WARY ACCORDING TO NEW WORK AND EXISTING COMMINIONS. GENERAL CONTRACTOR IS RESPONSIBLE FOR ALL EXPORTED AND REMAYS TO DRIGHT CONCIDENT. HIS ORDER TO GENERAL COLUMNET AND REMAYS TO DRIGHT.
- WASTE AND VEHT PEAKS BELOW FLOOR SAMB TO BE MEANDONED AND LEFT IN PLACE. WASTE AND VEHT PEAKS ABOVE FLOOR TO BE REMONED, PEAKS BELOW SAME THAT IS TO BE ADAYBOAND SAML BE SEALD WITH CONCRETE TO MAKE WATER AND ARE THOUGH, BRING COLORER TO THOSE ADD PRISSE, FLOOR SYNCE AND FLOOR DRAWS. TOPS OF BOODES AND/OR STRANKES SHALL BE REMOVED AND DRAWS FILLED WITH CORNECTE TO MAKE WATER AND ARE THOUGH, BRANG CONCRETE FLOWS HO ESTIMATE FLOOR FLOOR SHAPE WASTE FLOOR STANDARD FLOOR SLABS; REMOVE TOPS AND SEAL WHILL CLEAKOUT FULLOW, BLUE OF BOOD WHIT COLORIGE TO THOSE AND FRINKS. SE SHEET AZI AND VECTUACED ROOFS FOR OTHER MON-PLUVENSE THUS THAN REQUIRE CORE—DRALING AT (E) CONCRETE

WALL LEGEND

EXISTING WALL: WALL FRANKS TO REVARN, U.O.N.
PATCH AND REPAR WALL FAIGH AS REEDED WITH (N) 5/8" GIP. BOARD AND
DEBS-SHELD GIP. BOARD AT ANY WET AREAS TO BE PATCHED OR REPAIRED

REMOVE THE FRISH FROM EXISTING WALL TO REMAIN, PATCH AND REPAIR WALL AS NEEDED AFTER THE REMOVAL, PREP FOR NEW FINISH.

DEWOLITION: OF EXISTING WALLS, WINDOWS, DOORS AND FIXTURES, REFERENCE ALL DEWOLITION GENERAL NOTES ABOVE



ISSUE DATE PERMIT 2-11-13



Asian Neighborhood D 1245 Howard Street, San Francisco, CA 94(03 (415) 575-0423, Fax (415) 575-0424

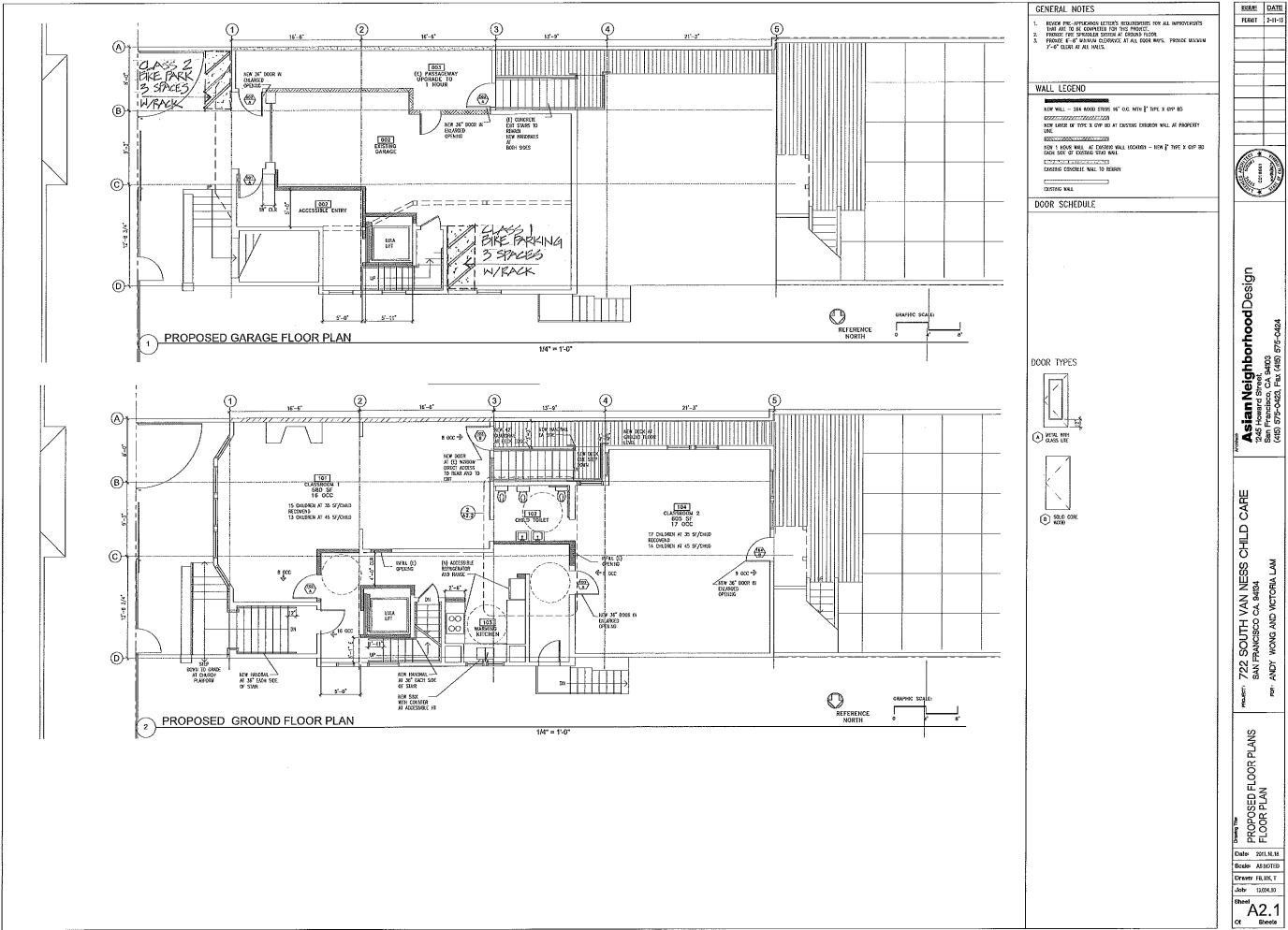
CARE 吕 NESS

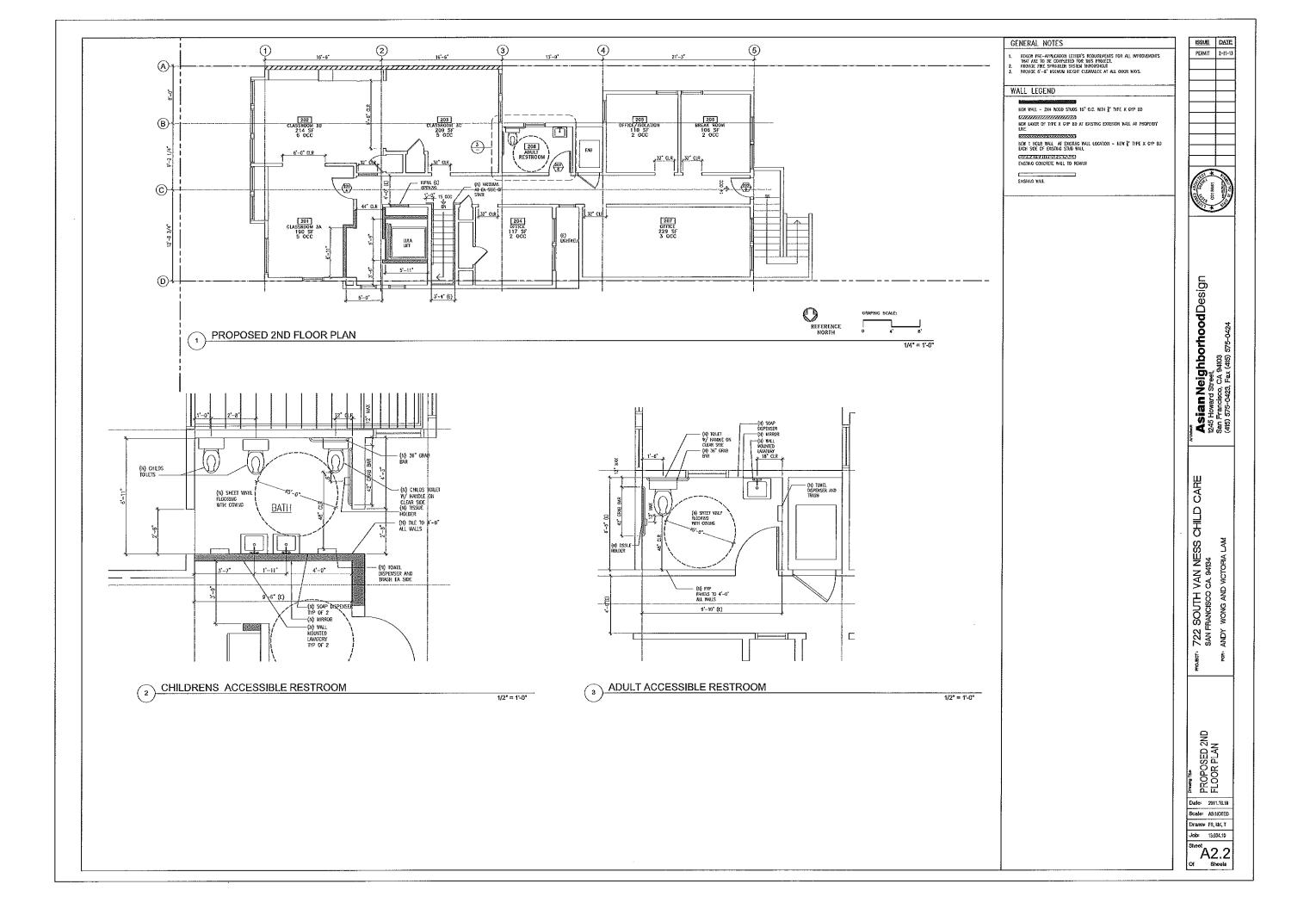
VAN SOUTH 722 SAN F ANDY

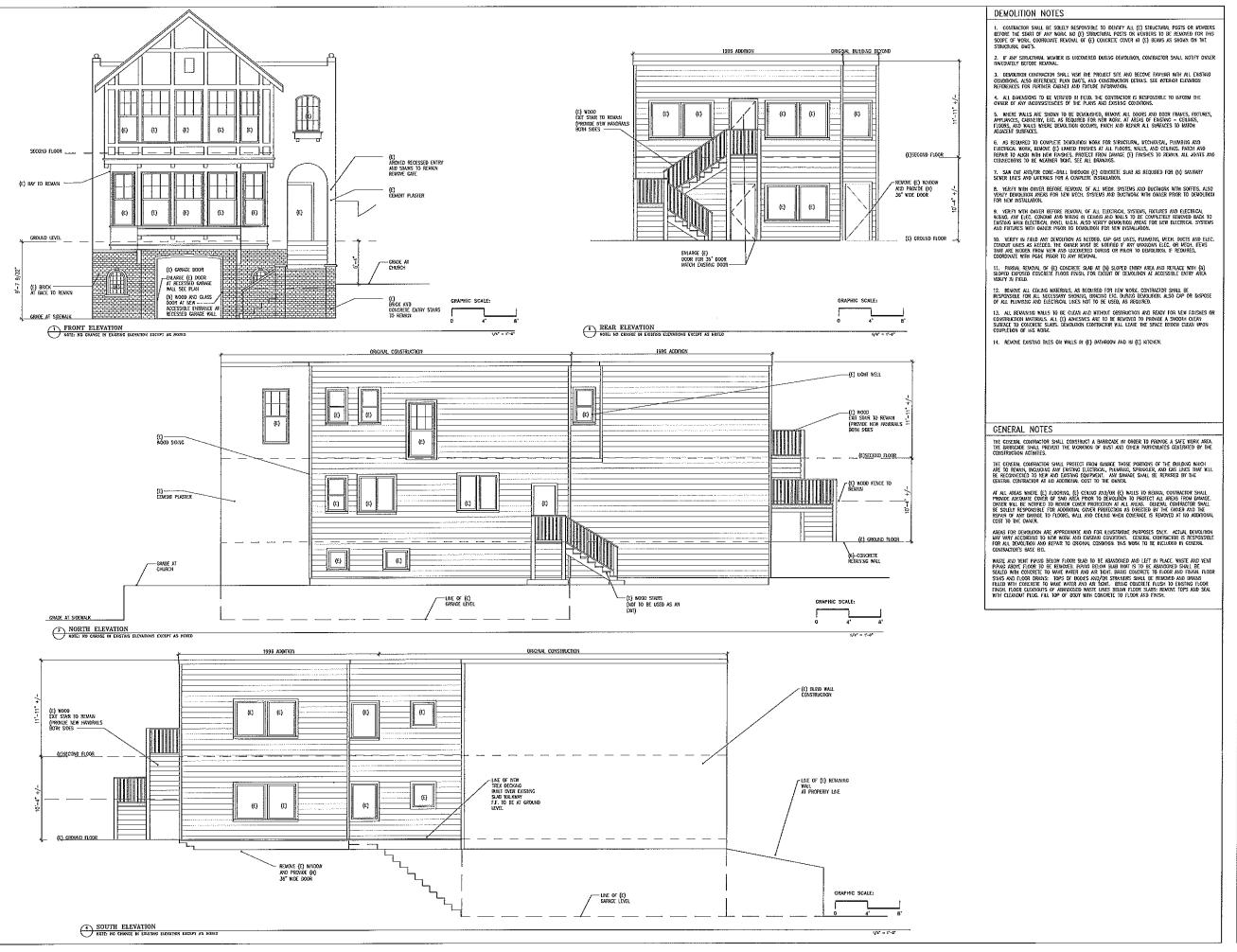
PLAN FLR PLAN SND FLR F /DEMO

Date: 2011,10,18 Scale: AS NOTED Drawn: FB,MK,T

Job: 13.004.10 [™]A1.2 Sheets







PERMIT 2-11-13

SSUE DATE



ASIAN Neighborhood Design 12A Standard Street, San Francisco, CA 94103 (415) 575-0423, Fax (415) 575-0424

CARE CHIC

722 SOUTH VAN NESS SAN FRANCISCO CA, 94134 WONG AND VICTORIA ANDY

ELEVATIONS EXISTING EXTERIOR I

Date: 2011,10,18 Scale: AS NOTED

Drawn FB, MK, T Jobs 13,004,10

~~```A4.1

722 South Van Ness Avenue, San Francisco, CA Proposed Childcare Center







PROJECT SITE



SOUTH SIDE OF SITE



NORTH SIDE OF SITE



CORNER AT NORTH SIDE



OPPOSITE STREET VIEW