Memo to the Planning Commission

HEARING DATE: SEPTEMBER 11, 2014 Continued from the August 7, 2014 Hearing San Francisco, CA 94103-2479

1650 Mission St. Suite 400

Reception:

415.558.6378

Fax:

415.558.6409

Planning Information: 415.558.6377

Date: September 4, 2014
Case No.: **2013.0771DV**

Project Address: 1055 ASHBURY STREET

Permit Application: 2013.07.31.3282

Zoning: RH-2 (Residential House, Two-Family) District

40-X Height and Bulk District

Block/Lot: 1269/167

Project Sponsor: Eric Dumican, Architect

880 Harrison Street, #302 San Francisco, CA 94107

Staff Contact: Glenn Cabreros – (415) 558-6169

glenn.cabreros@sfgov.org

Recommendation: Do not take DR and approve the project as proposed.

BACKGROUND

On August 7, 2014, the Planning Commission and the Zoning Administrator held a joint hearing on the proposed project for new construction of a three-story, single-family residence on a vacant lot. At the August 7, 2014 hearing, the Commission took public testimony, but continued the hearing to September 11, 2014 as additional information on the project plans was requested. Specifically, the Commission requested additional dimensions regarding the size and setbacks for the project in relationship to the rear yards and setbacks of the adjacent structures. The plans have been revised to incorporate the requested information.

RESIDENTIAL DESIGN TEAM (RDT) REVIEW

The RDT did not find the project or the DR concerns to rise to the level of exceptional or extraordinary circumstances as they relate to the project. While it is recognized that the project proposes a tall rear façade, the proposal is not extraordinary due to the established pattern of tall rear facades on the subject block.

BASIS FOR RECOMMENDATION

The project does not create exceptional or extraordinary circumstances.

- The scale and massing are appropriate and in keeping with the existing neighborhood character and patterns.
- The project proposes appropriate infill of a vacant lot.
- The project would add one dwelling unit to the City's housing stock.

Memo to Planning Commission Hearing Date: September 11, 2014 CASE NO. 2013.0771DV 10505 Ashbury Street

RECOMMENDATION: Do not take DR and approve the project as proposed.

Attachments:

Updated 11x17 Reduced Plans, dated 9/2/14

PLANNING COMMISSION HEARING SET

01 JULY 2014





CODES

*2010 CALIFORNIA BUILDING CODE (BASED ON THE 2009 INTERNATIONAL BUILDING CODE)

*2010 CALIFORNIA MECHANICAL CODE (BASED ON THE 2009 INTERNATIONAL MECHANICAL CODE) *2010 CALIFORNIA PLUMBING CODE (BASED ON THE 2009 INTERNATIONAL PLUMBING CODE)

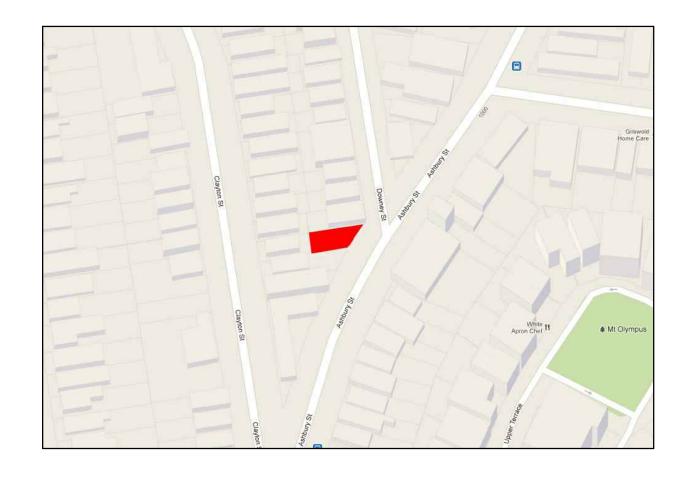
*2010 CALIFORNIA RESIDENTIAL CODE (BASED ON THE 2009 INTERNATIONAL RESIDENTIAL CODE)

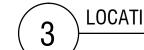
*2010 CALIFORNIA FIRE CODE (BASED ON THE 2009 INTERNATIONAL FIRE CODE)

*2010 CALIFORNIA ELECTRIC CODE (BASED ON THE 2008 NATIONAL ELECTRIC CODE)

*2010 CALIFORNIA ENERGY CODE *2010 CALIFORNIA GREEN BUILDING STANDARDS CODE - (CALGREEN)

*AND AS AMENDED BY THE CITY OF SAN FRANCISCO AND THE 2008 EDITION OF TITLE-24 ENERGY STANDARDS





PROJECT DATA:

PROJECT ADDRESS: 1055 ASHBURY STREET, SAN FRANCISCO, CA 94117 LOT: LOT AREA: 1351 SF ZONING: RH-2 (RESIDENTIAL - HOUSE, TWO FAMILY)

HEIGHT LIMIT:

TYPE "V-A" (1 HOUR FIRE RATED CONSTRUCTION) - OCCUPANCY: R-3/ U - NUMBER OF DWELLING UNITS: 1

- NUMBER OF FLOORS: 4 (o/ BASEMENT, PLUS ROOF-TOP DECK) - FULLY SPRINKLERED:

AREA CALCULATIONS:

PROPOSED		
BASEMENT: - HABITABLE AREA:	(+/-)	737 GSF.
FLOOR 1:	(/)	700 CCF
- HABITABLE AREA: - MECHANICAL SPACE:	(+/-) (+/-)	
FLOOR 2:	(1)	101 CCF
- HABITABLE AREA: - GARAGE / MECHANICAL:	(+/-) (+/-)	121 GSF. 583 GSF.
FLOOR 3:		#00 GGF
- HABITABLE AREA: - BALCONY	(+/-) (+/-)	763 GSF. 28.5 GSF.
FLOOR 4: - HABITABLE AREA	(+/-)	763 GSF.
ROOF:	, ,	
- ROOF DECK	(+/-)	329 GSF.
momay a		
TOTALS: - HABITABLE AREA:	(+/-)	3,122 GSF.
- GARAGE / MECHANICAL SPACE:	(+/-)	601 GSF.
- ROOF DECK:	(+/-)	358 GSF.

DURKIN RESIDENCE

1055 ASHBURY STREET, SAN FRANCISCO, CA 94117

PROJECT DESCRIPTION:

THE SCOPE OF WORK GENERALLY INCLUDES CONSTRUCTION OF NEW 4 STORY OVER

DRAWING LIST:

ARCHITECTU	RAL SERIES:
-COVERSHEE	Т
C.1	SITE & TOPOGRAPHIC SURVEY
A0.1	SITE AERIAL VIEW/ CONTEXT ANALYSIS
A0.2	CONTEXT PHOTOGRAPHS
A0.3	CONTEXT PHOTOGRAPHS
A0.4	EXISTING STREETSCAPE (EAST)
A0.5-A	VIEW OF EXISTING SITE
A0.5-B	VIEW OF 1991 APPROVED VARIANCE
A0.5-C	VIEW OF PROPOSED DESIGN
A0.6	FRONT ELEVATION ANALYSIS
A0.7	EXITING DIAGRAM & CALCULATIONS
8.0A	EXISTING & PROPOSED SITE PLANS
A1.1	PROPOSED PLANS - BASEMENT & FLOOR 1
A1.2	PROPOSED PLANS - FLOORS 2 & 3
A1.3	PROPOSED PLANS - FLOOR 4 & ROOF
A2.1	PROPOSED EXTERIOR ELEVATION - EAST (FRONT FACADE)
A2.2	PROPOSED EXTERIOR ELEVATION - SOUTH

PROPOSED EXTERIOR ELEVATION - WEST

PROPOSED EXTERIOR ELEVATION - NORTH

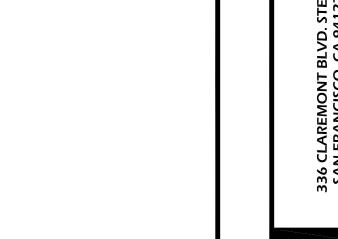
PROPOSED SECTION A-A' PROPOSED SECTION B-B'

PROPOSED SECTION C-C'

PROPOSED SECTION D-D'

PROJECT TEAM	:	
OWNER:	ARCHITECT:	SURVEYOR:
CHRIS DURKIN	DUMICAN MOSEY ARCHITECTS	WESTOVER SURVEYING
3819 DIVISADERO ST., #3	128 10TH STREET, 3RD FLOOR	336 CLAREMONT BLVD., SUITE 2
SAN FRANCISCO, CA 94123	SAN FRANCISCO, CA 94103	SAN FRANCISCO, CA 94127
T: 415.407.0486	T: 415.495.9322	T: 415.242.5400
E: CFDURKIN@GMAIL.COM	F: 415.651.9290	F: 415.242.5410
	E: EDUMICAN@DUMICANMOSEY.COM	E: DAN@WESTOVERSURVEYING.COM
	C: ERIC DUMICAN	C: DANIEL J. WESTOVER







	LEGEND
GE	
	PG&E BOX
GV M	GAS VALVE
₩V >>	WATER VALVE
<u>S</u>	SEWER MANHOLE
<u>WM</u>	WATER METER
	STORM WATER INLET
	CONCRETE OR BRICK WALL
	WOOD FENCE
_ —	PROPERTY LINE
TW	TOP OF WALL ELEVATION
1000 1000 1000	TREE WITH DIAMETER
0	SET RIVET WITH TAG "LS 7779" IN TOP OF WALL OR IN CONCRETE SIDEWALK
•	SET TACK WITH TAG "LS 7779" IN WOOD FENCE

GRAPHIC SCALE

(IN FEET) 1 inch = 8 ft.

GENERAL NOTES:

- 1. ALL ANGLES ARE NINETY DEGREES UNLESS OTHERWISE NOTED.
- 2. ALL DISTANCES ARE IN TENTHS AND HUNDREDTHS OF FEET.
- ELEVATIONS ARE BASED UPON THE CITY AND COUNTY OF SAN FRANCISCO DATUM.

UTILITY NOTE

UTILITIES SHOWN HEREON WERE PLOTTED FROM OBSERVED SURFACE EVIDENCE. ALL UTILITIES MUST BE VERIFIED WITH RESPECT TO SIZES, HORIZONTAL AND VERTICAL LOCATIONS BY THE OWNER AND/OR CONTRACTOR PRIOR TO DESIGN OR CONSTRUCTION. IT IS RECOMMENDED TO HAVE ALL UNDERGROUND UTILITIES ACCURATELY LOCATED PRIOR TO ANY EXCAVATION. NO RESPONSIBILITY IS ASSUMED BY THE SURVEYOR FOR THE LOCATION OF UNDERGROUND OR HIDDEN UTILITIES.

SURVEYOR'S STATEMENT

DATE: 7/17/13

This map was prepared by me or under my direction and is based upon a field survey at the request of Chris Durkin in April 2013.

BY:

DANIEL J. WESTOVER, L.S. 7779

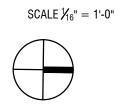
LICENSE EXPIRES: 12/31/2013

~SHEET~

(415)
WESTOVER www.westc

CLAYTON STREET DOWNEY STREET THIS AERIAL VIEW + BLOCK PATTERN ANALYSIS IS BASED ON A GOOGLE SATELLITE IMAGE AND IS APPROXIMATE. IT DOES NOT REPRESENT A SURVEY PREPARED BY A LICENSED SURVEYER.

EXISTING CONTEXT PLAN





EAST VIEW REAR YARDS

DURKIN RESIDENCE ASHBURY STREET, SAN FRANCISCO, CA 94117

DUMICAN MOSEY
ARCHITECTS

128 10th street, 3rd floor san francisco, california 94103 t: 415.495.9322 f: 415.651.9290

NOT FOR CONSTRUCTION


Job No.		13101
	Issue	Date
	PLANNING COMMISSION HEARING SET	07.01.14


Drawing Title

SITE AERIAL VIEW / CONTEXT ANALYSIS

Sheet Number

A0.1

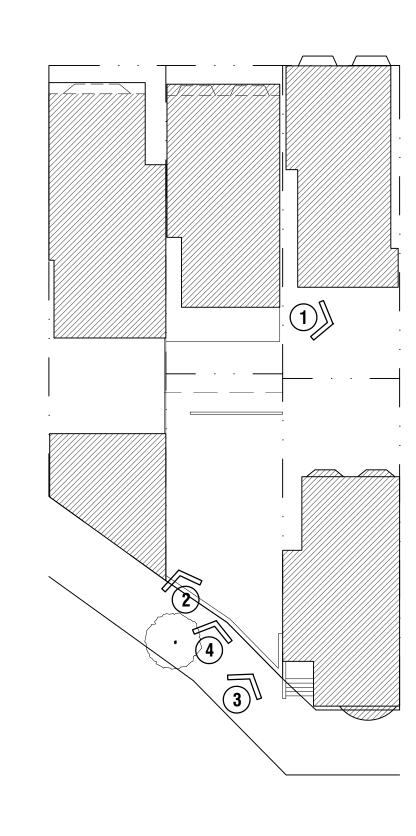




NORTH WEST VIEW - FROM ASHBURY STREET







DUSTABILITY STREET SAN FRANCISCO CA 94117

DUMICAN MOSEY ARCHITECTS

128 10th street, 3rd floor san francisco, california 94103 t: 415.495.9322 f: 415.651.9290

NOT FOR CONSTRUCTION

Job No.	13101	
Issue	Date	
PLANNING COMMISSION	N	
HEARING SET	07.01.14	


Drawing Title

CONTEXT PHOTOGRAPHS

Sheet Number

A0.2

WEST VIEW - FROM ASHBURY STREET









5 VIEW TOWARDS CLAYTON STREET

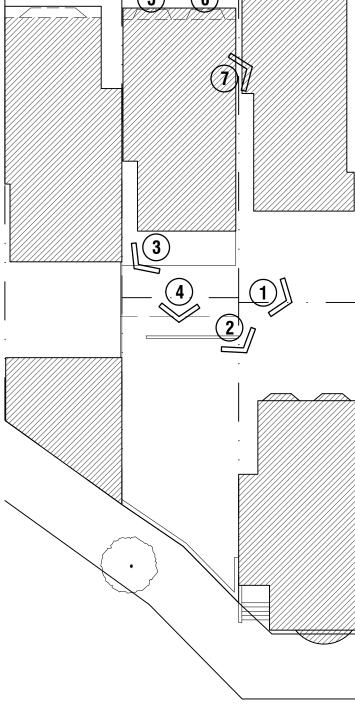












DUMICAN MOSEY ARCHITECTS

128 10th street, 3rd floor san francisco, california 94103 t: 415.495.9322 f: 415.651.9290


NOT FOR CONSTRUCTION

Job No. Issue PLANNING COMMISSION HEARING SET	13101 Date
PLANNING COMMISSION	
	-
	07.01.14

Drawing Title

CONTEXT PHOTOGRAPHS

Sheet Number



VIEW FROM REAR YARD TOWARDS ASHBURY STREET



1032-34 ASHBURY STREET

ASHBURY STREET (EAST)

1040 ASHBURY STREET

1054-56 ASHBURY STREET

EXISTING STREETSCAPE - EAST

DURKIN RESIDENCE 1055 ASHBURY STREET, SAN FRANCISCO, CA 94117

DUMICAN MOSEY ARCHITECTS

128 10th street, 3rd floor san francisco, california 94103 t: 415.495.9322 f: 415.651.9290

NOT FOR CONSTRUCTION

Job No.			13101
Issue	Issue Da		ate
PLA	NING COMMIS	SSION	
HEA	RING SET		07.01.14

Drawing Title

EXISTING STREETSCAPE (EAST)

Sheet Number

A0 4



ASHBURY ST.

DOWNEY ST.

EXISTING LOT

DURKIN RESIDENCE OF SALES

DUMICAN MOSEY ARCHITECTS

128 10th street, 3rd floor san francisco, california 94103 t: 415.495.9322 f: 415.651.9290

NOT FOR CONSTRUCTION

Job No.			13101
Issue		Da	ate
PLANNI	NG COMMISS	SION	
HEARIN	G SET		07.01.14

Drawing Title

VIEW OF EXISTING SITE

Sheet Number

A0.5-A



NOTE: THIS THREE DIMENSIONAL RENDERING AND PHOTO MONTAGE IS REPRESENTATIONAL IN-NATURE AND MAY VARY MINIMALLY FROM ACTUAL CONDITIONS.

ASHBURY ST. DOWNEY ST.

PREVIOUSLY APPROVED VARIANCE (CASE NO. 90 030V) OF 1991 PROPOSED DESIGN

DURKIN RESIDENCE OF STATE OF STREET SAN FRANCISCO CA 94117

DUMICAN MOSEY ARCHITECTS

128 10th street, 3rd floor san francisco, california 94103 t: 415.495.9322 f: 415.651.9290

NOT FOR CONSTRUCTION

Job No.	13101
Issue	Date
PLANNING CC	MMISSION
HEARING SET	07.01.14

Drawing Title

VIEW OF 1991 APPROVED VARIANCE

Sheet Number

A0.5-B



NOTE: THIS THREE DIMENSIONAL RENDERING AND PHOTO MONTAGE IS REPRESENTATIONAL IN-NATURE AND MAY VARY MINIMALLY FROM ACTUAL CONDITIONS.

ASHBURY ST. DOWNEY ST.

PROPOSED DESIGN

DURKIN RESIDENCE OF SALET SAN ERANCISCO CA 94117

DUMICAN MOSEY ARCHITECTS

128 10th street, 3rd floor san francisco, california 94103 t: 415.495.9322 f: 415.651.9290

NOT FOR CONSTRUCTION

Job No.	13101
Issue	Date
PLANNING CO	OMMISSION
HEARING SET	07.01.14

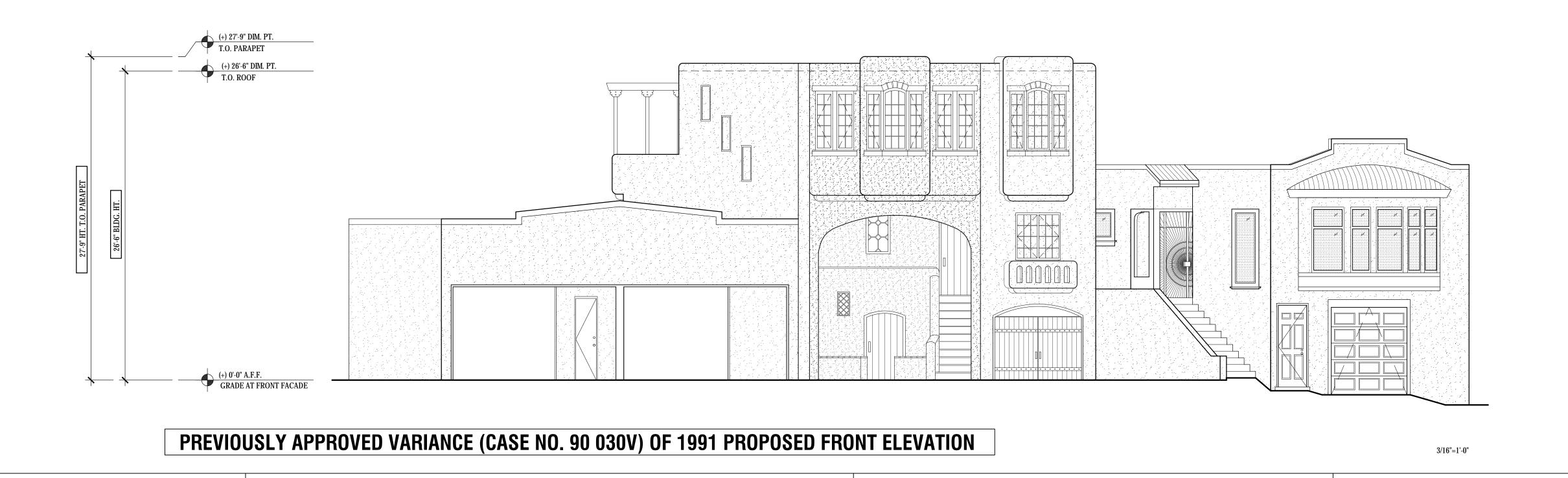
Drawing Title

VIEW OF PROPOSED DESIGN

Sheet Number

A0.5-C





DUMICAN MOSEY

128 10th street, 3rd floor san francisco, california 94103 t: 415.495.9322 f: 415.651.9290

NOT FOR CONSTRUCTION

Job No.		13101
	Issue	Date
	PLANNING COMMISSION HEARING SET	07.01.14

Drawing Title

FRONT ELEVATION ANALYSIS

Sheet Number

A0.6

DURKIN RESIDENCE DES ASHBURY STREET, SAN FRANCISCO, CA 94117

DUMICAN MOSEY ARCHITECTS

128 10th street, 3rd floor san francisco, california 94103 t: 415.495.9322 f: 415.651.9290

NOT FOR CONSTRUCTION

Job No.	Job No.	
	Issue [Date
	PLANNING COMMISSION	
	HEARING SET	07.01.14

Drawing Title

EXITING DIAGRAM & CALCULATIONS

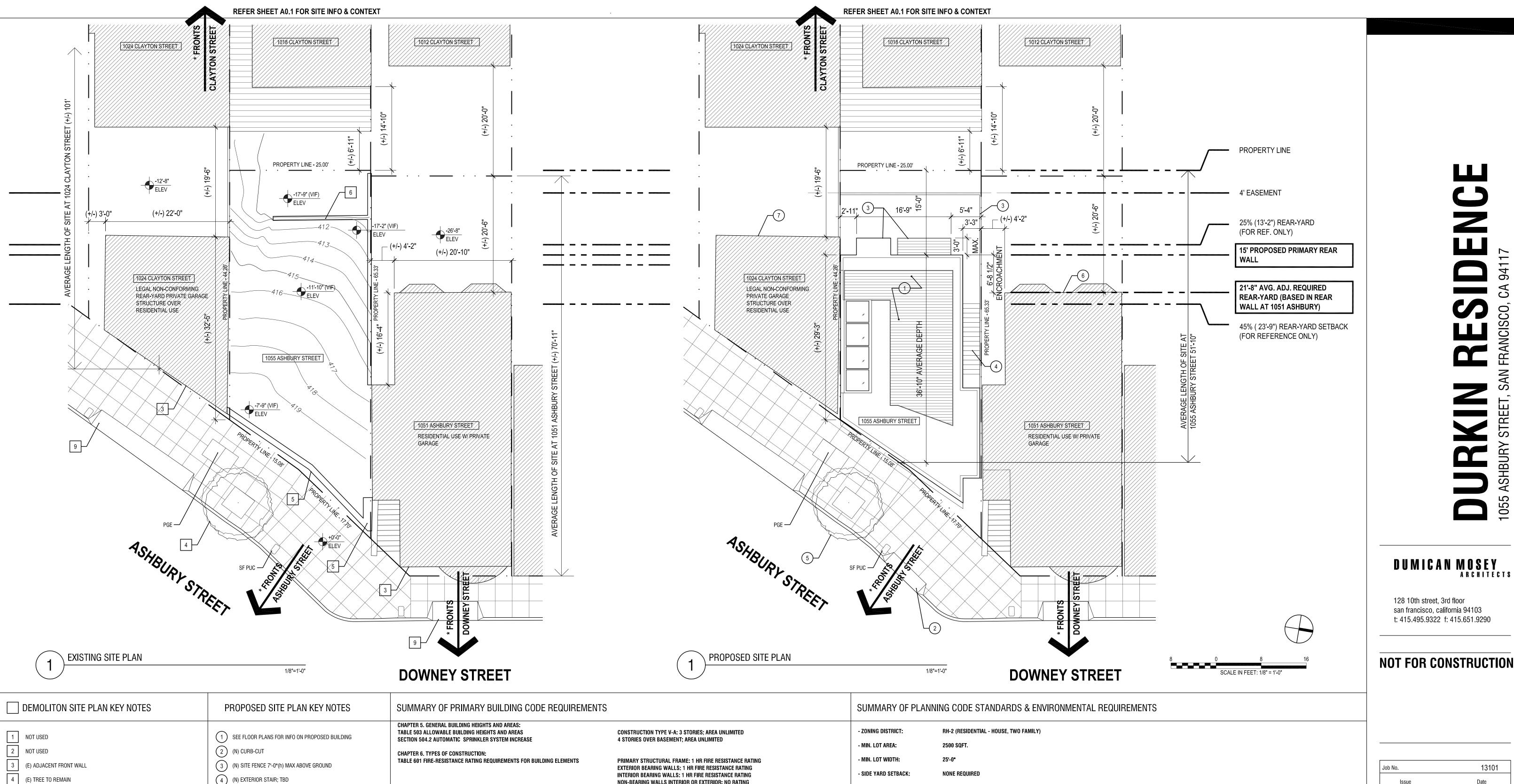
Sheet Number

A0.7

EXITING DIAGRAM

3/32"=1'-0"

EGEND	OCCUPANCY LOAD CALCULATIONS	EGRESS EXITING CALCULATIONS	
HABITABLE AREA	- TOTAL HABITABLE AREA: (+/-) 2,703 GSF GARAGE / MECHANICAL SPACE: (+/-) 531 GSF TOTAL ROOF DECK / BALCONY: (+/-) 349 GSF.	TOTAL OCCUPANCY LOAD: 19 OCC. (ONE EXIT REQUIRED PER 1015.1, CBC 2010.)	
GARAGE / MECHANICAL	-OCCUPANCY LOAD (R-3) =HABITABLE +ROOF DECK AREA: (+/-) 3052 GSF / 200 = 16	EXIT ACCESS TRAVEL DISTANCE FROM BASEMENT TO MAIN ENTRANCE: 117' < 250' (1016.1, CBC2010)	
D ROOF DECK / BALCONY	-OCCUPANCY LOAD (U) = GARAGE / MECHANICAL: (+/-) 531 GSF / 200 = 3	EXIT ACCESS TRAVEL DISTANCE FROM ROOF DECK TO MAIN ENTRANCE: 129' < 250' (1016.1, CBC2010)	
EXTT EXTERIOR EXIT DOOR PATH OF EXIT ACCESS TRAVEL	- TOTAL OCCUPANCY LOAD: 19		
		TRAVEL DISTANCE FROM THE MOST REMOTE OCCUPIED POINT TO A STAIRWAY PER SFBC 1014.4: - ON BASEMENT LEVEL: +/- 43' < 50' - ON FLOOR 4: +/- 47' < 50' - ON ROOF DECK: +/- 44' < 50'	
	NOTE: FOR THE PURPOSE OF OCCUPANCY LOAD CALCULATIONS GROSS FLOOR AREA IS MEASURED AS AREA WITHIN THE INSIDE PERIMETER	17-44 < 30	
	OF THE EXTERIOR WALLS OF THE BUILDING PER CBC SECTION 1002.	NOTE: NO 75'-0" COMMON PATH OF EGRESS REQUIRED WHEN ONE EXIT IS PERMITTED.	



(N) EXTERIOR STAIR; TBD

(E) ADJACENT REAR WALL OF RESIDENTIAL USE W/ PRIVATE GARAGE; 20'-0"(h) MIN

(E) ADJACENT REAR WALL OF PRIVATE GARAGE OVER RESIDENTIAL USE, 20'-0"(h) MIN

(8) (N) 3'-0" MAX. ALLOWABLE PROJECTION

(E) TREE TO REMAIN

5 (E) RETAINING WALL

8 NOT USED

6 REMOVE (E) SITE FENCE

7 REMOVE (E) FENCE AT FRONT

9 (E) CURB CUT AT ADJACENT PROPERTY

- SIDE YARD SETBACK: NONE REQUIRED INTERIOR BEARING WALLS: 1 HR FIRE RESISTANCE RATING NON-BEARING WALLS INTERIOR OR EXTERIOR: NO RATING - FRONT YARD SETBACK: AVERAGE OF ADJACENT BUILDING |PLANNING COMMISSION | TABLE 602 FIRE-RESISTANCE RATING REQUIREMENTS FOR EXTERIOR WALLS LOAD BEARING WALLS, FIRE SEPARATION DISTANCE LESS THAN 5': 1 HR RATING HEARING SET - REAR YARD SETBACK: 45% OF AVERAGE LOT DEPTH OR AVERAGE OF ADJ. BUILDINGS REAR WALL (NOT LESS THAN GREATER OF: 25% OF LOT DEPTH OR 15'-0" (REF. SEC. 134)) **BASED ON FIRE SEPARATION DISTANCE** NON-BEARING WALLS, FIRE SEPARATION DISTANCE LESS THAN 3': 1 HR RATING PLANNING COMMISSION - NOTE: IN THE CASE OF ANY LOT THAT ABUTS ALONG BOTH ITS SIDE LOT LINES UPON LOTS WITH BUILDINGS THAT FRONT ON ANOTHER STREET OR ALLEY, BOTH LOTS ON WHICH IT |HEARING SET REVISIONS 09.02.14 | SO ABUTS SHALL BE DISREGARDED, AND THE MINIMUM REAR YARD DEPTH FOR THE SUBJECT LOT SHALL BE EQUAL TO 25 PERCENT OF THE TOTAL DEPTH OF THE SUBJECT LOT, OR **CHAPTER 7. FIRE AND SMOKE PROTECTION FEATURES:** 15 FEET, WHICHEVER IS GREATER. (REF. SEC. 134 (c)(4)(B)) SECTION 705.8.1 ALLOWABLE AREA OF OPENINGS FIRE SEPARATION DISTANCE LESS THAN 3": OPENINGS NOT PERMITTED TABLE 705.8 MAXIMUM AREA OF EXTERIOR WALL OPENINGS BASED ON FIRE FIRE SEPARATION DISTANCE 3'-5': 25% OF AN EXTERIOR WALL IN A STORY - REAR YARD PROJECTIONS: PERMITTED OBSTRUCTIONS INTO SETBACKS: MIN. 7'-6" HEADROOM FOR OVERHEAD HORIZONTAL PROJECTIONS. MAX. 3'-0" DEPTH FOR PROJECTIONS INTO REQUIRED OPEN AREA. SEPARATION DISTANCE AND DEGREE OF OPENING PROTECTION FIRE SEPARATION DISTANCE 5' OR MORE: UNLIMITED THE COMBINED LENGTH OF ALL BAY WINDOWS AND BALCONIES PROJECTING INTO THE REQUIRED OPEN AREA IS LIMITED TO 2/3 OF THE BUILDABLE WIDTH OF THE LOT ALONG A REAR BUILDING WALL. (REF., SEC. 136 (c)(3)) SECTION 705.11 PARAPETS OPENINGS IN ROOF CLOSER THAN 5' TO EXTERIOR FIRE RATED WALL: PROVIDE FIRE RATED PARAPET WALL 30" (H) MIN - OPEN SPACE: - 60 SQFT. MIN. AREA, 6'-0" MIN. WIDTH PRIVATE OPEN SPACE/DWELLING UNIT (REF., SEC. 135 & TABLE 135A) Drawing Title - OPEN SPACE MUST FACE A STREET OR REAR-YARD AND BE UNOBSTRUCTED TO THE SKY SECTION 708.4 SHAFT ENCLOSURES FIRE RESISTANCE RATING ELEVATOR SHAFT ENCLOSURE - 2 HR FIRE RESISTANCE RATING FOR 4 STORIES OR MORE, **INCLUDING BASEMENT** - MAX. HEIGHT LIMIT: - 30'-0" MAX. AT FRONT LOT LINE OR SETBACK w/ A 45 DEG. SLOPE BACK TO 40'-0" MAX. (REF. SEC. 261.c.1) EXISTING & PROPOSED SECTION 708.5 CONTINUITY FIRE BARRIER - NOTE: MAX. HT. IS REDUCED TO 35'-0" WHERE AVERAGE GROUND ELEVATION AT REAR OF LOT IS LOWER BY 20'-0" OR MORE (REF. SEC. 261.b.2) **SECTION 715 OPENING PROTECTIVES** REQUIRED ASSEMBLY RATING 2 HR; MIN FIRE DOOR ASSEMBLY RATING 90 MIN REQUIRED ASSEMBLY RATING 1 HR; MIN FIRE DOOR ASSEMBLY RATING 45 MIN TABLE 715.4 FIRE DOOR AND FIRE SHUTTER FIRE PROTECTION RATING CHAPTER 10. MEANS OF EGRESS: GENERAL NOTES TABLE 1004.1.1 MAXIMUM FLOOR AREA ALLOWANCES PER OCCUPANT RESIDENTIAL, PRIVATE GARAGE: 200 GSF ACCESSORY OCCUPANCIES (10% OF FLOOR AREA MAX): 300 GSF Sheet Number REQUIRED IN BUILDINGS 4 STORIES OR MORE ABOVE GRADE PLANE SECTION 1009.13 STAIRWAY TO ROOF 1. THIS SITE PLAN IS GRAPHIC IN-NATURE AND DOES NOT REPRESENT A SURVEY TABLE 1016.1 EXIT ACCESS TRAVEL DISTANCE 250 FEET 2. DIMENSIONS OF ADJACENT BUILDINGS ARE BASED ON SITE SURVEY DATED 13 MARCH, 2013. REFER C-1 OF THIS SET. 1 EXIT IS PERMITTED WITH MAX OCCUPANT LOAD OF 20 OR LESS SECTION 1021 NUMBER OF EXITS AND CONTINUITY SFBC SECTION 1014 EXIT ACCESS TRAVEL DISTANCE FROM THE MOST REMOTE POINT TO STAIRWAY ON BASEMENT, 4TH FLOOR & ROOF DECK 50' MAX.

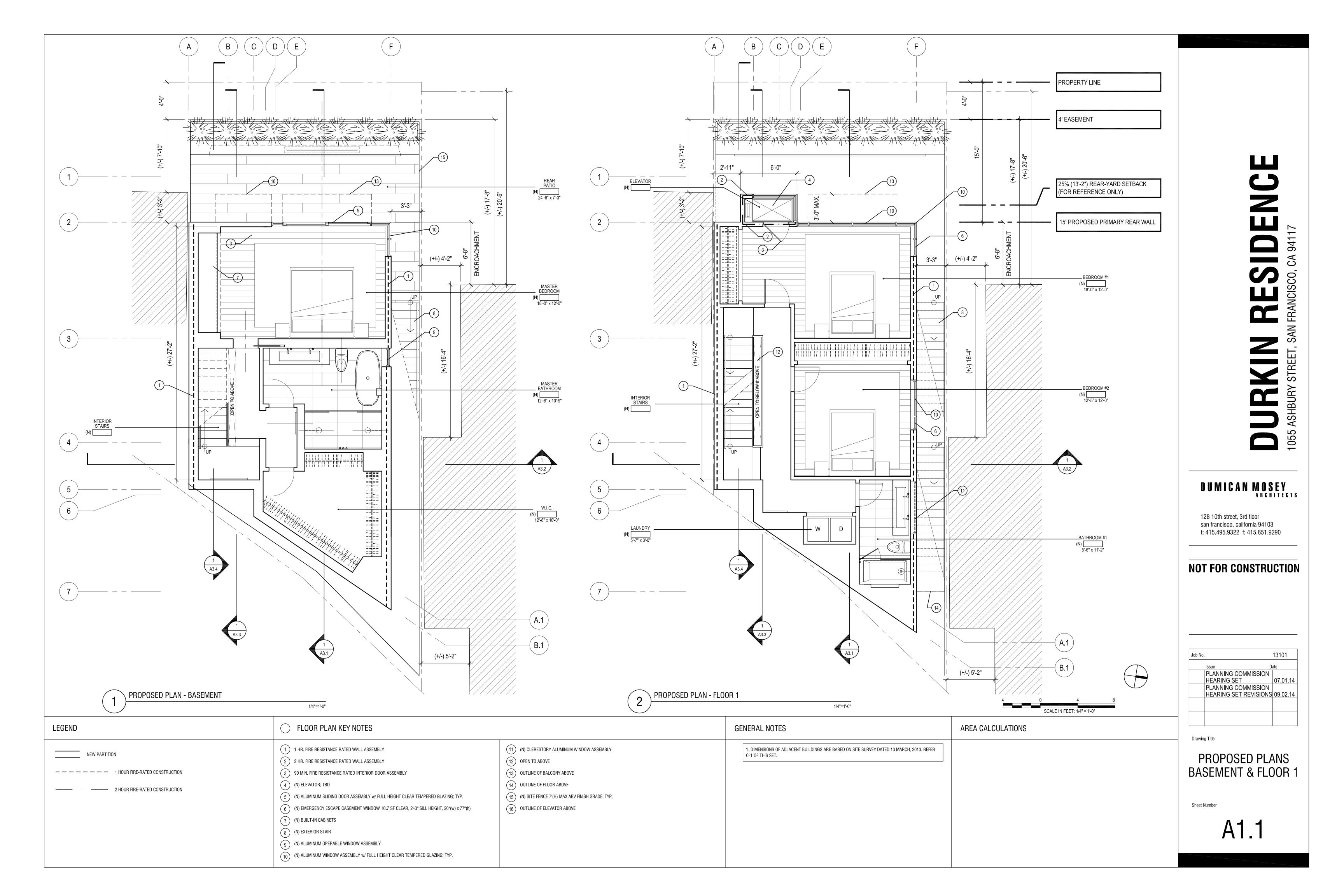
DUMICAN MOSEY

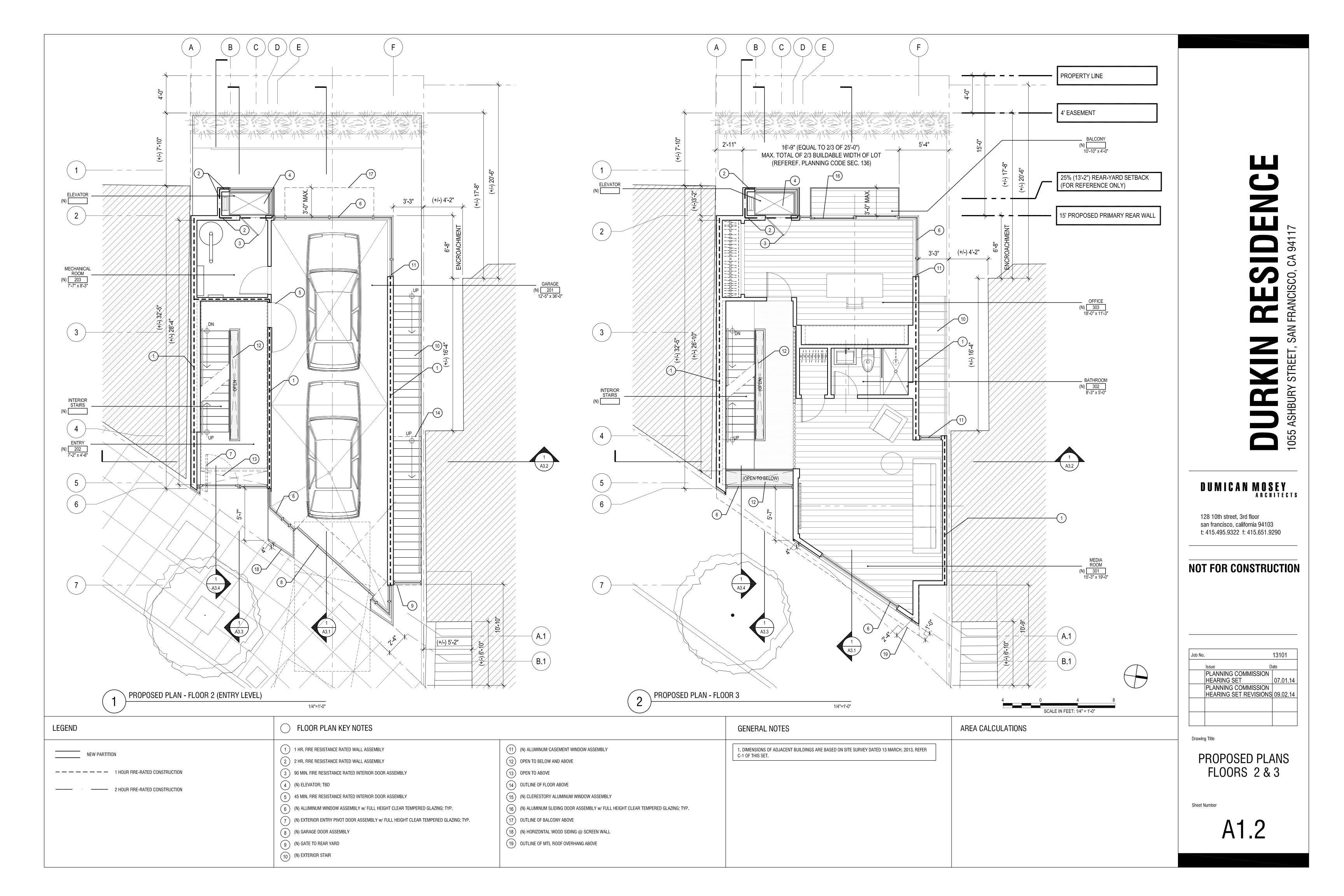
128 10th street, 3rd floor

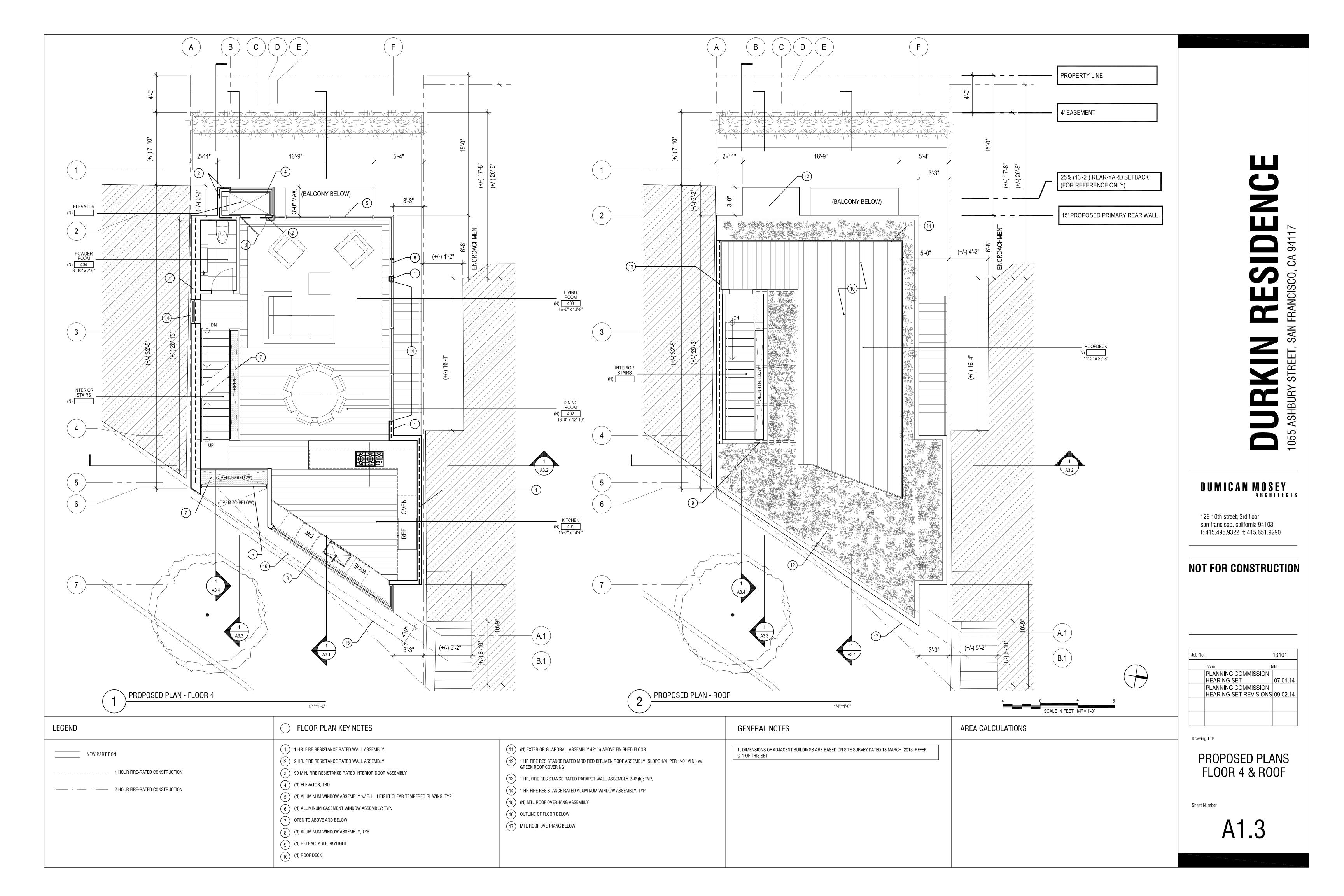
san francisco, california 94103 t: 415.495.9322 f: 415.651.9290

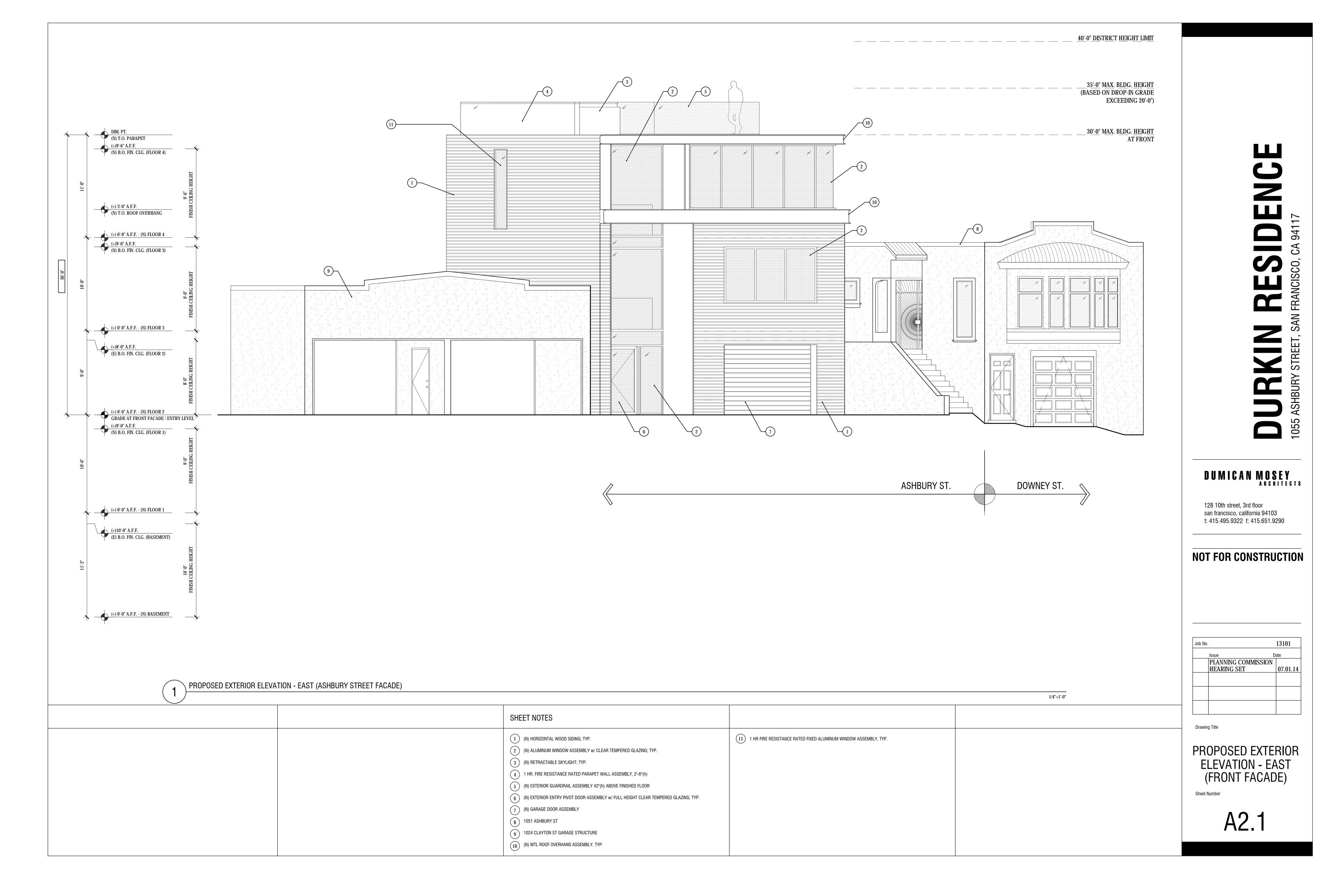
SITE PLANS

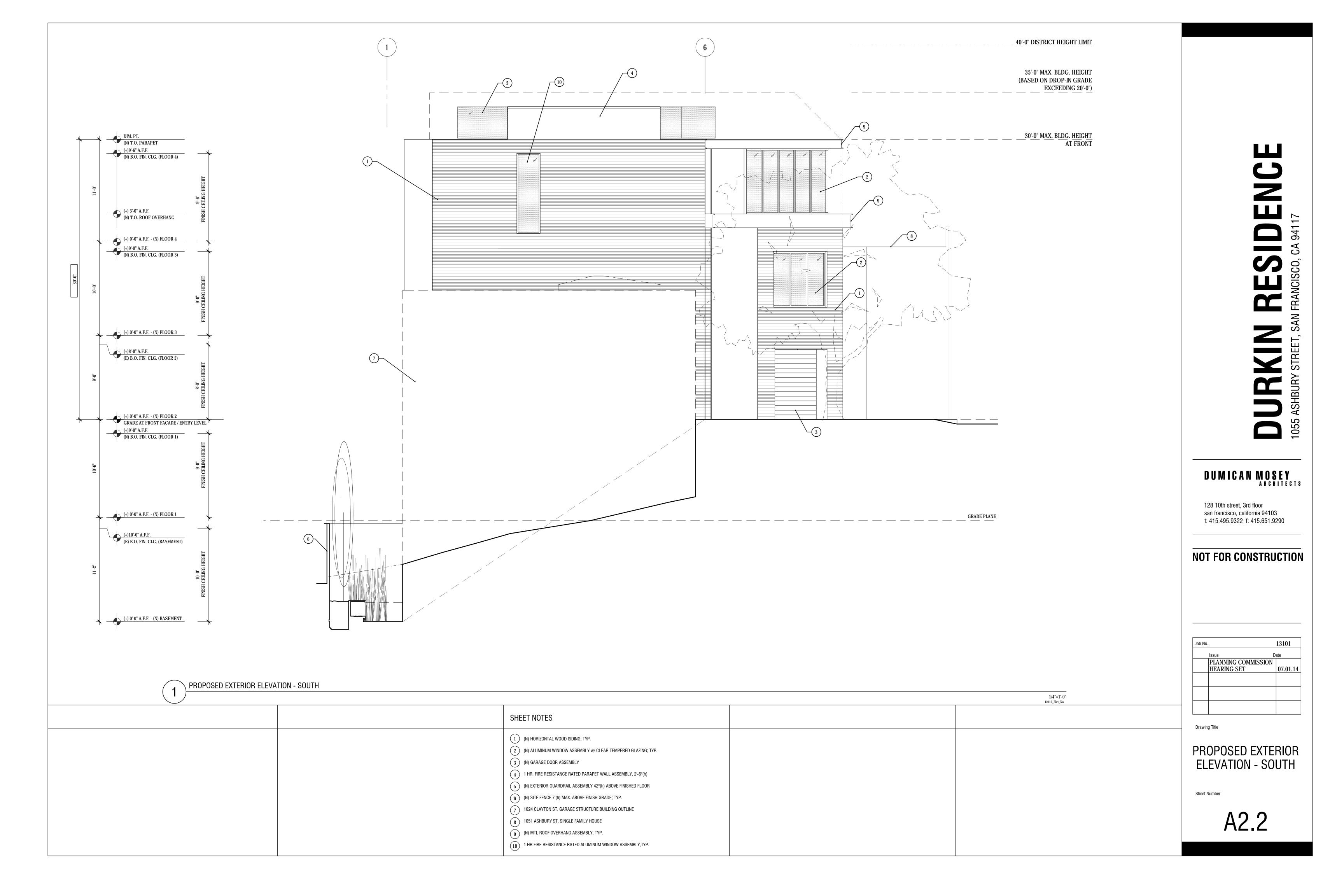
13101

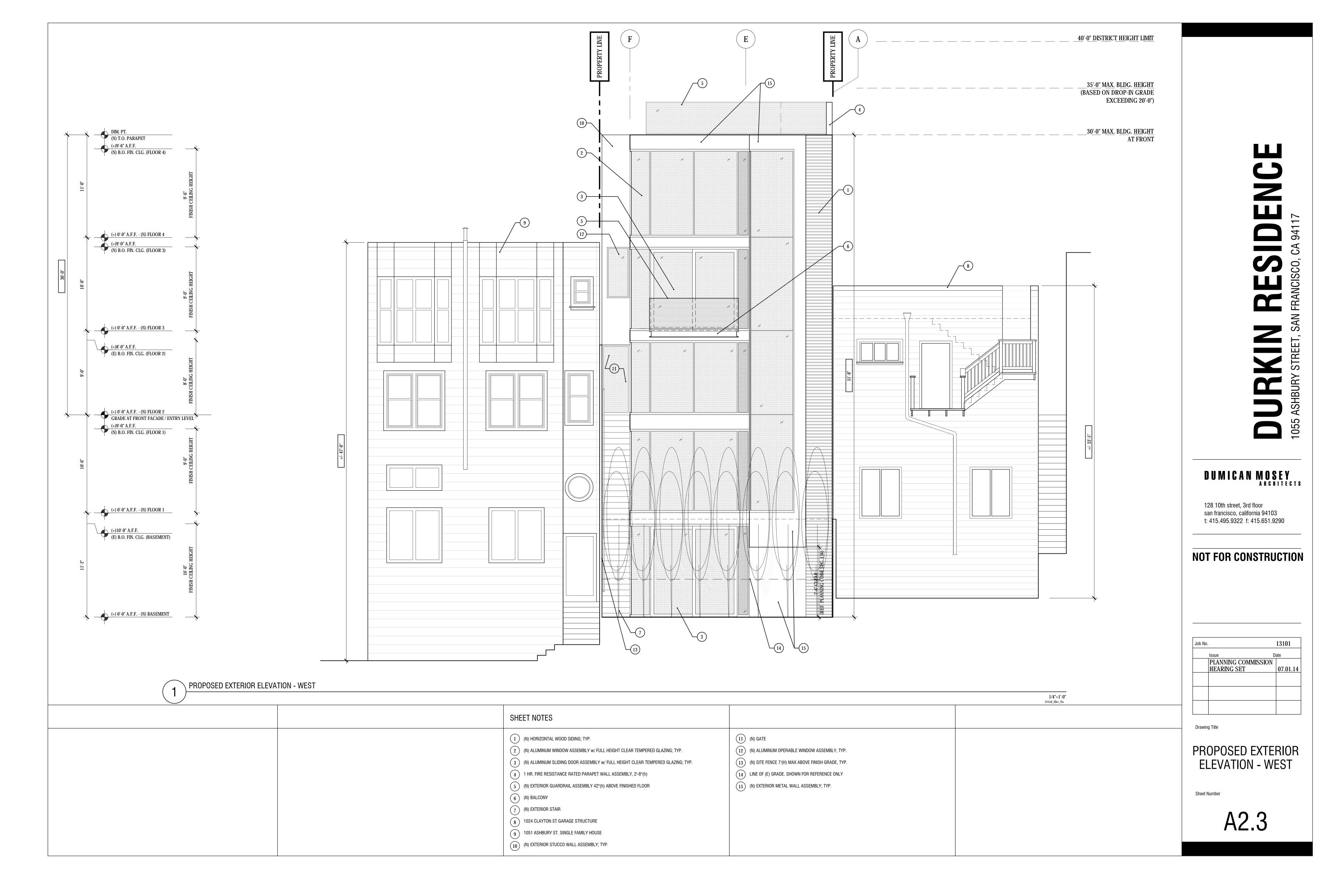


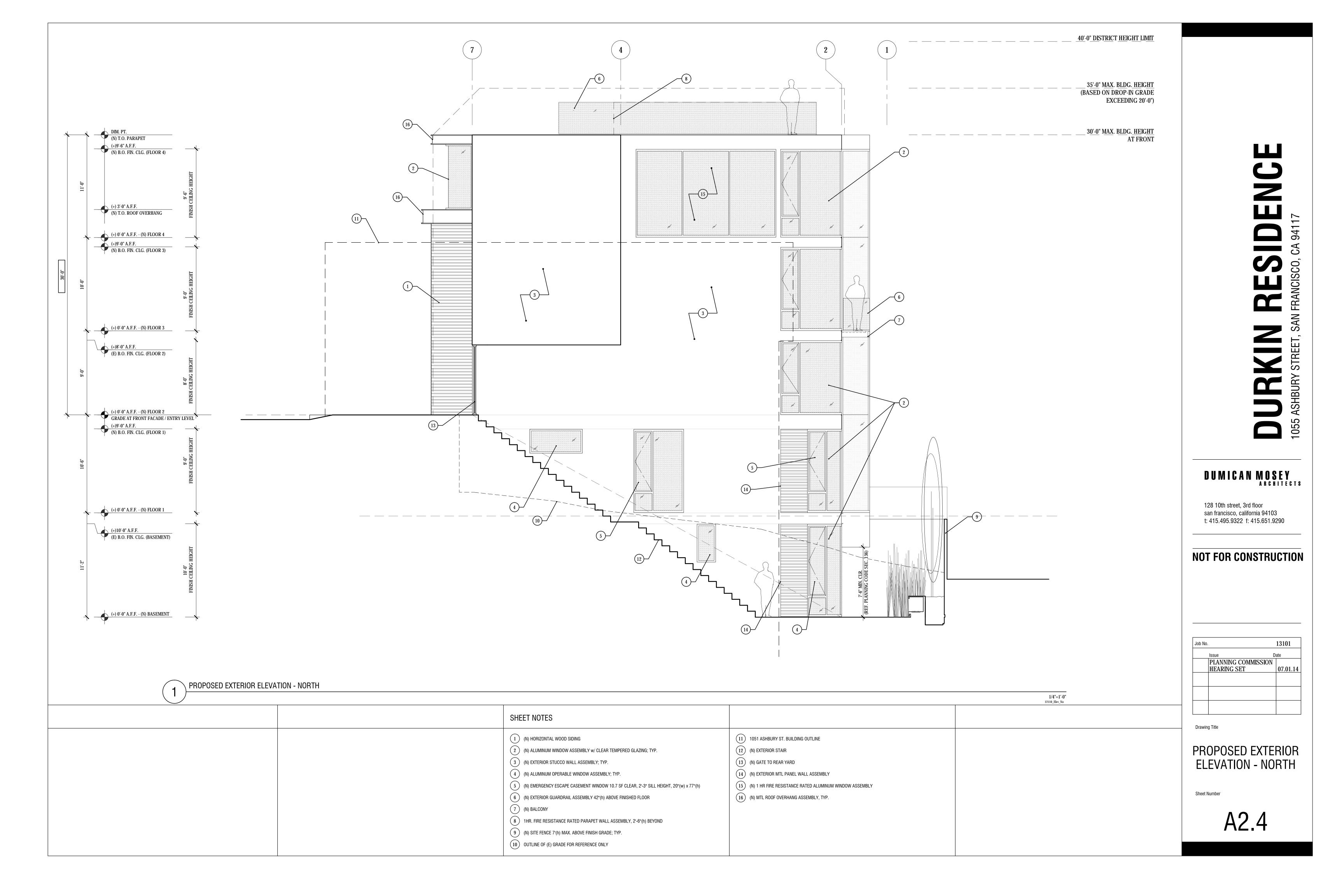


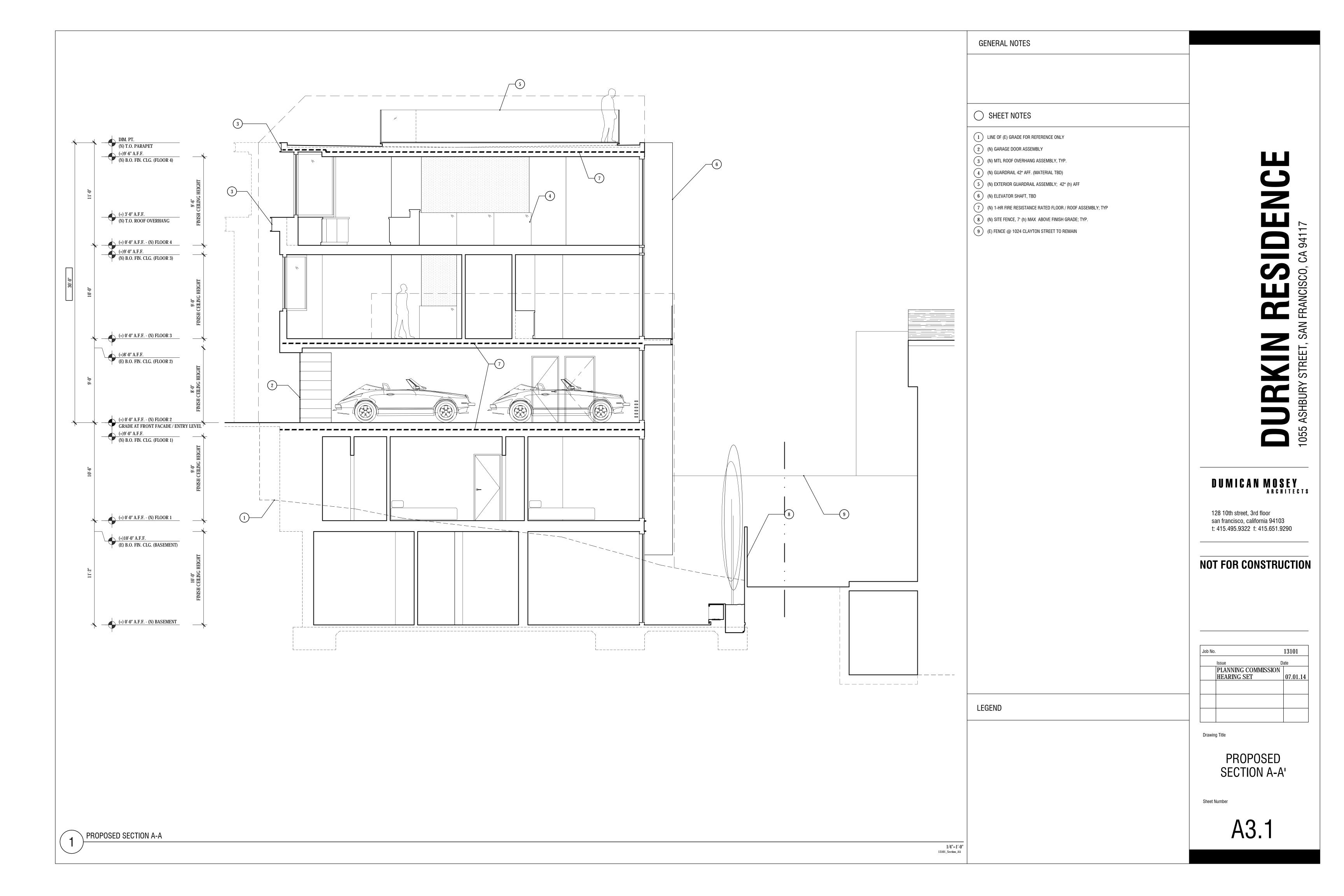


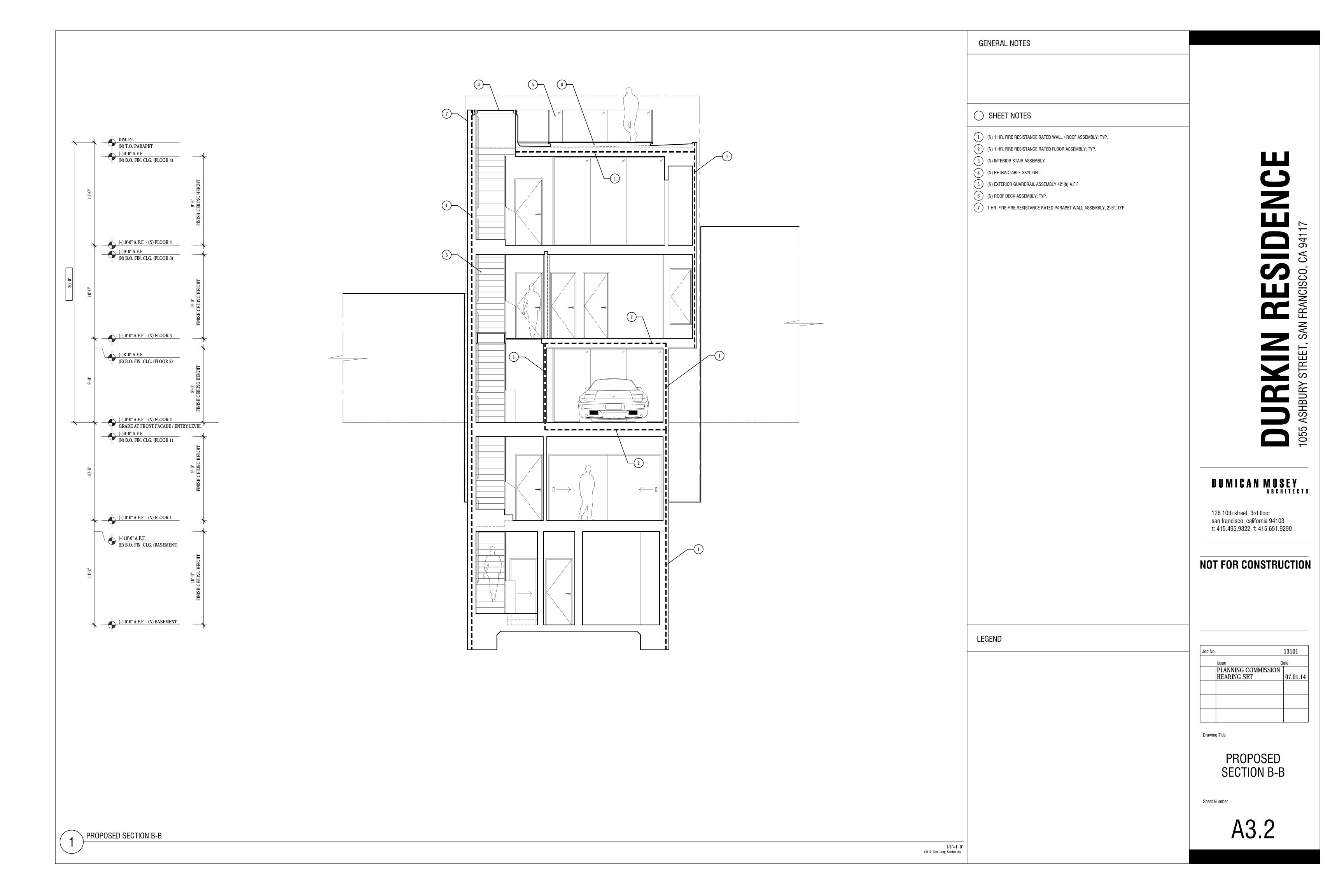


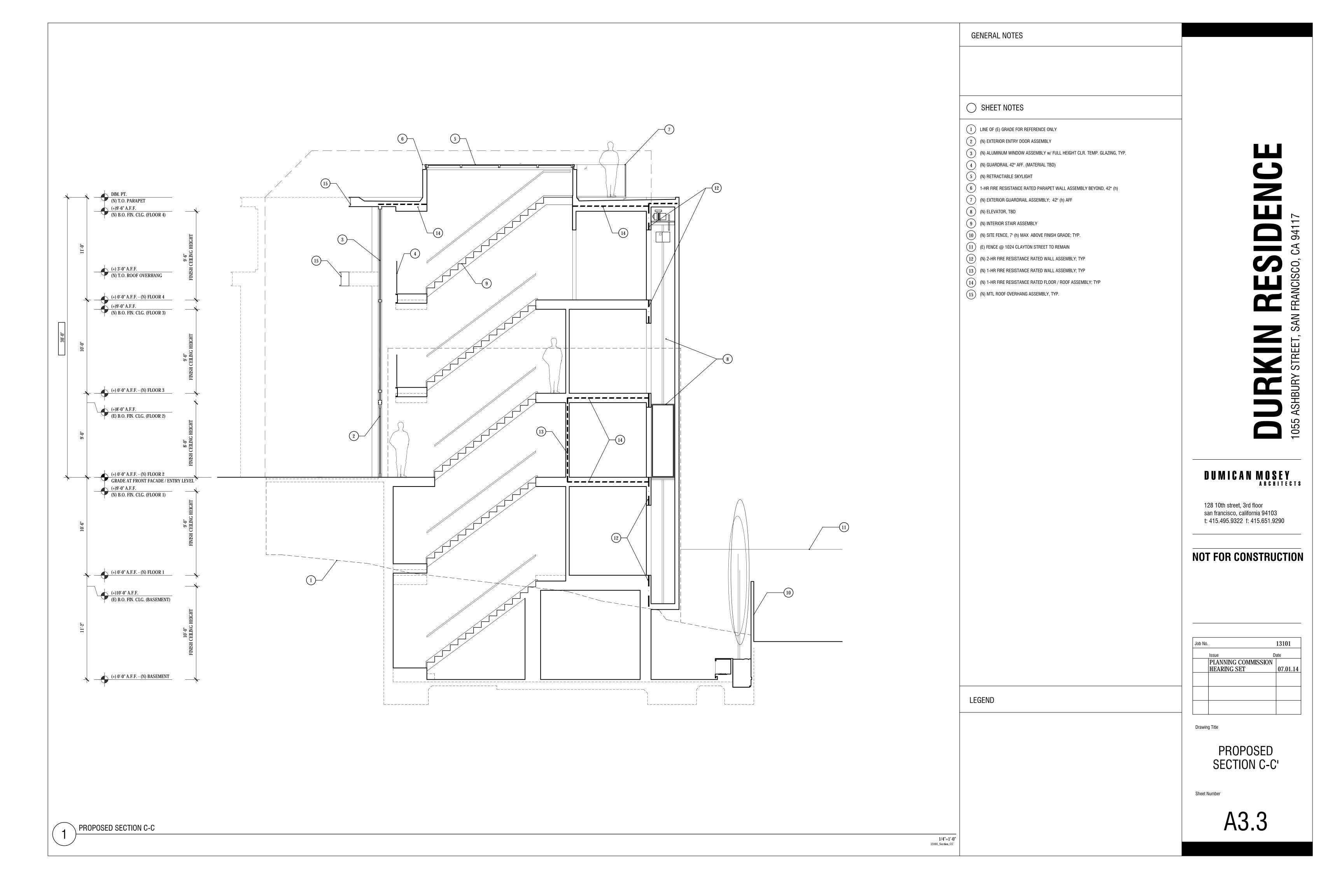


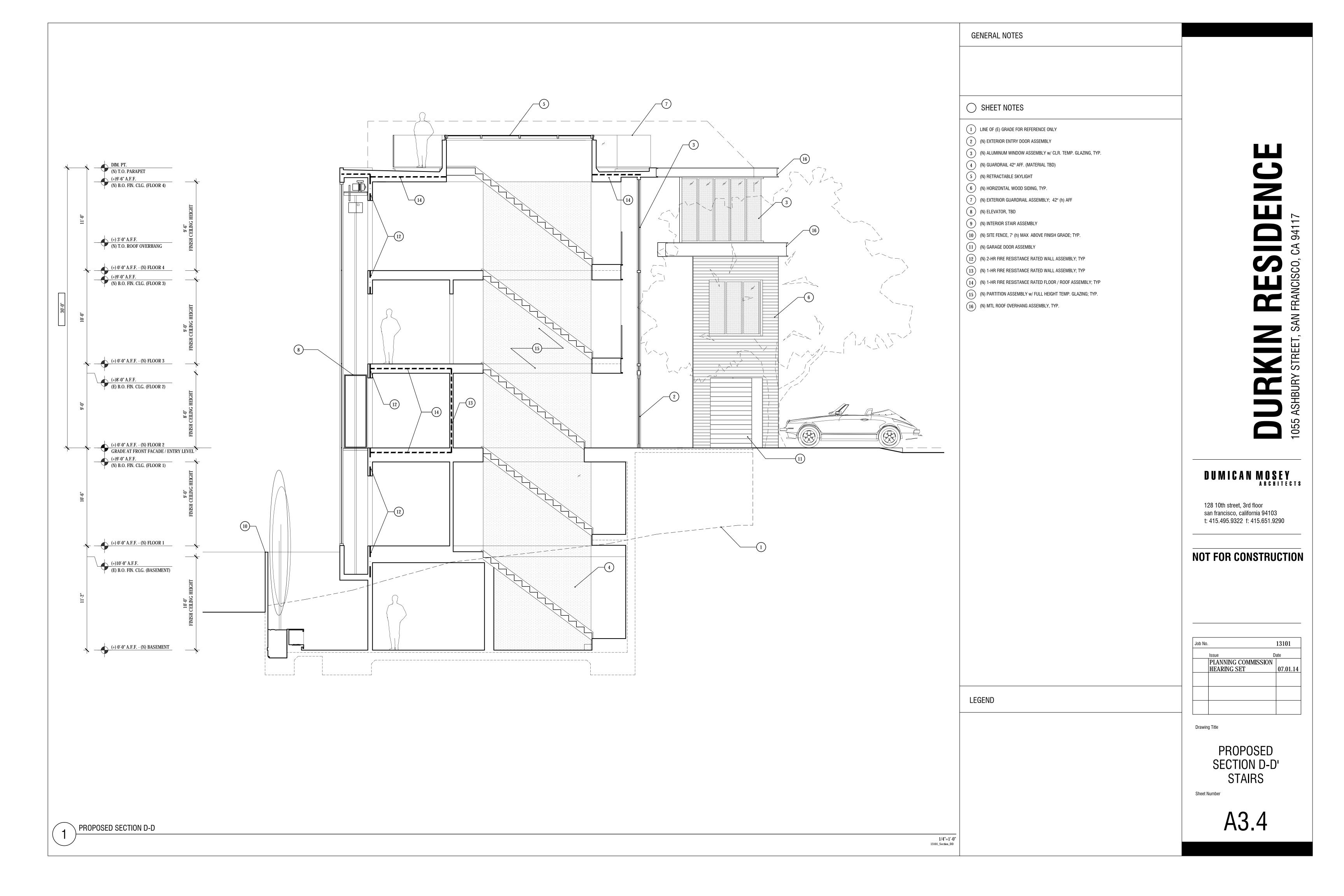












Discretionary Review Full Analysis

HEARING DATE AUGUST 7, 2014

Date: July 31, 2014
Case No.: 2013.0771DV

Project Address: 1055 ASHBURY STREET

Permit Application: 2013.07.31.3282

Zoning: RH-2 (Residential House, Two-Family) District

40-X Height and Bulk District

Block/Lot: 1269/167

Project Sponsor: Eric Dumican, Architect

880 Harrison Street, #302 San Francisco, CA 94107

Staff Contact: Glenn Cabreros – (415) 558-6169

glenn.cabreros@sfgov.org

Recommendation: Do not take DR and approve the project as proposed.

PROJECT DESCRIPTION

The project proposes new construction of a three-story, single-family residence on a vacant lot.

SITE DESCRIPTION AND PRESENT USE

The project site is located on Lot 167 in Assessor's Block 1269 on the west side of Ashbury Street at the intersection of Ashbury and Downey Streets. The project site is a steeply down-sloping lot 25 feet wide with an average depth of approximately 37 feet.

SURROUNDING PROPERTIES AND NEIGHBORHOOD

The adjacent building directly south of the project is a one-story garage structure on a through lot that also contains a three-story-plus-attic, single-family residence which fronts onto Clayton Street. The adjacent building directly north of the project is a two-story, single-family residence. The subject block face, along Ashbury and Downey Streets contains a mix of two- and three-story buildings. Due to the steep topography, the buildings that front onto Downey Street have tall rear facades, with many being four- to five-stories tall. The opposite block face, along Ashbury Street, contains a mix of large four-story, multi-unit residential buildings.

1650 Mission St. Suite 400 San Francisco, CA 94103-2479

Reception:

415.558.6378

Fax:

415.558.6409

Planning Information: 415.558.6377

BUILDING PERMIT APPLICATION NOTIFICATION

TYPE	REQUIRED PERIOD	NOTIFICATION DATES	DR FILE DATE	DR HEARING DATE	FILING TO HEARING TIME
311 Notice	30 days	April 1, 2014 – May 1, 2014	May 1, 2014	August 7, 2014	99 days

HEARING NOTIFICATION

ТҮРЕ	REQUIRED PERIOD	REQUIRED NOTICE DATE	ACTUAL NOTICE DATE	ACTUAL PERIOD
Posted Notice	10 days	July 28, 2014	July 28, 2014	10 days
Mailed Notice	10 days	July 28, 2014	July 28, 2014	10 days

PUBLIC COMMENT

	SUPPORT	OPPOSED	NO POSITION
Adjacent neighbor(s)		1 (DR requestor)	
Other neighbors on the block or directly across			
the street			
Neighborhood groups			

DR REQUESTOR

Francis D. Ryan of 1026 Clayton Street, which is located directly south/southwest of the project.

DR REQUESTOR'S CONCERNS AND PROPOSED ALTERNATIVES

Issue #1: The project sponsor has misrepresented the project site as a corner lot, which would allow the project to have a 15-foot rear yard requirement.

Issue #2: The Urban Design Element identifies Ashbury Street as "Excellent" for its quality of views and as an area that contributes to San Francisco's visual form and character.

Issue #3: The project would impact privacy to neighboring interior spaces.

Issue #4: The size of the proposed project would over-develop the substandard sized lot.

Reference the *Discretionary Review Application* for additional information. The *Discretionary Review Application* is an attached document.

PROJECT ANALYSIS

Comment #1: Upon additional investigation by the Planning Department and information provided by the project sponsor, the subject lot cannot be considered a corner lot and therefore the required rear yard depth is determined by the depth of the main rear wall of the adjacent building to the north. The required rear yard for the project is approximately 22 feet deep as measured from the rear property line. As the project encroaches 10 feet into the required rear yard, the project sponsor is requesting a rear yard variance, Case No. 2013.0771V, which will be considered by the Zoning Administrator following the Planning Commission's consideration of the DR request.

Comment #2: The Planning Code does not protect public views over private property. The protection of views as referenced in the General Plan refers to public view corridors along public rights-of-way. The proposed form and massing of the project is consistent with the visual form and character of existing surrounding development of the immediate neighborhood.

Comment #3: The siting and arrangement of structures at the proposed project would not create an exceptional decrease in privacy. Due to the steep downhill topography of the subject lot, the views from the rear wall of the project would look out and over the residential buildings that face onto Clayton Street. The project is within the acceptable privacy tolerances to be expected when living in a dense urban environment.

Comment #4: While the lot is substandard in size, the proposed residential building is of a size and height that is comparable to other existing residential buildings in the immediate vicinity. The proposed building is in keeping with the existing neighborhood patterns created by the steep topography in the neighborhood.

ENVIRONMENTAL REVIEW

Per Case No. 20123.0771E, the Department has determined that the proposed project is exempt from environmental review, pursuant to CEQA Guideline Section 15303(a).

RESIDENTIAL DESIGN TEAM (RDT) REVIEW

The RDT did not find the project or the DR concerns to rise to the level of exceptional or extraordinary circumstances as they relate to the project. While it is recognized that the project proposes a tall rear façade, the proposal is not extraordinary due to the established pattern of tall rear facades on the subject block. The RDT did request a revision to the proposed window at the second floor at the front façade to create better glazing proportions that are in keeping with neighborhood window patterns. The proposed window at the front facade has been revised to satisfactorily address RDT's comments.

Under the Commission's pending DR Reform Legislation, this project <u>would</u> be referred to the Commission, as this project involves new construction on a vacant lot.

BASIS FOR RECOMMENDATION

The project does not create exceptional or extraordinary circumstances.

- The scale and massing is appropriate and in keeping with the existing neighborhood character and patterns.
- The project proposes appropriate infill of a vacant lot.
- The project would add one dwelling unit to the City's housing stock.

RECOMMENDATION:

Do not take DR and approve the project as proposed.

Attachments:

Parcel Map Sanborn Map Aerial Photographs Zoning Map 311 Notice DR Application Reduced Plans

Design Review Checklist

NEIGHBORHOOD CHARACTER (PAGES 7-10)

QUESTION		
The visual character is: (check one)		
Defined		
Mixed	X	

SITE DESIGN (PAGES 11 - 21)

QUESTION	YES	NO	N/A
Topography (page 11)			
Does the building respect the topography of the site and the surrounding area?	X		
Is the building placed on its site so it responds to its position on the block and to	X		
the placement of surrounding buildings?			
Front Setback (pages 12 - 15)			
Does the front setback provide a pedestrian scale and enhance the street?	X		
In areas with varied front setbacks, is the building designed to act as transition	X		
between adjacent buildings and to unify the overall streetscape?			
Does the building provide landscaping in the front setback?		X	
Side Spacing (page 15)			
Does the building respect the existing pattern of side spacing?	X		
Rear Yard (pages 16 - 17)			
Is the building articulated to minimize impacts on light to adjacent properties?	X		
Is the building articulated to minimize impacts on privacy to adjacent properties?	X		
Views (page 18)			
Does the project protect major public views from public spaces?	X		
Special Building Locations (pages 19 - 21)			
Is greater visual emphasis provided for corner buildings?	X		
Is the building facade designed to enhance and complement adjacent public			X
spaces?			λ
Is the building articulated to minimize impacts on light to adjacent cottages?			X

BUILDING SCALE AND FORM (PAGES 23 - 30)

QUESTION	YES	NO	N/A
Building Scale (pages 23 - 27)			
Is the building's height and depth compatible with the existing building scale at the street?	X		
Is the building's height and depth compatible with the existing building scale at the mid-block open space?	X		
Building Form (pages 28 - 30)			

Is the building's form compatible with that of surrounding buildings?	X	
Is the building's facade width compatible with those found on surrounding buildings?	X	
Are the building's proportions compatible with those found on surrounding buildings?	X	
Is the building's roofline compatible with those found on surrounding buildings?	X	

ARCHITECTURAL FEATURES (PAGES 31 - 41)

QUESTION	YES	NO	N/A
Building Entrances (pages 31 - 33)			
Does the building entrance enhance the connection between the public realm of the street and sidewalk and the private realm of the building?	x		
Does the location of the building entrance respect the existing pattern of building entrances?	X		
Is the building's front porch compatible with existing porches of surrounding buildings?	x		
Are utility panels located so they are not visible on the front building wall or on the sidewalk?	x		
Bay Windows (page 34)			
Are the length, height and type of bay windows compatible with those found on surrounding buildings?			x
Garages (pages 34 - 37)			
Is the garage structure detailed to create a visually interesting street frontage?	X		
Are the design and placement of the garage entrance and door compatible with the building and the surrounding area?	x		
Is the width of the garage entrance minimized?	X		
Is the placement of the curb cut coordinated to maximize on-street parking?	X		
Rooftop Architectural Features (pages 38 - 41)			
Is the stair penthouse designed to minimize its visibility from the street?			X
Are the parapets compatible with the overall building proportions and other building elements?	x		
Are the dormers compatible with the architectural character of surrounding buildings?			X
Are the windscreens designed to minimize impacts on the building's design and on light to adjacent buildings?			x

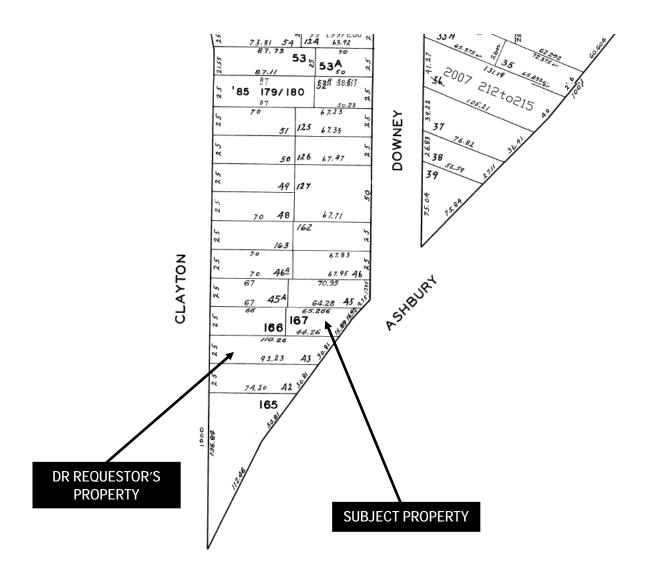
BUILDING DETAILS (PAGES 43 - 48)

QUESTION		NO	N/A
Architectural Details (pages 43 - 44)			
Are the placement and scale of architectural details compatible with the building	v		
and the surrounding area?	^		

Windows (pages 44 - 46)		
Do the windows contribute to the architectural character of the building and the	x	
neighborhood?	^	
Are the proportion and size of the windows related to that of existing buildings in	x	
the neighborhood?	^	
Are the window features designed to be compatible with the building's	x	
architectural character, as well as other buildings in the neighborhood?	^	
Are the window materials compatible with those found on surrounding buildings,		
especially on facades visible from the street?	X	
Exterior Materials (pages 47 - 48)		
Are the type, finish and quality of the building's materials compatible with those	x	
used in the surrounding area?	•	
Are the building's exposed walls covered and finished with quality materials that	x	
are compatible with the front facade and adjacent buildings?	X	
Are the building's materials properly detailed and appropriately applied?	X	

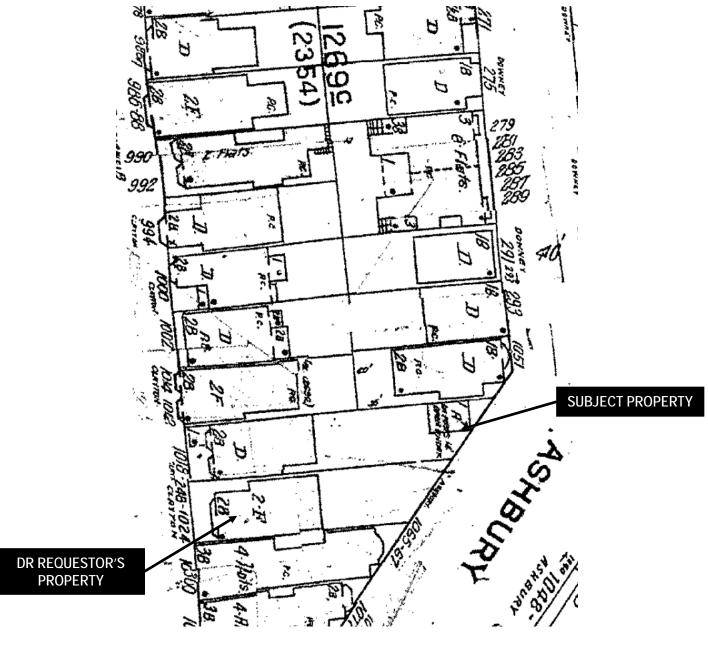
 $G: \\ \ Documents \\ \ 2013 \\ \ DR \\ \ 2013.0771D - 1055 \\ \ Ashbury \\ \ 2013.0771D - 1055 \\ \ Ashbury - DR \\ \ analysis.docx.doc \\ \ Ashbury - DR \\ \ Ashbury$

Parcel Map





Sanborn Map*



*The Sanborn Maps in San Francisco have not been updated since 1998, and this map may not accurately reflect existing conditions.



Aerial Photo 1

DR REQUESTOR'S PROPERTY



SUBJECT PROPERTY

(1)

Aerial Photo 2

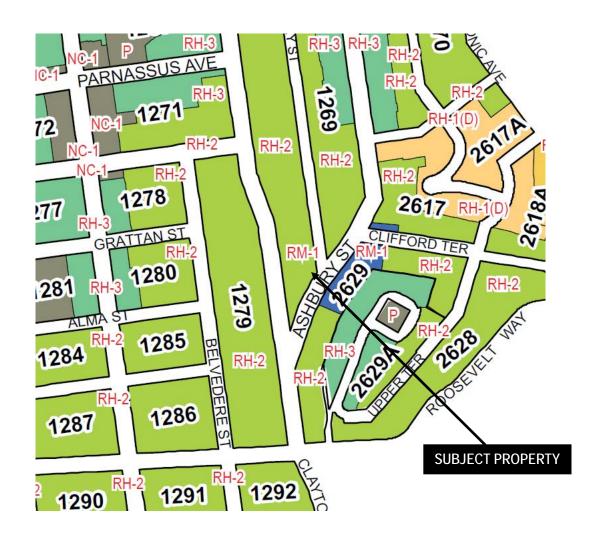




DR REQUESTOR'S PROPERTY



Zoning Map





Discretionary Review Hearing Case Number 2013.0771D 1055 Ashbury Street Hearing Date: August 7, 2014

1650 Mission Street Suite 400 San Francisco. CA 94103

NOTICE OF BUILDING PERMIT APPLICATION (SECTION 311/312)

On **July 31, 2014**, the Applicant named below filed Building Permit Application No. **2013.07.31.3282** with the City and County of San Francisco.

PROP	ERTY INFORMATION	APPL	APPLICANT INFORMATION		
Project Address:	1055 Ashbury Street	Applicant:	Eric Dumican, Architect		
Cross Street(s):	Downey / Clayton Street	Address:	880 Harrison Street, #302		
Block/Lot No.:	1269/167	City, State:	San Francisco, CA 94107		
Zoning District(s):	RH-2 / 40-X	Telephone:	(415) 495-9322		

You are receiving this notice as a property owner or resident within 150 feet of the proposed project. You are not required to take any action. For more information about the proposed project, or to express concerns about the project, please contact the Applicant listed above or the Planner named below as soon as possible. If you believe that there are exceptional or extraordinary circumstances associated with the project, you may request the Planning Commission to use its discretionary powers to review this application at a public hearing. Applications requesting a Discretionary Review hearing must be filed during the 30-day review period, prior to the close of business on the Expiration Date shown below, or the next business day if that date is on a week-end or a legal holiday. If no Requests for Discretionary Review are filed, this project will be approved by the Planning Department after the Expiration Date.

Members of the public are not required to provide personal identifying information when they communicate with the Commission or the Department. All written or oral communications, including submitted personal contact information, may be made available to the public for inspection and copying upon request and may appear on the Department's website or in other public documents.

	PROJECT SCOPE	
☐ Demolition	✓ New Construction	☐ Alteration
☐ Change of Use	☐ Façade Alteration(s)	☐ Front Addition
☐ Rear Addition	☐ Side Addition	☐ Vertical Addition
PROJECT FEATURES	EXISTING	PROPOSED
Building Use	vacant lot	single-family residence
Front Setback	vacant lot	none
Side Setbacks	vacant lot	none
Building Depth	vacant lot	37 feet
Rear Yard	vacant lot	15 feet
Building Height	vacant lot	30 feet
Number of Stories	vacant lot	3
Number of Dwelling Units	vacant lot	1
Number of Parking Spaces	vacant lot	2 (tandem)
	PROJECT DESCRIPTION	

The proposal is for new construction of a three-story, single-family residence on a vacant lot.

The issuance of the building permit by the Department of Building Inspection or the Planning Commission project approval at a discretionary review hearing would constitute as the Approval Action for the project for the purposes of CEQA, pursuant to Section 31.04(h) of the San Francisco Administrative Code.

For more information, please contact Planning Department staff:

Planner: Glenn Cabreros

Telephone: (415) 558-6169

E-mail: glenn.cabreros@sfgov.org

Notice Date: 04/01/2014

Expiration Date: 05/01/2014

中文詢問請電: (415) 575-9010

Para información en Español llamar al: (415) 575-9010

Discretionary Review

1. Owner/Applicant Information DR APPLICANT'S NAME: Francis D Ryan DR APPLICANT'S ADDRESS: ZIP CODE TELEPHONE. 94117 1026 Clayton Street (415)350-4752 PROPERTY OWNER WHO IS DOING THE PROJECT ON WHICH YOU ARE REQUESTING DISCRETIONARY REVIEW NAME Christopher Durkin ADDRESS. ZIP CODE. TELEPHONE 3819 Divisadero Street #3 94123 (415) 407-0486 CONTACT FOR DR APPLICATION: Same as Above ADDRESS: ZIP CODE: TELEPHONE: E-MAIL ADDRESS: fdryan@pacbell.net STREET ADDRESS OF PROJECT: ZIP CODE 1055 Ashbury Street 94117 CROSS STREETS. Clayton / Downey Street ASSESSORS BLOCK/LOT: LOT DIMENSIONS: LOT AREA (SQ FT): HEIGHT/BULK DISTRICT: 44X25X65 1362 approx 40-X 1269 /167 3. Project Description Please check all that apply Change of Use Change of Hours
New Construction
Alterations Demolition Other Additions to Building: Rear 🗌 Front Height Side Yard Garage Present or Previous Use: Six (6) floor Single family dwelling Building Permit Application No. Date Filed: July 31, 2014

4. Actions Prior to a Discretionary Review Request

Prior Action	YES	МО
Have you discussed this project with the permit applicant?	 	
Did you discuss the project with the Planning Department permit review planner?	 	
Did you participate in outside mediation on this case?		X

5. Changes Made to the Project as a Result of Mediation

If you have discussed the project with the applicant, planning staff or gone through mediation, please summarize the result, including any changes there were made to the proposed project. None at this time.								

Discretionary Review Request

In the space below and on separate paper, if necessary, please present facts sufficient to answer each question.

1.	What are the reasons for requesting Discretionary Review? The project meets the minimum standards of the Planning Code. What are the exceptional and extraordinary circumstances that justify Discretionary Review of the project? How does the project conflict with the City's General Plan or the Planning Code's Priority Policies or Residential Design Guidelines? Please be specific and site specific sections of the Residential Design Guidelines.
	See attached "DR REQUESTOR'S CONCERNS"
2.	The Residential Design Guidelines assume some impacts to be reasonable and expected as part of construction. Please explain how this project would cause unreasonable impacts. If you believe your property, the property of others or the neighborhood would be adversely affected, please state who would be affected, and how:
S	ee attached "RESIDENTIAL DESIGN GUIDELINES and UNREASONABLE IMPACTS"
3.	What alternatives or changes to the proposed project, beyond the changes (if any) already made would respond to the exceptional and extraordinary circumstances and reduce the adverse effects noted above in question #1?
	See attached "PROPOSED ALTERNATIVES"

Applicant's Affidavit

Under penalty of perjury the following declarations are made:

- a: The undersigned is the owner or authorized agent of the owner of this property.
- b: The information presented is true and correct to the best of my knowledge.
- c: The other information or applications may be required.

Signature:

Date:

Print name, and indicate whether owner, or authorized agent:

Owner / Authorized Agent (circle one)

Discretionary Review Application Submittal Checklist

Applications submitted to the Planning Department must be accompanied by this checklist and all required materials. The checklist is to be completed and **signed by the applicant or authorized agent.**

REQUIRED MATERIALS (please check correct column)	DR APPLICATION
Application, with all blanks completed	.2
Address labels (original), if applicable	8
Address labels (copy of the above), if applicable	8
Photocopy of this completed application	
Photographs that illustrate your concerns	
Convenant or Deed Restrictions	圃
Check payable to Planning Dept.	Z
Letter of authorization for agent	
Other: Section Plan, Detail drawings (i.e. windows, door entries, trim), Specifications (for cleaning, repair, etc.) and/or Product cut sheets for new elements (i.e. windows, doors)	

NOTES!

Required Material

Optional Material

O Two sets of original labels and one copy of addresses of adjacent property owners and owners of property across street.

MAY 0 1 2014
CITY & COUNTY OF S.F.

For Department Use Only
Application received by Planning Department:

By: M. Corrette

Date: 5././

Discretionary Review Request of Permit No.: 201307313282 for 1055 Ashbury Street
Filed by Owners of 1026 Clavton Street (immediately add)

DR REQUESTOR'S CONCERNS

There are exceptional and extraordinary circumstances that justify Discretionary Review and thus warrant a full analysis:

- a) The project sponsor has misrepresented 1051 Ashbury as a corner lot in order to reduce the rear yard setback requirements for 1055 Ashbury. The DR requestor and another neighbor have provided measurements to challenge the project sponsor and so this matter requires a full analysis. While the DR requestor has received assurance from planning that they are "currently investigating" this investigation has been ongoing for some time without resolution and so a DR is needed.
- b) The Urban Design Element identifies Ashbury Street at the highest ranking of "Excellent" for its quality of views (page I.5.16) and as an area that contribute to San Francisco's visual form and character.
- c) Virtually the entire surrounding community, with the exception of those "bought off", is opposed to the exceptional impact the project has on the character of the neighborhood. (Those "bought off" include the immediately adjacent neighbor to the west who sold the lot to the project sponsor for a valuable consideration and the immediately adjacent neighbor to the north who has received a valuable 3' separation from his property allowing him to retain his property line windows.)
- d) There is exceptional impact on privacy to neighboring interior living spaces as the site has unusual topographical challenges as the grade rapidly slopes downward directly from Ashbury to Clayton, and further, the grade rapidly slopes downward as one heads north on Clayton and is entirely unsuitable for such a major structure.
- e) The lot is substandard in size having previously only being occupied by a garage as shown on the plans. As a result, the project sponsor has resorted to the planning of an excessively tall six (6) floor (including observation deck) "pencil" building on a wholly unsuitable and inadequately sized lot.

Issue #1: 1051 Asbury "fronts on" Ashbury

The determination of whether 1051 Ashbury "fronts on" Ashbury or "fronts on" Downey is in dispute. The project sponsor claims 1051 Ashbury "fronts on" Downey in order to reduce the rear yard set back requirement and hence increase the project size. The DR requestor and another neighbor assert that 1051 Ashbury, with its main entrance on Ashbury and with an Ashbury street address "fronts on" Ashbury and have provided angular measurements of the Downey / Ashbury intersection using a variety of measurement tools and sources to support their assertion and so this matter requires a full analysis.

Issue #2: Expectation of Garage restoration not met

The DR requestor and his surrounding neighbors are concerned that the widespread expectation from the Hill & Co sales listing with its "These properties (1018 Clayton & 1055 Ashbury) are to be sold together, simultaneously, and to one buyer" with the clear implication that the prior existing garage would be rebuilt on 1055 Ashbury and a remodel of 1018 Clayton would be undertaken has not been met (see attachment 1).

Issue #3: Significant loss of light and air with no shadow analysis performed

The DR requestor and his surrounding neighbors are concerned that no shadow analysis has been performed. Given the topographical challenges, causing a significant number of affected dwellings particularly to the west and north, our sense is that a shadow analysis should be required (see attachment 2).

Currently the project sponsor may argue that the height should be referenced to the height above street level on Ashbury. However our sense is that any interpretation needed should be relative to the spirit of "the Sunlight Ordinance" which is clearly to preserve sunlight. Clearly the rear of the proposed building exceeds 40 feet. Significantly aggravating the loss of sunlight there is a major drop in elevation from Ashbury to Clayton which indicates that there will be major shadows cast west onto dwellings on Clayton Street in the morning hours and properties North on Clayton and North on Ashbury in the midday hours and East on Ashbury in the afternoon and evening hours. For example, the skylights and solar panels at 293/295 Downey (circled in red in the Google Earth image below), which is due north of the project, will be particularly affected during the normally most productive times of the day.

My sense here is that the "planning guide" and the "planning code" can, and should, reference different height standards. The concerns planning have already received from neighbors adversely affected by the potential shadow impact clearly illustrate the shadow issue. My neighbors and I agree that any interpretation needed should be relative to the spirit of "the Sunlight Ordinance" which is clearly to preserve sunlight and that a shadow analysis should be required.

The planning code itself appears to allow for multiple heights. In SEC. 102.12 (a) "Where the building steps laterally in relation to a street" seems a bit ambiguous to me. Sewer lines run laterally to the main drain running down the street so I am going to assume that here the building steps laterally in a western direction in relation to Ashbury. So, "separate points shall be taken at the centerline of each building step." There then appears to be a number of "heights" associated with the building as there are separate points associated with each step, with the most western step having six (6) floors (including observation deck) and exceeding 40'.

Issue #4: Lacks respect for the size and character of the Ashbury Heights area

The vast majority of the residents in the immediate area have the opinion that the proposed project at 1055 Ashbury, which proposes to build a six (6) floors (including observation deck) dwelling, as too large and does not respect the size and character of its neighboring buildings.

Issue #5: Elevator extending into the rear yard set back area

The DR requestor is concerned that his objection to the extension into the rear yard set back area of an elevator has not been registered. His best understanding is that an elevator might only be allowed for medically compelling reasons which do not apply here as the young and apparently perfectly healthy project sponsor is claiming to be building a personal residence.

Issue #6: Section 311 notification date error

The DR requestor is concerned that the Section 311 notification was posted on the property with a clearly erroneous date of July 31, 2014 as the applicants date for the filing of the building permit application number 201307313282.

RESIDENTIAL DESIGN GUIDELINES and UNREASONABLE IMPACTS

Impact #1: Project is at variance with the Defined Visual Character of the Neighborhood
The DR requestor and his neighbors are concerned that the Project is at variance with the Defined
Visual Character of the Neighborhood. Attachment 3 illustrates the defined visual character of
the neighborhood from the south on Ashbury. Attachment 4 is a rough sketch to illustrate the
unreasonable impact to the defined visual character of the neighborhood from the south on
Ashbury.

Attachment 5 illustrates the defined visual character of the neighborhood from the north on Ashbury. Attachment 6 is a rough sketch to illustrate the unreasonable impact to the defined visual character of the neighborhood from the north on Ashbury.

Attachment 7 illustrates the defined visual character of the neighborhood from the west (Clayton direction). Attachment 8 is a rough sketch to illustrate the unreasonable impact to the defined visual character of the neighborhood from the west (Clayton direction).

Impact #2: Unusual impact on privacy to neighboring interior living spaces

The six (6) floors (including observation deck) facing west coupled with the fact that the site has exceptional topographical challenges as the grade rapidly slopes downward directly from Ashbury to Clayton and further the grade rapidly slopes downward as one heads north on Clayton means that there will be unusual impact on privacy to neighboring interior living spaces. For example, bedrooms are common on the east side of Clayton buildings and will be directly impacted (example in attachment 2).

Impact #3: Creates a "walled in effect"

The DR requestor is concerned that the project does not meet the Residential Design Guidelines in that the proposed project is not articulated to minimize light impacts to the DR requestor's rear yard and creates a "walled in effect".

PROPOSED ALTERNATIVES

Alternative #1: Reduce size and alter design to match neighborhood character

Using the Residential Design Guidelines, The Urban Design Element and the planning code as a base the DR requestor and his neighbors propose that the project sponsor reduce the size and alter the design to match neighborhood character.

Alternative #2: Execute to Hill & Co Requirement

Since the Hill & Co sales listing is still active it appears possible to execute to Hill & Co requirement to wit "These properties (1018 Clayton & 1055 Ashbury) are to be sold together,

simultaneously, and to one buyer". The prior existing garage could then be rebuilt on 1055 Ashbury and a remodel of 1018 Clayton could be undertaken. This might be the most expedient and least costly of all approaches since 1018 Clayton is already habitable and neighborhood opposition would likely be hugely reduced if not eliminated entirely.

The prior existing garage could be rebuilt at a fraction of the cost of the proposed project which is likely to be hugely expensive given the massive excavation involved and commensurate underpinning and engineering challenges. In addition, flooding has occurred in the past in the basement of 1018 Clayton Street which is significantly lower and immediately to the west. My understanding is that the street sewer line on Ashbury is also significantly higher than the bottom level of the project therefore requiring an expensive pumping mechanism which would undoubtedly fail in the case of a major fire, flood or earthquake. Using sewer access to Clayton would result in immediate enormous cost savings. Given the depth of the proposed project there will be undoubtedly be a huge cost for protection of the adjacent structures (my Garage on Ashbury and the immediately adjacent Strauss family 1051 Ashbury residence) which could be obviated by following this alternative.

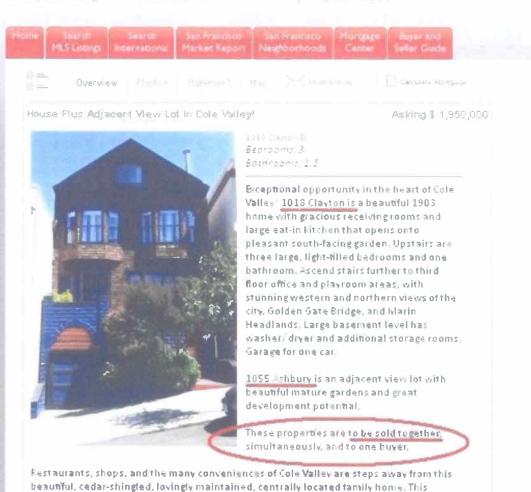


Life us on facebook 📅 💮



The City Best, serging San Francisco strice 1956.

(415) 921-6000



opportunity is a rare find in a coveted San Francisco neighborhood.




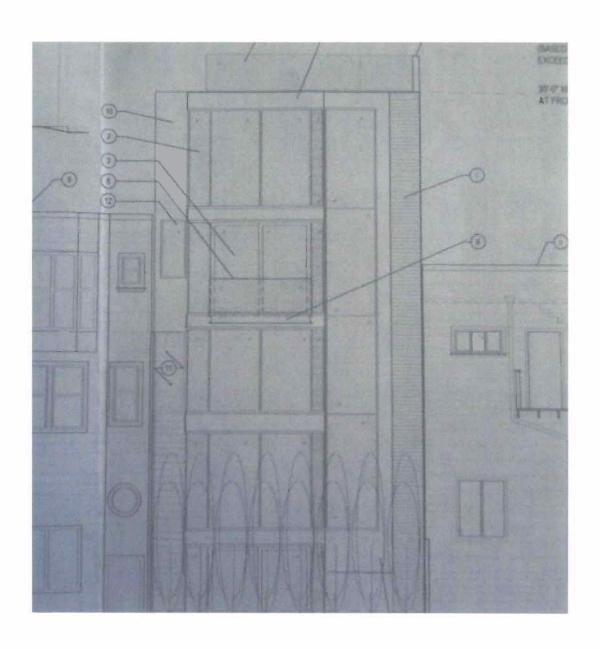












INTRODUCTION

This submittal includes survey information from planning which was not available at the time of the original DR submission, requests for responses to items directed by planning to be presented as part of this submittal such as no response on the lot line demarcation, significant issues with loss of light and air, no shadow analysis, a proposed elevator extending into the rear yard setback, property line windows, and other additional concern items.

In this submittal we pay particular attention to the recent survey information from planning which supports our postulation that the developer falsified information in his application. Therefore we ask that the Planning commission denies the permit and refuses any variance.

Specifically the developer falsified key angle measurements at the intersection of Downey and Ashbury in order to avoid a variance hearing. The angle at the intersection of Downey and Ashbury is key, as it determines whether 1051 Ashbury is a corner lot as defined in the Planning Code, which in turn determines the rear yard setback for the proposed building at 1055 Ashbury.

DEVELOPER FALSIFICATION OF KEY ANGLE MEASUREMENTS

In July of last year the ZA (Zoning Administrator) gave a clear warning with his verbatim "They (the developer) may have an argument if this lot is a corner lot at as defined in the Planning Code. To be a corner lot, the angle of the intersection between Ashbury and Downey cannot exceed 135 degrees (it looks close). If it exceeds 135 degrees, then it is not a corner lot and the property on Downey Street would be used to determine the rear yard requirement" (see attached ZA email of Monday, July 15, 2013).

The developer then provided angle measurement sketches which purportedly demonstrated that the angle was less than 135 degrees, variously reporting 120 and 129 degrees.

However, in May of this year Mr. Glenn Cabreros, the planner for this project, revealed that the angle actually exceeded the 135 degrees with his verbatim "The survey depicts that the angle of intersection is greater than 135 degrees. Thus, the adjacent property cannot be considered a corner lot per our interpretation from last summer. Per the survey date (June 2013) this information was not disclosed to the Department at the time we were reviewing the adjacent conditions" (see attached Planner email of Wednesday, May 14, 2014).

Our opinion is that the Planning commission has a major opportunity, by denying the variance request, to send a clear message to the developer community that it will not tolerate developer cheating. Our opinion is that the developer, as a professional developer and construction engineer and having "flipped" numerous projects, deliberately cheated in his presentation to planning and is therefore completely undeserving of any variance.

SIGNIFICANT LIGHT AND AIR IMPACT BY BULK AND 23' STREET DROP

There is a significant 23' elevation drop from Ashbury Street to Clayton Street which means the proposed five (5) floors at the rear of the proposed building, six (6) floors if the observation deck is included, will have a huge impact on Clayton Street light and air.

The Zoning Administrator in his written letter of determination response of May 18, 2005 denied the request by the neighbor to the immediate South of the proposed building, to add just one additional floor above an existing garage at 1057 Ashbury Street, for a total of two floors. Therefore it seems grossly inequitable that the developer should be allowed three floors (four floors if the observation deck shown in his plans are included) above street level. In addition, for 1057 Ashbury Street, in 2006.0508V while a variance was granted to construct a new exterior stairway to the garage roof, and a new firewall/parapet on the north side of the garage roof to facilitate a rooftop deck for recreational and maintenance purposes it was specifically noted that "any further physical expansion, even within the buildable area, shall be reviewed by the Zoning Administrator to determine if the expansion is compatible with existing neighborhood character and scale, and that there is no significant impact upon the light or air or an extraordinary impact, the Zoning Administrator shall require either notice to adjacent and/or affected property owners or a new variance application be sought and justified".

Clearly the currently proposed development with its three floors (four floors if the observation deck shown is his plans are included) above street level will have a hugely negative impact on light and air and an extraordinary negative impact on the environment.

DEVELOPER KNOWINGLY CIRCUMVENTED SELLERS REQUIREMENT

Our opinion is that the Planning commission should refuse the Variance and should take the DR because the developer knowingly bought a very small lot entirely unsuitable for the bulk and scale of his proposed development. In seeking a variance today the developer is addressing a lot size restriction entirely of his own making.

The sellers were very clear in their selling instructions publishing verbatim "These properties (1018 Clayton Street & 1055 Ashbury) are to be sold together, simultaneously, and to one buyer" (see attached Hill & Co real estate listing).

Historically the rear of the property was occupied solely by a garage. The developer has repeatedly rejected suggestions that he complete the purchase as originally listed and rebuild the garage on Ashbury. Our sense is that the costs associated with the complex engineering challenges associated with building on Ashbury and its tiny lot size may well exceed the relatively modest costs of an acquisition and remodel of 1018 Clayton retaining the beautiful and mature garden that currently exists on the rear lot.

MISSING PLANNING RESPONSES

Planning has advised that a number of DR requestor request items to which planning has provided no response be incorporated into this submittal verbatim "For the remainder of your concerns, you may fold into a submittal that you may provide to the Planning Commission for their consideration at the time of the Discretionary Review hearing" (refer Glenn Cabreros planner email dated 29th May 2014). The DR requestor has sought a formal planning response to the following items (titles are identical to the email titles):

- 1) 1055 Ashbury PAN 201307313282 Elevator and Deck objection
- 2) 1055 Ashbury PAN 201307313282 Objection to South facing property line window
- 3) 1055 Ashbury PAN 201307313282 Street Metal survey marker does not match South Property Limit
- 4) RE: 1055 Ashbury PAN 201307313282 Shadow Analysis

DISCRETIONARY CONSIDERATION OF DEVELOPER THREATS

There's one other issue I want to mention. I understand it has no effect on your determination but if we remain silent on issues such as this, then developers are encouraged to use such tactics over and over again, to the detriment of long-term residents on our street. We are shocked that the project sponsor, Mr. Christopher Durkin, has repeatedly threatened the DR sponsor, Mr. David Ryan, with a promise to file Department of Building inspection complaints against him if he proceeds with filing a DR request. We are attaching two transcripts of such conversations to help illustrate the nature of these calls and can provide voicemail recordings on request:

- 1) Transcript of 20140331 Durkin / Ryan conversation
- 2) Transcript of 20140424 Durkin to Ryan voicemail

CONCLUSION

Because the developer has falsified information in his application we ask that the Planning commission denies the permit and refuses any variance. Specifically the developer falsified key angle measurements at the intersection of Downey and Ashbury which, through the planning code, determines the rear yard setback for the proposed building at 1055 Ashbury. Denying this permit would be in line with the precedents set in prior falsification cases where permits have been either revoked or denied.

Our opinion is that the project sponsor, as a professional developer and construction engineer and having "flipped" numerous projects, knowingly and deliberately falsified his application to planning and has engaged in most unethical threatening behavior and is therefore completely undeserving of any variance and should be denied the permit.

Submittal to 2013.0771D Permit No.: 201307313282 for 1055 Ashbury Street Submitted by Owners of 1026 Clayton Street (property immediately to South)

DEVELOPER FALSIFICATION OF KEY ANGLE MEASUREMENTS

Submitted by Owners of 1026 Clayton Street (property immediately to South)

11/20/13

Gmail - Re: 1055 Ashbury Street - Req. Rear Yand, Sec. 134(c)(4)(B)

From: Sanchez, Scott Sent: Monday, July 15, 2013 4:08 PM To: Oropeza, Edgar Subject: Re: 1055 Ashbury Street - Req. Rear Yard, Sec. 134(c)(4)(B)

Thanks, Edgar. This is an interesting one. I understand their argument that the adjacent property at 1051 Ashbury Street "fronts" on Downey Street, but the pattern of develop reads as if all lots were developed with the same frontage. As such, I would be concerned with any development proposal that would not respect this pattern of development. They may have an argument if this lot is a corner lot at as defined in the Planning Code (see below). To be a corner lot, the angle of the intersection between Ashbury and Downey cannot exceed 135 degrees (it looks close). If it exceeds 135 degrees, then it is not a corner lot and the property on Downey Street would be used to determine the rear yard requirement.

SEC. 102.15. LOT, CORNER.

A lot bounded on two or more adjoining sides by streets that intersect adjacent to such lot, provided that the angle of intersection of such streets along such lot does not exceed 135 degrees. For the purposes of this Code, no comer lot shall be considered wider or deeper than 125 feet, and the remainder of any lot involved shall be considered to be an interior lot. Whenever a comer lot is resubdivided, only that portion which thereafter is bounded on adjoining sides by streets as herein described shall be a corner lot. Thanks!


Cheers, Scott F. Sanchez Zoning Administrator San Francisco Planning Department 1650 Mission Street, Suite 400 San Francisco, CA 94103

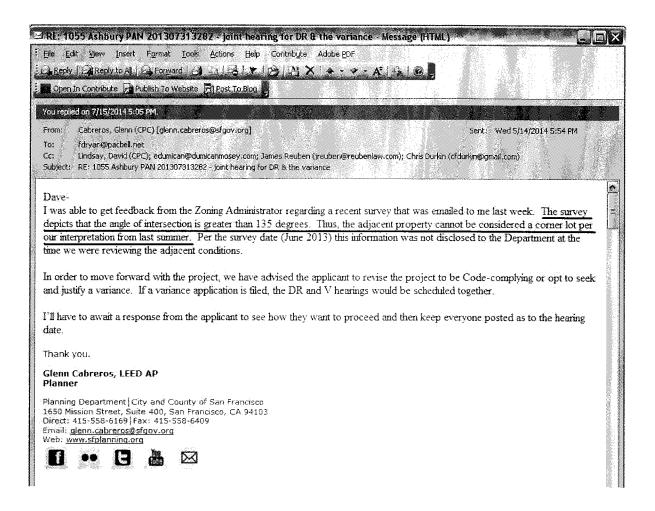
Tel: 415.558.6350 Fax: 415.558.6409

E-mail: scott.sanchez@sfgov.org Webpage: http://www.sfplanning.org/

Planning Information Center (PIC): 415.558.6378

Property Information Map (PIM): http://propertymap.sfplanning.org/





Submittal to 2013.0771D Permit No.: 201307313282 for 1055 Ashbury Street Submitted by Owners of 1026 Clayton Street (property immediately to South)

MISSING PLANNING RESPONSES

Submitted by Owners of 1026 Clayton Street (property immediately to South)


abreros, Glenn (CPC)"

"Lindsay, David (CPC)" 1055 Ashbury PAN 201307313282 - Street Metal survey marker does not match South Property Limit

Monday, April 28, 2014 6:54:00 AM

Glenn,

There are three small round metal disks driven into the sidewalk along Ashbury Street beside the metal fence of the property. My understanding is that these three round metal disks are survey markers to delineate the property limits. However, the southern property line of the plans seems to be south of the most southern of the three metal disks. The image below shows the most southern of the three metal disks and its relation to the southern anchor of the metal fence. If my assumptions are correct then I object to any southern extension of the project beyond this apparent southern limit.



Please advise

(Francis) Dave Ryan (415)350-4752 Mobile 1026 Clayton Street San Francisco CA 94117

Submitted by Owners of 1026 Clayton Street (property immediately to South)

From:

Daver

To:

"Cabreros, Glenn (CPC)"

Cc: Subject: "Lindsay, David (CPC)"

1055 Ashbury PAN 201307313282 - Elevator and Deck objection

Date:

Wednesday, April 09, 2014 8:13:00 AM

Glenn,

I object to both the Elevator and Deck both shown extending into the rear yard area on the project plans. Please ask the developer to remove.

Feel free to call me on my mobile to discuss if you wish,

(Francis) Dave Ryan (415)350-4752 Mobile 1026 Clayton Street San Francisco CA 94117

Submitted by Owners of 1026 Clayton Street (property immediately to South)

From:

Daver

To:

"Cabreros, Glenn (CPC)"

Cc:

"Lindsay, David (CPC)"

Subject:

1055 Ashbury PAN 201307313282 - Objection to South facing property line window

Date:

Monday, April 28, 2014 6:55:00 AM

Glenn,

Please ask the property developer to remove all South facing property line windows from the plans

(Francis) Dave Ryan (415)350-4752 Mobile 1026 Clayton Street San Francisco CA 94117

Submitted by Owners of 1026 Clayton Street (property immediately to South)

From:

Daver

To:

"Lindsay, David (CPC)"; "Cabreros, Glenn (CPC)"

Subject:

RE: 1055 Ashbury PAN 201307313282 - Shadow Analysis?

Date:

Monday, April 28, 2014 6:54:00 AM

David,

My sense here is that the "planning guide" and the "planning code" can, and should, reference different height standards. The concerns you (& Glenn) have received from neighbors adversely affected by the potential shadow impact clearly illustrate the shadow issue. My neighbors and I agree that any interpretation needed should be relative to the spirit of "the Sunlight Ordinance" which is clearly to preserve sunlight and that a shadow analysis should be required.

The planning code itself appears to allow for multiple heights. In SEC. 102.12 (a) "Where the building steps laterally in relation to a street" seems a bit ambiguous to me. Sewer lines run laterally to the main drain running down the street so I am going to assume that here the building steps laterally in a western direction in relation to Ashbury. So, "separate points shall be taken at the centerline of each building step." There then appears to be a number of "heights" associated with the building as there are separate points associated with each step, with the most western step having 6 floors (including observation deck) and exceeding 40'.

Thank you for the links

(Francis) Dave Ryan (415)350-4752 Mobile 1026 Clayton Street San Francisco CA 94117

From: Lindsay, David (CPC) [mailto:david.lindsay@sfgov.org]

Sent: Friday, April 25, 2014 1:47 PM

To: fdryan@pacbell.net; Cabreros, Glenn (CPC)

Subject: RE: 1055 Ashbury PAN 201307313282 - Shadow Analysis?

Submitted by Owners of 1026 Clayton Street (property immediately to South)

http://www.amlegal.com/nxt/gateway.dll?

f=jumplink\$jumplink_x=Advanced\$jumplink_vpc=first\$jumplink_xsl=querylink.xsl\$jumplink_sel=title;path;content-type;home-title;item-bookmark\$jumplink_d=california(planning)\$jumplink_q=[field folio-destination-name:'102.12']\$jumplink_md=target-id=JD_102.12

http://www.amlegal.com/nxt/gateway.dll?

f=jumplink\$jumplink_x=Advanced\$jumplink_vpc=first\$jumplink_xsl=querylink.xsl\$jumplink_sel=title;path;content-type;home-title;item-bookmark\$jumplink_d=california(planning)\$jumplink_q=[field folio-destination-name:'260']\$jumplink_md=target-id=JD_260

David Lindsay Senior Planner, Northwest Quadrant, Current Planning

Planning Department City and County of San Francisco 1650 Mission Street, Suite 400, San Francisco, CA 94103

Direct: 415.558.6393 Fax: 415.558.6409

Email: david.lindsay@sfgov.org Web: www.sfplanning.org











From: Daver [mailto:fdryan@pacbell.net] Sent: Friday, April 25, 2014 1:39 PM

To: Lindsay, David (CPC); Cabreros, Glenn (CPC)

Subject: RE: 1055 Ashbury PAN 201307313282 - Shadow Analysis?

Do you have anything to support your interpretation of the planning guide's "roof height above 40 feet" as "project's height, as measured per the Planning Code"?

Submittal to 2013.0771D Permit No.: 201307313282 for 1055 Ashbury Street Submitted by Owners of 1026 Clayton Street (property immediately to South)

TRANSCRIPTS OF DURKIN / RYAN VOICEMAILS

Transcript Durkin Ryan phone call 20140331

The following is a partial transcript of a phone conversation of approximately 16 minutes between Mr. Francis D. Ryan owner of 1026 Clayton and Mr. Christopher Durkin owner of the vacant lot commonly known as 1055 Ashbury Street. Mr. Durkin has filed plans to build on the lot and San Francisco planning has assigned permit application number 201307313282 to the plans. Mr. Ryan has objected to the depth of the proposed building. Mr. Ryan initiated the call to Mr. Durkin at approximately 12:24PM on 31st March 2014:

Mr. Ryan: Hello Chris

Mr. Durkin: Hello Dave, how are you.

Mr. Ryan: I am returning your call from last week.

Mr. Durkin: Yes, I just wanted to make one thing very clear to you Dave.

Mr. Ryan: What is that Chris.

Mr. Durkin: If you file a DR** then I will file a complaint against your illegal garage deck.

Mr. Ryan: As I already explained to you last year Chris, there is nothing illegal about my garage deck. And, as I already explained to you last year all work done on my garage was done with permits. What do you mean by DR**.

Mr. Durkin: You know very well what a DR** is Dave. Not only will I file a complaint against your illegal garage deck but I will seek an order in Superior Court to stop you using your garage deck. I want you to tell all your neighbors what a nice guy I am. In fact, if anyone files a DR** against me I will file a complaint against your illegal garage deck AND I will seek an order in Superior Court to stop you using your garage deck.

Mr. Ryan: Again I have no illegal garage deck and it makes no sense for you to do these things as it will look very bad for you at any Discretionary review or any variance hearing.

Mr. Durkin: I will not file a complaint or get a court order until after my building is completed.

Mr. Ryan: You are threatening me!

Mr. Durkin: I am not threatening you Dave. I am simply telling you what is going to happen if you file a DR**.

Submitted by Owners of 1026 Clayton Street (property immediately to South)

Mr. Ryan: All semantics aside you are absolutely threatening me! Surely you are concerned about what the neighbors will think of someone acting in such a way? You can hardly be planning on actually living in the neighborhood.

Mr. Durkin: I hope I have been very clear. That is all I wanted to tell you.

Mr. Ryan: Yes, I understand what you are promising to do.

Conversation ends.

DR**: Discretionary review

Transcript Durkin to Ryan voicemail 20140424

The following is a transcript of a voicemail of approximately 30 seconds left on Mr. Francis D. Ryan's phone (owner of 1026 Clayton) by Mr. Christopher Durkin owner of the vacant lot commonly known as 1055 Ashbury Street. Mr. Durkin has filed plans to build on the lot and San Francisco planning has assigned permit application number 201307313282 to the plans:

Mr. Durkin: "Dave, hi how are you Chris Durkin here, looks like you have been in contact with my planner and I guess I did not make myself clear in our prior conversation so, ah, if you want to keep your illegal roof deck I suggest you give me a call back as soon as possible – if I do not hear from you in the next couple of days I will look into your roof deck issue as I am tired of the nonsense, Dave, so you know my number so look forward to hearing from you, bye."

Durkin Residence, 1055 Ashbury Street – Discretionary Review Response

To: Planning Commission

From: Project Sponsor, Christopher Durkin

Hearing Date: 7 August 2014

Important Note:

In complete disregard for the integrity of the Discretionary Review process, the DR requestor's (Dave Ryan, 1026 Clayton Street) application contains inaccurate and misleading information. In five (5) instances (application cover page, Concern "e", Issue #3, Issue #4, Impact #2) in the DR requestor's application, the project is referenced incorrectly as six (6) floors; to be clear, the project complies with the height limit and is three (3) stories above street level (two (2) stories, over a garage). This is very clearly stated on the 311 Neighbor Notification poster and mailer prepared by the Planning Department.

Additionally, in eight (8) instances (Concern "c", Issue #2, Issue #3, Issue #3, Issue #4, Impact #1, Alternative #1,) in the DR requestor's application, the DR requestor hyperbolically states "he and his neighbors"-, "almost the entire surrounding community"-, and "vast majority of residents in the immediate area" share the DR requestor's stated concerns. To be clear, only one (1) DR request has been filed and it has been filed by Mr. Ryan alone. Other than Mr. Ryan's concerns, no neighbors raised concerns at the Community Outreach Meeting, and no concerns by additional neighbors were raised during the 311 Neighbor Notification period, with one exception: a request for a clarification by Kirk Scott (293 Downey Street) as to the establishment of the required rear-yard of the proposed project- this has since been clarified and resolved. Contrary to Mr. Ryan's assertions, we have received six (6) letters stating support of the project as proposed, including the two adjacent neighbor's directly to the north and directly to the west. The owner of 1018 Clayton Street (adjacent west) has written a letter of support of the project dated 20 June 2013, and the owner of 1051 Ashbury (adjacent north) has written a letter of support of the project dated 30 June 2013.

Mr. Ryan's repeated mistakes and exaggerations call into question the validity of the entirety of his presentation.

Preface:

The proposed project is a reasonably-scaled and well-designed home for our young family; to raise our young son, and daughter, and to care for our aging parents. Most young families opt to leave the City due to the lack of affordable housing and an unreasonably long and expensive approvals process. Instead, our family, with the help of the project architect, had the vision and patience to create a suitable home on an underutilized lot. This is a challenge that the vast majority of people would never undertake.

The DR request is nothing more than an abuse of the city approval process. The DR Requestor's is interested only in the view from his roof deck on top of his garage, but private views are not protected under controlling law. Furthermore, based on extensive research of building department records, we know the DR requestor has a long history of blatantly ignoring building codes and planning policies. There were multiple Notices of Violation issued by DBI on his property spanning several years. There is no building department record of a building permit for the roof deck built by the DR requestor. The underlying basis of the DR request is to protect a view from a deck that was constructed without permits. I do not believe the DR Requestor should have the right to delay approvals for many months without meeting a minimum threshold for exception and extraordinary circumstances. He can't be bothered to obtain proper permits, coupled with a history of total disregard for planning and building department codes related to construction on his property. The DR Requestor's concerns are unfounded and-, do not identify any real impacts to his project.

1. Given the concerns of the DR requestor and other concerned parties, why do you feel your proposed project should be approved?

Discretionary Review is intended to be used only when <u>exceptional and extraordinary circumstances</u> are associated with a proposed project. In submitting the application, the DR requestor bears the burden to demonstrate exceptional and extraordinary circumstance, as well as, demonstrating why the Planning Commission should exercise control over, deny, or modify the proposed project. Mr. Ryan's Discretionary Review application fails to meet the base requirements of Discretionary Review by any measure.

Previous to the filing of the Discretionary Review, the DR requestor communicated that he cannot be expected to absorb any loss of value and loss of views from his roof deck. These are Mr. Ryan's real concerns. They do not merit Discretionary Review.

The following addresses the concerns raised in the DR requestor directly, and one-by-one.

a.) Concern over "corner lot interpretation and definition relative to 1051 Ashbury Street & 1055 Ashbury Street"

Response: The 1055 Ashbury Street lot has been determined not to be a corner lot based on a 135 degrees, 57 minutes angle (greater than 135 degrees) of Ashbury and Downey Street.

b.) Concern over "the Urban Design Element identifying Ashbury Street for excellent views"

Response: The proposed project's design is consistent with the Planning Code & the Residential Design Guidelines; the intent of the views section of the Residential Design Guidelines is to protect major <u>public</u> views from <u>public</u> spaces. The guidelines do not protect private views from private property; views from private buildings and decks are not protected. (see RDG pg. 18 - attached). The proposed project will not impact major public views from any public spaces.

c.) Concerns over "virtually the entire surrounding community being opposed to the project with the exception to those "bought off" and "impact on privacy to neighboring interior living spaces"

Response: The DR requestor's statement about the surrounding community's concern for the project has been addressed above under "Important Note". Potential impacts to the immediately adjacent neighbors were proactively mitigated early in the design process through careful analysis of: context, streetscape, block pattern, site orientation, topography, and sun path. We gave careful attention to shade and shadow impacts to the living spaces of the adjacent properties to the north and west based on the sun path. Those mitigation measures include a (+/-) 3'-3" side-yard setback to minimize impacts on the property to the north, and a (+/-) 29'-6" separation between the rear wall of the proposed project and the rear wall of the property to the west to minimize impacts on the property to the west. The DR requestor's property, its living spaces, and the rear-yard roof deck will not be impacted in any manner relative to shade/shadow or natural light & air based on the sun path and the fact that the proposed project is located to the north of the DR Requestor's property. The DR requestor's statement that the neighbors were "bought off" is completely untrue, unsupported by any evidence, and inappropriate.

d.) Concern over "the lot being substandard and the proposed building being unsuitable and the lot being inadequate"

Response: The vacant lot is substandard in size, but this is the same as a majority of the lots on this block. And all have been developed. The subject lot has a challenging topography and configuration; because of these site conditions significant time, thought, analysis, and careful consideration has gone into the design of this project. The proposed project is very similar in scope and scale to a project that that was submitted, reviewed and approved by the Planning Department in 1991.

Issue #1: Concern over "whether 1051 Ashbury Street fronts on Ashbury Street or Downey Street"

Response: This issue has no relevance to the DR requestor's assertions concerning the Planning Code and Residential Design Guidelines

Issue #2: Concern over "expectation of garage restoration not met"

Response: The DR requestor's concerns about the marketing of the property by Hill & Co. are irrelevant to Discretionary Review.

Issue #3: Concern over "significant loss of light and air with no shadow analysis performed"

Response: A shadow analysis is required by Planning Code Section 295 for projects that are greater than 40'-0" in height; the proposed project is 30'-0" in height, significantly less than the 40'-0" requirement. The project complies with the Planning Code's height limit. Furthermore, as described above, the project proactively mitigates any potential loss of light and air, and shade/shadow impacts to the immediately adjacent neighbors. The DR requestor's property, its living spaces, and the rearyard roof deck will not be impacted in any manner relative to shade/shadow or natural light and air based on the sun path and orientation of the proposed project.

Issue #4: Concern that project "lacks respect for size and character of the Ashbury Heights area"

Response: The proposed project is significantly smaller in scale and height than all the buildings across the street on the east side of Ashbury Street, which is comprised of minimally articulated buildings that range from 4-to-5 stories in height. The west side of Ashbury Street does <u>not</u> have a defined visual character; it has a mixed visual character consisting of a variety of building scales, forms, heights, and articulation - allowing for greater opportunity to help define a visual context. (see RDG pg. 9-10 & streetscape images on sheets A0.4 & A0.5).

Issue #5: Concern over "elevator extending into rear yard"

Response: The proposed elevator rear wall is in alignment with the rear wall of the existing roof deck over garage structure located in the rear yard of the DR Requestor's property, and is setback from the DR Requestor's side property line (+/-) 3'-0". Consequently, there will be no "walled-in effect" what so ever to DR Requestor's property. Additionally, there will be no shade/shadow or light impacts to the DR requestor's property based on the sun path and fact that the proposed project is located to the north of the DR requestor's property. The DR Requestor's comment about an elevator not being needed for health reasons is, again, completely inappropriate.

Issue #6: Concern over "section 311 notification date error"

Response: The filing date of the 311 Notification/Site Permit application was inadvertently stated to be 31 July 2014, instead of the correct date of 31 July 2013. This error had no impact on public notice.

Impact #1: Concern over "project is at variance with defined visual character of the neighborhood"

Response: The east side of Ashbury Street has a defined visual character of uniform widths, heights, and articulation; but primarily consisting of minimally articulated buildings 4 & 5 stories in height above the street. The west side of Ashbury Street does <u>not</u> have a defined visual character; it has a mixed visual character consisting of a variety of building scales, forms, heights, and articulation - allowing for greater opportunity to help define a visual context. (see attached RDG pg. 9-10 & streetscape images on sheets A0.4 & A0.5). In addition, it is important to note that the DR requestor's two-dimensional "cut and paste" of the project elevations into a three dimensional photograph are inaccurate and misleading distortions.

Impact #2: Concern over "unusual impact on privacy to neighboring interior living spaces"

Response: The proposed project includes a (+/-) 3'-3" side-yard setback resulting in a combined (+/-) 6'-6" side-yard setback to negate privacy impacts on living spaces at the adjacent property to the north, and a (+/-) 29'-6" separation between the rear wall of the proposed project and the rear wall of the property directly to the west to negate privacy impacts to the property to the west. The DR Requestor's rear-yard garage and roof deck structure are located directly adjacent to the south; the privacy of the garage and roof deck are not legitimate concerns; the roof deck is open to the sides and sky, and as such is already not a private space.

Impact #3: Concern that project "creates a walled in effect"

Response: The proposed primary rear wall extends (+/-) 3'-0" less to the rear than the rear wall of the existing roof deck over garage structure located in the rear yard of the DR Requestor's property. Consequently, there will be no "walled in effect" what so ever to the DR Requestor's living spaces, the garage structure or the roof deck. Additionally, there will be no shade/shadow or light impacts to the DR requestor's property based on the sun path and fact that the proposed project is located to the north of the DR requestor's property.

2. What alternatives or changes to the proposed project are you willing to make in order to address the concerns of the DR requestor and other concerned parties?

The proposed project has been conceived through careful analysis, a thoughtful design process, and a proactive community outreach initiative over the past 2 years (we started this project in June of 2012). During that process potential impacts to immediately adjacent neighbors were proactively mitigated through careful analysis of: context, streetscape, block pattern, site orientation, topography, and sun path, as well as-, a series of proactive meetings with neighbors early in the design process. The success of this process is evidenced by the six (6) letters of support of the project as proposed, including the adjacent neighbors directly to the north and directly to the west. Additionally, we have made multiple revisions to the articulation of the front façade and fenestration in response to RDT comments and as such, Staff supports this project as designed. The DR Requestor's Proposed Alternative #1: "reduce size and alter design to match neighborhood character" and Alternate #2: "it appears possible to execute to Hill & Co requirement to wit "These properties (1018 Clayton & 1055 Ashbury) are sold together, simultaneously, and to one buyer "" are excellent examples of a simplistic, unreasonable, one-sided dialogue relative to our project without any regard for the

thoughtful design and neighborhood outreach process of the past 2 years. Point-by-point, the DR Requestor's assertions are neither appropriate nor relevant and as such, the project does not warrant any changes- there is nothing exceptional or extraordinary about this case.

3. If you are not willing to change the proposed project or pursue other alternatives, please state why you feel that your project would not have an adverse effect on the surrounding properties. Please explain your needs for space or other personal requirements that prevent you from making the changes requested by the DR requestor.

As noted above, the proposed project has been conceived through careful analysis, a thoughtful design process, and proactive community outreach. The house as designed is a modest scale with an atypically small floor plate size and building depth (as proposed, the average habitable floor plate size is approximately 700 sq.ft.-, and interior habitable building depth ranges from approximately 28'-0" at the south wall, and 42'-0" at the north wall. Point-by-point, the DR Requestor's assertions are neither appropriate nor relevant- there is nothing exceptional or extraordinary about this case.

The DR Requestor's only real concern in this matter is the private view from his deck; this is clearly communicated in his email on 14 June 2013 to which he attached a photo of this view (see attached Correspondence with DR Requestor). The DR requestor is unwilling to accept that private views are not protected under the Planning Code or Residential Design Guidelines. There will be no impact to the DR Requestor's residence relative to privacy or, light and air. In addition, relative to the rear yard garage and roof deck structure there will be no impact to privacy, no impact to light or air, no impact relative to shade/shadow, and no impact to views east, west, or south.

We respectfully ask that you do NOT take Discretionary Review, and approve the project as submitted with no modifications.


Reference Attachments

WHAT IS THE CHARACTER OF THE NEIGHBORHOOD?

Defined Visual Character

GUIDELINE: In areas with a defined visual character, design buildings to be compatible with the patterns and architectural features of surrounding buildings.

On some block faces, there is a strong visual character defined by buildings with compatible siting, form, proportions, texture and architectural details. On other blocks, building forms and architectural character are more varied, yet the buildings still have a unified character. In these situations, buildings must be designed to be compatible with the scale, patterns and architectural features of surrounding buildings, drawing from elements that are common to the block.



This block face has a strong visual character because of the uniform width and height of the buildings on the block, compatible building details, and consistent placement of features such as entries and bays.



The buildings on this block have a variety of building forms and details, however the overall building scale is uniform, helping to define the block's visual character.

Mixed Visual Character

GUIDELINE: In areas with a mixed visual character, design buildings to help define, unify and contribute positively to the existing visual context.

Some block faces do not have an apparent overriding visual character, or the character may be mixed or changing. When no clear pattern is evident on a block face, a designer has a greater opportunity and responsibility to help define, unify, and contribute positively to the existing visual context. Designs should draw on the best features of surrounding buildings. Existing incompatible or poorly designed buildings on the block face do not free the designer from the obligation to enhance the area through sensitive development.



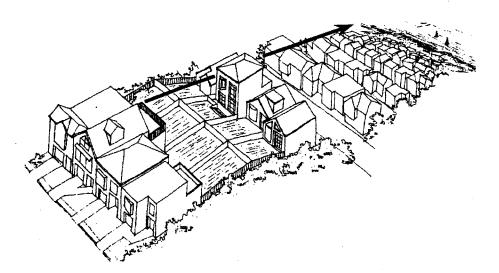
With a variety of building scales, forms and details, this block has a mixed visual character.

VIEWS


GUIDELINE: Protect major public views from public spaces.

The Urban Design Element of the General Plan calls for the protection of major public views in the City, with particular attention to those of open space and water. Protect major views of the City as seen from public spaces such as streets and parks by adjusting the massing of proposed development projects to reduce or eliminate adverse impacts on public view sheds. The General Plan, Planning Code and these Guidelines do not provide for protecting views from private property.

The Urban Design Element identifies streets that are important for their quality of views (page 1.5.16) and identifies outstanding and unique areas that contribute to San Francisco's visual form and character (page 1.5.25).



Views from this private building and deck are not protected.



Views from public areas, such as parks, are protected. The massing of this building impacts the view from the public park.

Correspondence with DR Requestor



MEETING NOTES

Project No.: 13101.00

date

3 June 2013

location

1024 Clayton Street

project

Durkin Residence, 1055 Ashbury Street

subject

Neighbor Review Meeting

attendance

Dave & Christine Ryan - Owner's, 1024 Clayton Street

Chris Durkin – Owner, 1055 Ashbury Street Eric Dumican – Dumican Mosey Architects

CC

Chris Durkin

File

Eric Dumican at DUMICAN MOSEY Architects has prepared the following meeting notes as a record of our meeting with Dave & Christine Ryan on 2 June 2013, for the purpose of reviewing our proposed design for Chris Durkin for a new ground-up single family residence at 1055 Ashbury Street.

The proposed design (Neighborhood Review Set, dated 31 May 2013) was reviewed in detail, sheet-by-sheet. Christine and Dave had a difference of opinion on the proposed project. Christine stated that she was hoping that the view from their roof-top deck above the existing rear-yard garage would be preserved, but also understood that the adjacent property was a very small open lot. She stated that she was ok with the project as proposed. Dave stated that the proposed project would block the view from their roof-top deck above the existing rear-yard garage and that he did not want to see his view blocked. Specifics related to his concern were not discussed at this meeting; however Dave did suggest that possibly Chris could purchase the house abutting this property located at 1018 Clayton Street, renovate that house and build a garage on the open lot to serve the house renovated house at 1018 Clayton Street; very similar to the configuration at his property. Chris stated that this was not a reasonable option.

As the meeting concluded, it was mutually decided to continue more specific discussions in the near future.

Subject: RE: 1055 Ashbury Vacant Lot Proposed Building - Project sponsor claims unaware of abutting neighbors Garage Deck

From: Daver (fdryan@pacbell.net)

To: cfdurkin@gmail.com:

Co: edumican@dumicanmosey.com; lcappelluti@lorberlaw.com;

Date: Friday, June 14, 2013 7:40 AM

Thanks for your call yesterday - let's talk this morning Chris,

Obviously, given your discovery of our garage deck I will want to hear what your take is on addressing the sellers' apparent failure to disclose. Maybe consider reviewing with <u>Lisa</u> who is an apparent expert in the space. As below, our position is that you need to seek recourse directly with those sellers and that we cannot be expected to absorb any associated costs or loss of light, air and view as a consequence. Here is the use the sellers' apparently failed to disclose (which you saw from our deck on 5/18 and 6/2):



Dave (& Christine) Ryan (415) 350-4752 Mobile

1026 Clayton / 1057 Ashbury

From: Eric Dumican [mailto:edumican@dumicanmosey.com]

Sent: Monday, June 10, 2013 10:17 AM

To: fdryan@pacbell.net **Cc:** Chris Durkin

Subject: Re: 1055 Ashbury Vacant Lot Proposed Building - June 18th Meeting Notice

Dave,

Thanks for your email - Chris is actually out of town until Thursday (6/13); although I've copied him on this email. When he's back I'm sure that he & I will meet to discuss your concerns, and one of us will be in touch promptly.

Thank you,

Letters of Support

20 June 2013

San Francisco Planning Department City and County of San Francisco 1650 Mission Street, Suite 400 San Francisco, CA 94103

Subject: 1055 Ashbury Street - Proposed New Single Family House

Dear Planning Department,

The purpose of this letter is to formally voice my support for the proposed new single family house located at 1055 Ashbury Street. I have reviewed the plans created by Dumican Mosey Architects dated May 31, 2013, the architect has done an excellent job and the design is fantastic! I am pleased to see the design proposes excavation as a means to obtain more living space as opposed to extending the height to the 40ft district height limit. I am not concerned about the additional height of the proposed home related to the 1991 variance that was previously approved. I am in full support of his proposed project.

Sincerely,

Sounth A. Derte	
Signature:	
GUNTHER A. DERTZ	6/20/13
(Print) Name	Date:
1018 CHAYTON St. S	F. CA. 94117
Address: 1018 Clayton Street	

Philip & Jeremy Strauss 1051 Ashbury St. San Francisco, CA 94117

30 June 2013

San Francisco Planning Department City and County of San Francisco 1650 Mission Street, Suite 400 San Francisco, CA 94103

Subject: 1055 Ashbury Street - Proposed New Single Family House

Dear Planning Department,

The purpose of this letter is to formally voice my support for the proposed new single family house located at 1055 Ashbury Street, based on the design and drawings created by Dumican Mosey Architects, dated 31 May 2013. I feel that the Owner and Architect have done a very good job of developing a quality design and one that will fit quite well into the neighborhood and takes our adjacent property into consideration.

I would like to comment specifically on some of the elements that I feel are particularly thoughtful: 1) the proposed single-family use, as opposed to a two-unit residence that is allowed by its current zoning, and 2) the proposed side-yard setback adjacent to our property-especially thoughtful given the small site and challenging site constrains.

To reiterate, we are in full support of the proposed project.

Sincerely,

Philip Strauss Jeremy Strauss San Francisco Planning Department City and County of San Francisco 1650 Mission Street, Suite 400 San Francisco, CA 94103

Subject: 1055 Ashbury Street – Proposed New Single Family House

Dear Planning Department,

I would like to formally support the proposed new single family house located at 1055 Ashbury Street. I was particularly impressed by the quality design, wonderful use of materials, and creative use of space delivered by the project sponsor and architect. I feel that the home would be a wonderful addition to the neighborhood as a substantial improvement to our block.

I would like to comment specifically on some of the elements that I feel are particularly thoughtful:

- 1) The project sponsor and architect managed to design a family sized home on a small, underutilized lot.
- The home, which will be place between two existing buildings, will create little to no impact on the neighbors.
- At a time when many families with young children are leaving the City, this home will be occupied by a family.
- 4) Despite the small lot, the project sponsor manages to provide a side-yard to benefit the neighbor.
- 5) In order to minimize the impact on his neighbors, project sponsor proposes to excavate below grade in an attempt to provide his family with their needed living space.
- 6) The home will be well below the district height limit.

I am in full support of the proposed project as proposed.

Sincerely,

in Box	
Signature:	, ()
Ty BASA	7/10/14
(Print) Name:	Date:
116 Ashbury St, SF C	<i>*</i>
Address:	

San Francisco Planning Department City & County of San Francisco 1650 Mission Street, Suite 400 San Francisco, CA 94103

1055 ASHBURY STREET PROPOSAL OF NEW HOUSE

Dear Planning Department:

The purpose of this letter is to voice my support formally for the proposed new single family house located at 1055 Ashbury Street, based on the design and drawings created by Dumican Mosey Architects, dated February 20, 2014. I feel that the owner and architect have developed a quality design that will fit quite well in the neighborhood. The new home will be a major improvement to the existing block face.

Some of the elements that I feel are particularly thoughtful are:

- 1. The proposed single family use for a young family moving to the neighborhood;
- 2. The proposed side yard setback (not required by the planning code in this zoning district) from the adjacent property, especially thoughtful given the small site and challenging site constraints;
- The proposed home will be well below the district height limit. It is very considerate that
 the owner has elected to excavate for additional living space as opposed to building to
 the maximum height permitted.

I am in full support of the proposed project.

Very truly yours,

Phylis Johnson-Silk 139 Downey Street San Francisco, CA 94117 San Francisco Planning Department City and County of San Francisco 1650 Mission Street, Suite 400 San Francisco, CA 94103

Subject: 1055 Ashbury Street - Proposed New Single Family House

Dear Planning Department,

The purpose of this letter is to formally voice my support for the proposed new single family house located at 1055 Ashbury Street, based on the design and drawings created by Dumican Mosey Architects, dated 20 February 2014. I feel that the Owner and Architect have developed a quality design and one that will fit quite well into the neighborhood. The new home will be a major improvement to the existing block face.

I would like to comment specifically on some of the elements that I feel are particularly thoughtful: 1) the proposed single-family use for a young family moving to the neighborhood, 2) the proposed side-yard setback (not required by the planning code in this zoning district) from the adjacent property- especially thoughtful given the small site and challenging site constraints and 3) the proposed home will be well below the district height limit, it's very considerate that the owner has elected to excavate for additional living space as opposed to building to the maximum height permitted.

To reiterate, I am in full support of the proposed project.

Sincerely,

	Jum angelia	
Signature	:	
	Jim Angelus	05/16/2014
(Print) Na	ame:	Date:
	248 Alma Street	
Address:		

San Francisco Planning Department City and County of San Francisco 1650 Mission Street, Suite 400 San Francisco, CA 94103

Subject: 1055 Ashbury Street - Proposed New Single Family House

Dear Planning Department,

The purpose of this letter is to formally voice my support for the proposed new single family house located at 1055 Ashbury Street, based on the design and drawings created by Dumican Mosey Architects, dated 20 February 2014. I feel that the Owner and Architect have developed a quality design and one that will fit quite well into the neighborhood. The new home will be a major improvement to the existing block face.

I would like to comment specifically on some of the elements that I feel are particularly thoughtful: 1) the proposed single-family use for a young family moving to the neighborhood, 2) the proposed side-yard setback (not required by the planning code in this zoning district) from the adjacent property- especially thoughtful given the small site and challenging site constraints and 3) the proposed home will be well below the district height limit, it's very considerate that the owner has elected to excavate for additional living space as opposed to building to the maximum height permitted.

To reiterate, I am in full support of the proposed project.

Sincerely,

Signature:

Stave Chass

(Print) Name:

Date:

PLANNING COMMISSION HEARING SET

01 JULY 2014





CODES

ENERGY STANDARDS

*2010 CALIFORNIA BUILDING CODE (BASED ON THE 2009 INTERNATIONAL BUILDING CODE)

*2010 CALIFORNIA MECHANICAL CODE (BASED ON THE 2009 INTERNATIONAL MECHANICAL CODE) *2010 CALIFORNIA PLUMBING CODE (BASED ON THE 2009 INTERNATIONAL PLUMBING CODE)

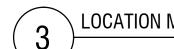
*2010 CALIFORNIA ELECTRIC CODE (BASED ON THE 2008 NATIONAL ELECTRIC CODE)

*2010 CALIFORNIA RESIDENTIAL CODE (BASED ON THE 2009 INTERNATIONAL RESIDENTIAL CODE) *2010 CALIFORNIA FIRE CODE (BASED ON THE 2009 INTERNATIONAL FIRE CODE)

*2010 CALIFORNIA ENERGY CODE *2010 CALIFORNIA GREEN BUILDING STANDARDS CODE - (CALGREEN)

*AND AS AMENDED BY THE CITY OF SAN FRANCISCO AND THE 2008 EDITION OF TITLE-24





PROJECT DATA:

PROJECT ADDRESS: 1055 ASHBURY STREET, SAN FRANCISCO, CA 94117

BLOCK: LOT: LOT AREA: 1351 SF

ZONING: RH-2 (RESIDENTIAL - HOUSE, TWO FAMILY) HEIGHT LIMIT:

TYPE "V-A" (1 HOUR FIRE RATED CONSTRUCTION) - CONSTRUCTION TYPE: - OCCUPANCY: R-3/ U

- NUMBER OF DWELLING UNITS: 1

- NUMBER OF FLOORS: 4 (o/ BASEMENT, PLUS ROOF-TOP DECK) - FULLY SPRINKLERED:

AREA CALCULATIONS:

PROPOSED		
BASEMENT:	(1)	
- HABITABLE AREA:	(+/-)	737 GSF.
FLOOR 1:		
- HABITABLE AREA:	(+/-)	738 GSF.
- MECHANICAL SPACE:	(+/-)	18.2 GSF.
FLOOR 2:		
- HABITABLE AREA:	(+/-)	121 GSF.
- GARAGE / MECHANICAL:	(+/-)	583 GSF.
FLOOR 3:		
- HABITABLE AREA:	(+/-)	763 GSF.
- BALCONY	(+/-)	28.5 GSF.
FLOOR 4:		
- HABITABLE AREA	(+/-)	763 GSF.
ROOF:		
- ROOF DECK	(+/-)	329 GSF.
TOTALS:		
- HABITABLE AREA:	(+/-)	3,122 GSF.
- GARAGE / MECHANICAL SPACE:	(+/-)	601 GSF.
- ROOF DECK:	(+/-)	358 GSF.

DURKIN RESIDENCE

1055 ASHBURY STREET, SAN FRANCISCO, CA 94117

PROJECT DESCRIPTION:

THE SCOPE OF WORK GENERALLY INCLUDES CONSTRUCTION OF NEW 4 STORY OVER

DRAWING LIST:

_		
	ARCHITECTURAL S	ERIES:
	-COVERSHEET	
	C.1	SITE & TOPOGRAPHIC SURVEY
	A0.1 A0.2 A0.3 A0.4 A0.5-A A0.5-B A0.5-C A0.6 A0.7 A0.8	SITE AERIAL VIEW/ CONTEXT ANALYSIS CONTEXT PHOTOGRAPHS CONTEXT PHOTOGRAPHS EXISTING STREETSCAPE (EAST) VIEW OF EXISTING SITE VIEW OF 1991 APPROVED VARIANCE VIEW OF PROPOSED DESIGN FRONT ELEVATION ANALYSIS EXITING DIAGRAM & CALCULATIONS EXISTING & PROPOSED SITE PLANS
	A1.1 A1.2 A1.3	PROPOSED PLANS - BASEMENT & FLOOR 1 PROPOSED PLANS - FLOORS 2 & 3 PROPOSED PLANS - FLOOR 4 & ROOF

PROPOSED EXTERIOR ELEVATION - EAST (FRONT FACADE) PROPOSED EXTERIOR ELEVATION - SOUTH PROPOSED EXTERIOR ELEVATION - WEST PROPOSED EXTERIOR ELEVATION - NORTH PROPOSED SECTION A-A'

PROPOSED SECTION B-B' A3.3 PROPOSED SECTION C-C' PROPOSED SECTION D-D'

PROJECT TEAM:

OWNER:	ARCHITECT:	SURVEYOR:
CHRIS DURKIN 3819 DIVISADERO ST., #3	DUMICAN MOSEY ARCHITECTS 128 10TH STREET, 3RD FLOOR	WESTOVER SURVEYING 336 CLAREMONT BLVD., SUITE 2
SAN FRANCISCO, CA 94123	SAN FRANCISCO, CA 94103	SAN FRANCISCO, CA 94127
T: 415.407.0486 E: CFDURKIN@GMAIL.COM	T: 415.495.9322 F: 415.651.9290	T: 415.242.5400 F: 415.242.5410
	E: EDUMICAN@DUMICANMOSEY.CON C: ERIC DUMICAN	E: DAN@WESTOVERSURVEYING.COC: DANIEL J. WESTOVER







JOB NO.		13018		
[Of]		13(
COMMENTS				
NO. DATE				
R NO.	> 	<u>></u> —○	Z_{N}	
5/2015				
· / /				

GENERAL NOTES:

1. ALL ANGLES ARE NINETY DEGREES UNLESS OTHERWISE NOTED.

GRAPHIC SCALE

(IN FEET)
1 inch = 8 ft.

LEGEND

PG&E BOX

GAS VALVE

WATER VALVE

WATER METER

--- PROPERTY LINE

WOOD FENCE

SEWER MANHOLE

STORM WATER INLET

CONCRETE OR BRICK WALL

TOP OF WALL ELEVATION

SET RIVET WITH TAG "LS 7779" IN TOP OF WALL OR IN CONCRETE SIDEWALK

SET TACK WITH TAG "LS 7779"

TREE WITH DIAMETER

IN WOOD FENCE

PGE

- 2. ALL DISTANCES ARE IN TENTHS AND HUNDREDTHS OF FEET.
- 3. ELEVATIONS ARE BASED UPON THE CITY AND COUNTY OF SAN FRANCISCO DATUM.

UTILITY NOTE

UTILITIES SHOWN HEREON WERE PLOTTED FROM OBSERVED SURFACE EVIDENCE. ALL UTILITIES MUST BE VERIFIED WITH RESPECT TO SIZES, HORIZONTAL AND VERTICAL LOCATIONS BY THE OWNER AND/OR CONTRACTOR PRIOR TO DESIGN OR CONSTRUCTION. IT IS RECOMMENDED TO HAVE ALL UNDERGROUND UTILITIES ACCURATELY LOCATED PRIOR TO ANY EXCAVATION. NO RESPONSIBILITY IS ASSUMED BY THE SURVEYOR FOR THE LOCATION OF UNDERGROUND OR HIDDEN UTILITIES.

SURVEYOR'S STATEMENT

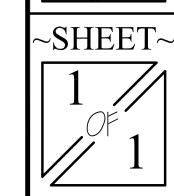
DATE: 7/17/13

This map was prepared by me or under my direction and is based upon a field survey at the request of Chris Durkin in April 2013.

BY:


DANIEL J. WESTOVER, L.S. 7779

LICENSE EXPIRES: 12/31/2013



CLAYTON STREET DOWNEY STREET THIS AERIAL VIEW + BLOCK PATTERN ANALYSIS IS BASED ON A GOOGLE SATELLITE IMAGE AND IS APPROXIMATE. IT DOES NOT REPRESENT A SURVEY PREPARED BY A LICENSED SURVEYER.

EXISTING CONTEXT PLAN





EAST VIEW REAR YARDS

DURKIN RESIDENCE ASHBURY STREET, SAN FRANCISCO, CA 94117

DUMICAN MOSEY
ARCHITECTS

128 10th street, 3rd floor san francisco, california 94103 t: 415.495.9322 f: 415.651.9290

NOT FOR CONSTRUCTION


Job No.		13101
	Issue	Date
	PLANNING COMMISSION HEARING SET	07.01.14


Drawing Title

SITE AERIAL VIEW / CONTEXT ANALYSIS

Sheet Number

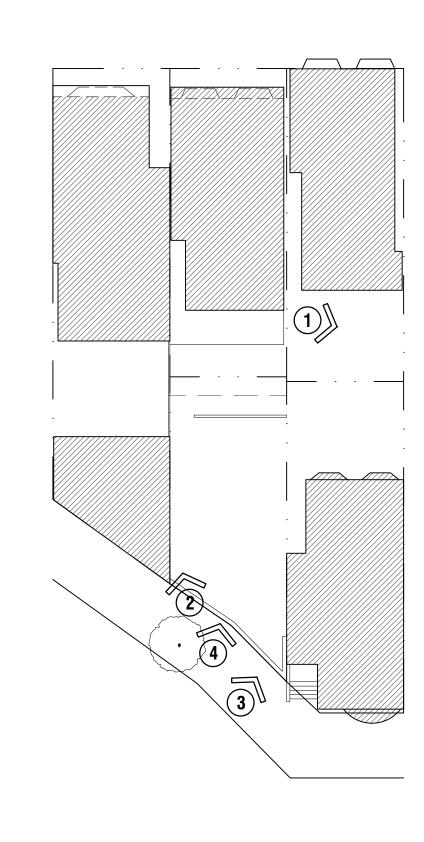
A0.1





NORTH WEST VIEW - FROM ASHBURY STREET





DURKIN RESIDENCE SAN FRANCISCO. CA 94117

DUMICAN MOSEY ARCHITECTS

128 10th street, 3rd floor san francisco, california 94103 t: 415.495.9322 f: 415.651.9290

NOT FOR CONSTRUCTION

13101
Date
07.01.14

Drawing Title


CONTEXT PHOTOGRAPHS

Sheet Number

A0.2

WEST VIEW - FROM ASHBURY STREET

1 REAR SPACE WITHIN NEIGHBORHOOD









5 VIEW TOWARDS CLAYTON STREET














DUMICAN MOSEY ARCHITECTS

128 10th street, 3rd floor san francisco, california 94103 t: 415.495.9322 f: 415.651.9290


NOT FOR CONSTRUCTION

Job No. Issue PLANNING COMMISSION HEARING SET	13101 Date
PLANNING COMMISSION	
	-
	07.01.14

Drawing Title

CONTEXT PHOTOGRAPHS

Sheet Number



VIEW FROM REAR YARD TOWARDS ASHBURY STREET



1032-34 ASHBURY STREET

ASHBURY STREET (EAST)

1040 ASHBURY STREET

1054-56 ASHBURY STREET

EXISTING STREETSCAPE - EAST

DURKIN RESIDENCE 1055 ASHBURY STREET, SAN FRANCISCO, CA 94117

DUMICAN MOSEY ARCHITECTS

128 10th street, 3rd floor san francisco, california 94103 t: 415.495.9322 f: 415.651.9290

NOT FOR CONSTRUCTION

Job No.			13101
Issue		D	ate
PLA	NING COMMIS	SSION	
HEA	RING SET		07.01.14

Drawing Title

EXISTING STREETSCAPE (EAST)

Sheet Number

A0 4



ASHBURY ST.

DOWNEY ST.

EXISTING LOT

DURKIN RESIDENCE OF SALES

DUMICAN MOSEY ARCHITECTS

128 10th street, 3rd floor san francisco, california 94103 t: 415.495.9322 f: 415.651.9290

NOT FOR CONSTRUCTION

Job No.		1	3101
Issue		Dat	te
PLANN	ING COMMISS	ON	
HEARI	NG SET		07.01.14

Drawing Title

VIEW OF EXISTING SITE

Sheet Number

A0.5-A



NOTE: THIS THREE DIMENSIONAL RENDERING AND PHOTO MONTAGE IS REPRESENTATIONAL IN-NATURE AND MAY VARY MINIMALLY FROM ACTUAL CONDITIONS.

ASHBURY ST. DOWNEY ST.

PREVIOUSLY APPROVED VARIANCE (CASE NO. 90 030V) OF 1991 PROPOSED DESIGN

DURKIN RESIDENCE OF STATE OF STREET SAN FRANCISCO CA 94117

DUMICAN MOSEY ARCHITECTS

128 10th street, 3rd floor san francisco, california 94103 t: 415.495.9322 f: 415.651.9290

NOT FOR CONSTRUCTION

Job No.	13101
Issue	Date
PLANNING CC	MMISSION
HEARING SET	07.01.14

Drawing Title

VIEW OF 1991 APPROVED VARIANCE

Sheet Number

A0.5-B



NOTE: THIS THREE DIMENSIONAL RENDERING AND PHOTO MONTAGE IS REPRESENTATIONAL IN-NATURE AND MAY VARY MINIMALLY FROM ACTUAL CONDITIONS.

ASHBURY ST. DOWNEY ST.

PROPOSED DESIGN

DURKIN RESIDENCE OF SALET SAN ERANCISCO CA 94117

DUMICAN MOSEY ARCHITECTS

128 10th street, 3rd floor san francisco, california 94103 t: 415.495.9322 f: 415.651.9290

NOT FOR CONSTRUCTION

Job No.	13101
Issue	Date
PLANNING CC	OMMISSION
HEARING SET	07.01.14


Drawing Title

VIEW OF PROPOSED DESIGN

Sheet Number

A0.5-C





DUMICAN MOSEY

128 10th street, 3rd floor san francisco, california 94103 t: 415.495.9322 f: 415.651.9290

NOT FOR CONSTRUCTION

Job No.		13101
	Issue	Date
	PLANNING COMMISSION HEARING SET	07.01.14

Drawing Title

FRONT ELEVATION ANALYSIS

Sheet Number

A0.6

DURKIN RESIDENCE DES ASHBURY STREET, SAN FRANCISCO, CA 94117

DUMICAN MOSEY ARCHITECTS

128 10th street, 3rd floor san francisco, california 94103 t: 415.495.9322 f: 415.651.9290

NOT FOR CONSTRUCTION

Job No.		13101	
	Issue D	ate	
	PLANNING COMMISSION		
	HEARING SET	07.01.14	
· I			

Drawing Title

EXITING DIAGRAM & CALCULATIONS

Sheet Number

A0.7

EXITING DIAGRAM

3/32"=1'-0"

EGEND	OCCUPANCY LOAD CALCULATIONS	EGRESS EXITING CALCULATIONS	
HABITABLE AREA	- TOTAL HABITABLE AREA: (+/-) 2,703 GSF GARAGE / MECHANICAL SPACE: (+/-) 531 GSF TOTAL ROOF DECK / BALCONY: (+/-) 349 GSF.	TOTAL OCCUPANCY LOAD: 19 OCC. (ONE EXIT REQUIRED PER 1015.1, CBC 2010.)	
GARAGE / MECHANICAL	-OCCUPANCY LOAD (R-3) =HABITABLE +ROOF DECK AREA: (+/-) 3052 GSF / 200 = 16	EXIT ACCESS TRAVEL DISTANCE FROM BASEMENT TO MAIN ENTRANCE: 117' < 250' (1016.1, CBC2010)	
D ROOF DECK / BALCONY	-OCCUPANCY LOAD (U) = GARAGE / MECHANICAL: (+/-) 531 GSF / 200 = 3	EXIT ACCESS TRAVEL DISTANCE FROM ROOF DECK TO MAIN ENTRANCE: 129' < 250' (1016.1, CBC2010)	
XIT EXTERIOR EXIT DOOR — — PATH OF EXIT ACCESS TRAVEL	- TOTAL OCCUPANCY LOAD: 19		
		TRAVEL DISTANCE FROM THE MOST REMOTE OCCUPIED POINT TO A STAIRWAY PER SFBC 1014.4: ON BASEMENT LEVEL: +/- 43' < 50' ON FLOOR 4: +/- 47' < 50'	
	NOTE: FOR THE PURPOSE OF OCCUPANCY LOAD CALCULATIONS GROSS FLOOR AREA IS MEASURED AS AREA WITHIN THE INSIDE PERIMETER	- ON ROOF DECK: +/- 44' < 50'	
	OF THE EXTERIOR WALLS OF THE BUILDING PER CBC SECTION 1002.	NOTE: NO 75'-0" COMMON PATH OF EGRESS REQUIRED WHEN ONE EXIT IS PERMITTED.	

