

SAN FRANCISCO PLANNING DEPARTMENT

Memo to the Planning Commission

HEARING DATE: MAY 22, 2014

Continued from the May 1, 2014 Hearing

| Date: | May 12, 2014 |
|---------------------|---|
| Case No.: | 2013.0314D |
| Project Address: | 1110 Ashbury Street |
| Permit Application: | 2013.04.05.3911 |
| Zoning: | RH-2 (Residential House, Two-Family) |
| | 40-X Height and Bulk District |
| Block/Lot: | 2629/021 |
| Project Sponsor: | Bill Pashelinsky |
| | 197 Hayes Street |
| | San Francisco, CA 94117 |
| Staff Contact: | Jessica Look – (415) 575-6812 |
| | j <u>essica.look@sfgov.org</u> |
| Recommendation: | Do not take DR and approve the project as proposed. |

1650 Mission St. Suite 400 San Francisco, CA 94103-2479

Reception: 415.558.6378

Fax: 415.558.6409

Planning Information: 415.558.6377

BACKGROUND

This case was continued on request of the Commission to allow the project sponsor to work on a design that incorporated feedback from the Commissioners from the May 1, 2014 hearing. This feedback included:

- Increasing the setback of the lightwell near the property line to the north, and explore way to make it more of a courtyard.
- Suggested minimum dimensions for this top floor setback to be around 6 to 8 feet.
- Explore additional setbacks on the other lower floors (along the north side property line) and explore a stepping up pattern along the floors.
- Explore different materials for the the courtyard/lightwell to allow more light and sun into area.

Some of the Commissioners also asked the project sponsor to explore two different versions of a design. One version could explore increase setbacks on just the top floor and the second version could look at setbacks on all floors. The Commission also asked the Department to work with the project sponsor regarding any reasonable accommodations requests.

One letter of support was received by the Department on May 5, 2014.

Please contact the project planner, if you would like a set of plans from the May 1, 2014 hearing date.

CURRENT PROPOSAL

The project sponsor has submitted one set of revised plans incorporating some of the feedback from the Planning Commission hearing on May 1, 2014. In addition, the project team met with the Department to discuss reasonable accommodation requests and design solutions.

The proposed revisions dated 5/6/2014 include:

- Third floor lightwell increasing from 5 feet to 7 feet wide x 20 feet, 6 inches in length. The lightwell will remain as originally designed at 27 feet long. The remaining 6 feet, 6 inches (at the west portion) will have a 5 foot width as originally proposed.
- Second floor lightwell to remain the same due to space needed for ADA adaptable bathroom, including turning radius for a wheelchair user and 3 foot wide tub. (See further explanation below).
- New room uses have been added to the 2nd floor, including a specialty gym and a care giver bedroom.
- The first floor lightwell remains the same at 12 feet by 4 feet.
- Sheet A-4.02 includes a cross section of the proposed lightwell.

In addition, the project sponsor has communicated with the Department why increasing the lightwell below the third floor would create a hardship and be a violation of the Americans with Disabilities Act for the following reasons:

- Any increase to the setback on the second floor greater than the proposed 4 feet, will not allow for an ADA bathroom. The plans on the second floor now show additional notations identifying an ADA bathroom.
- Dropping the set back (lightwell) to the garage level would prevent access for a handicap van.

REQUIRED COMMISSION ACTION

In order for the project to proceed as proposed, the Commission would not take DR and approve the proposed as proposed.

BASIS FOR RECOMMENDATION

- The project complies with the Planning Code, in particular Planning Code Interpretation 134+135.
- The proposed addition is within the buildable area and meets all applicable sections of the code including open space and building height.
- The project complies with the Residential Design Guidelines as determined by the Residential Design Team. The project provides adequate side spacing to the adjacent property to the north of various levels of the project and finally unifies the building wall on Ashbury Street.

RECOMMENDATION: Do not take DR and approve the project as proposed.

Attachments:

- One set of revised plans dated 5/6/2014
- Letter of support submitted May 5, 2014

GENERAL NOTES:

INTENT OF DOCUMENTS:

It is the intent of these Contract Documents to establish a high quality of material and workmanship, but not necessarily to note and call for every last item of work to be done. Any item not specifically covered but deemed necessary for satisfactory completion of the work shall be accomplished by the Contractor in a manner consistent with the quality of the work without additional cost to the Owner. All materials and methods of installation shall be in accordance with industry standards and manufacturers recommendations.

A. All materials and workmanship shall conform to the requirements of the following codes and regulations and any other local and state laws and regulations:

San francisco Building Code 2010 Edition San franciscoFire Code 2010 Edition San francisco Plumbing Code 2010 Edition San francisco Electrical Code 2010 Edition San francisco Mechanical Code 2010 Edition

Verify all existing conditions and dimensions at the project site. Notify the Architect and/or Engineer of any discrepancies before beginning construction.

B. Provide adequate and proper shoring and bracing to maintain safe conditions at all times. The contractor shall be solely responsible for providing adequate shoring and bracing as required for protection of life and property during the construction of the project. C. At all times the Contractor shall be solely and completely responsible for all conditions at the jobsite, including safety of persons and property, and all necessary independent engineering reviews of these conditions. The Architects jobsite reviews are not intended nor shall they be construed to include a review of the adequancy of the contractors safety measures. D. Unless otherwise shown or noted, all typical details shall used where applicable. E. All details shall be constued typical at similar conditions. F. All Drawing conflicts shall be brought to the attention of the Architect

and/or Consulting Engineer for clarification before work proceeds. G. The Contractor shall supply all labor, materials, equipment and services, including water and power, necessary for the proper execution of the work shown on these drawings. All materials shall be new and workmanship shall be good quality. All workman and subcontractors shall be skilled in their trade. Any inspections, special or otherwise, that are required by the building codes, local builing departments, on these plans shall be done by an independent inspection company. H. Finishes: Replace patch, repair and refinish all existing surfaces affected by the new work. All new finishes shall match the adjacent surface.

all surfaces shall align. I. The General Contractor shall visit the site and familiarize themselves with the existing site conditions prior to finalizing of any proposal to the owner. The general Contractor shall be responsibe to inform the owner or Architect of potential existing conditions that need to be addressed and or modified inorder to cmplete the work as herein described in these Drawings. J. The General Contractor shall be reponsible for all means and methods of construction including but not limited to leveling, shiming, and blocking. The General Contractor shall make specific note of such items that can not be known prior to the commencement of construction.

BUILDING TO BE FULLY FIRE SPRINKLERED PER NFPA 13 REGULATIONS BY SEPERATE PERMIT

DRAWING INDEX:

A 1.01 SITE AND ROOF PLAN, GENERAL NOTES, AND DRAWING INDEX

- A 1.02 SITE AND ROOF PLAN EXISTING
- A 2.01 FLOOR PLANS EXISTING
- A 2.02 FLOOR PLANS NEW
- A 2.03 FLOOR PLANS NEW
- A 3.01 EXTERIOR ELEVATIONS EXISTING
- A 3.02 EXTERIOR ELEVATIONS NEW
- A 3.03 EXTERIOR ELEVATIONS NEW
- A 3.04 EXTERIOR ELEVATIONS NEW
- A 4.01 BUILDING SECTIONS

PROJECT INFORMATION:

| ZONING: RH-2 | |
|--|------------------------------|
| OCCUPANCY R-3 PROPOSED USE: SINGLE | FAMILY RESIDENCE |
| CONSTRUCTION TYPE: | 5-B EXISTING 5-A PROPOSED |
| BLOCK 2618 LOT005 | |
| SCOPE OF WORK: NEW AT FRONT. NEW VERTIC ADDITION WITH ROOF | |

ADDITION WITH ROOF DECK. PROVIDE NEW GARAGE. PROVIDE 3 NEW BATHROOMS, VANITY, AND REMODEL KITCHEN.

| EXISTING: | 1,748 SQ FT |
|------------------|-------------|
| PROPOSED: | |
| HABITABLE: | 2,169 SQ FT |
| TOTAL HABITABLE: | 3,917 SQ FT |
| GARAGE/STORAGE | 992 SQ FT |
| | |
| | |

| @ G | AT CENTERLINE | HGT./HT. | HEIGHT |
|--------------|-------------------------------|------------|------------------------|
| Ø (E) | DIAMETER OR ROUND EXISTING | INSUL. | INSULATION |
| (N) | NEW | | |
| (R) | REPLACE | MFG. | MANUFACTURING |
| | | MAX. | MAXIMUM |
| | | MTL. | METAL MINIMUM |
| AFF | ABOVE FINISH FLOOR | MIN. | MINIMUM |
| /// I | ADOVE TIMISHT LOOK | O.C. | ON CENTER |
| BM. | BEAM | 0.0. | |
| BLDG. | BUILDING | PR. | PAIR |
| | | PKT. | POCKET |
| CBC | CALIFORNIA BUILDING CODE | P.T. | PRESSURE TREATED |
| CLR. | CLEAR | | |
| CLOS. | CLOSET | REF. | REFRIGERATOR |
| CONC. | CONCRETE | REQ'D | REQUIRED |
| | | REQ'T | - |
| DECK'G | DECKING | RTG. | |
| DET. | DETAIL | R&S | |
| DIA. | DIAMETER | RM. | ROOM |
| | DISPOSAL | | |
| DW. | DISHWASHER | SIM. | SIMILAR |
| DR. | DOOR | | SOLID CORE |
| DBL. DN. | DOUBLE DOWN | SQ. FT. | SQUARE FOOT/FEET |
| DRWGS. | DRAWINGS | STOR. | _ |
| DRWGS. D | DRYER | STRUCT. | STRUCTURAL |
| D | ORIER | | |
| EA. | EACH | TEMP. | TEMPERED |
| CA. | EACH | TRANS. | TRANSPARENT |
| - | | TYP. | TYPICAL |
| F | FAHRENHEIT | | |
| FIN. | FINISH | U.O.N. | UNLESS OTHERWISE |
| F.R. | FIRE RATED | | NOTED |
| FLR. | FLOOR | | |
| FT. FR. | FOOT OR FEET FRENCH | V.I.F. | VERIFY IN FIELD |
| FK. FURN. | FURNISH | W | |
| FURN. | FURRING | WH. | WASHER WATER HEATER |
| FUKK. | FURRING | WP. | WATERPROOF |
| | | WP WDO. | WINDOW |
| GA. | GAUGE | WDO. W/ | WINDOW |
| GL. | GLAZING | WD. | WOOD |
| GYP. | GYPSUM | | |

DRAWING SYMBOLS

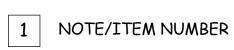
GYPSUM BOARD

ABBREVIATIONS:

GYP.BD.

101 DOOR NUMBER (201) WINDOW NUMBER (101) SKYLIGHT NUMBER DRAWING REVISION

1 DETAIL NUMBER AND A 6.02 DRAWING REFERENCE



0'-0" GRADE

-PL---- PROPERTY LINE

Cole Valley Of Carl St Grattan S on Alma St Rivoli St



A 3.01

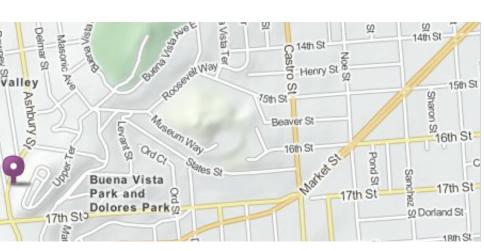
ELEV NO.

DRAWING REFERENCE

ARCHITECT 1937 HAYES STREET SAN FRANCISCO, CA.94117 415 379 3676

WILLIAM PASHELINSKY

ALTERATIONS 1110 ASHBURY STREET SAN FRANCISCO, CA.

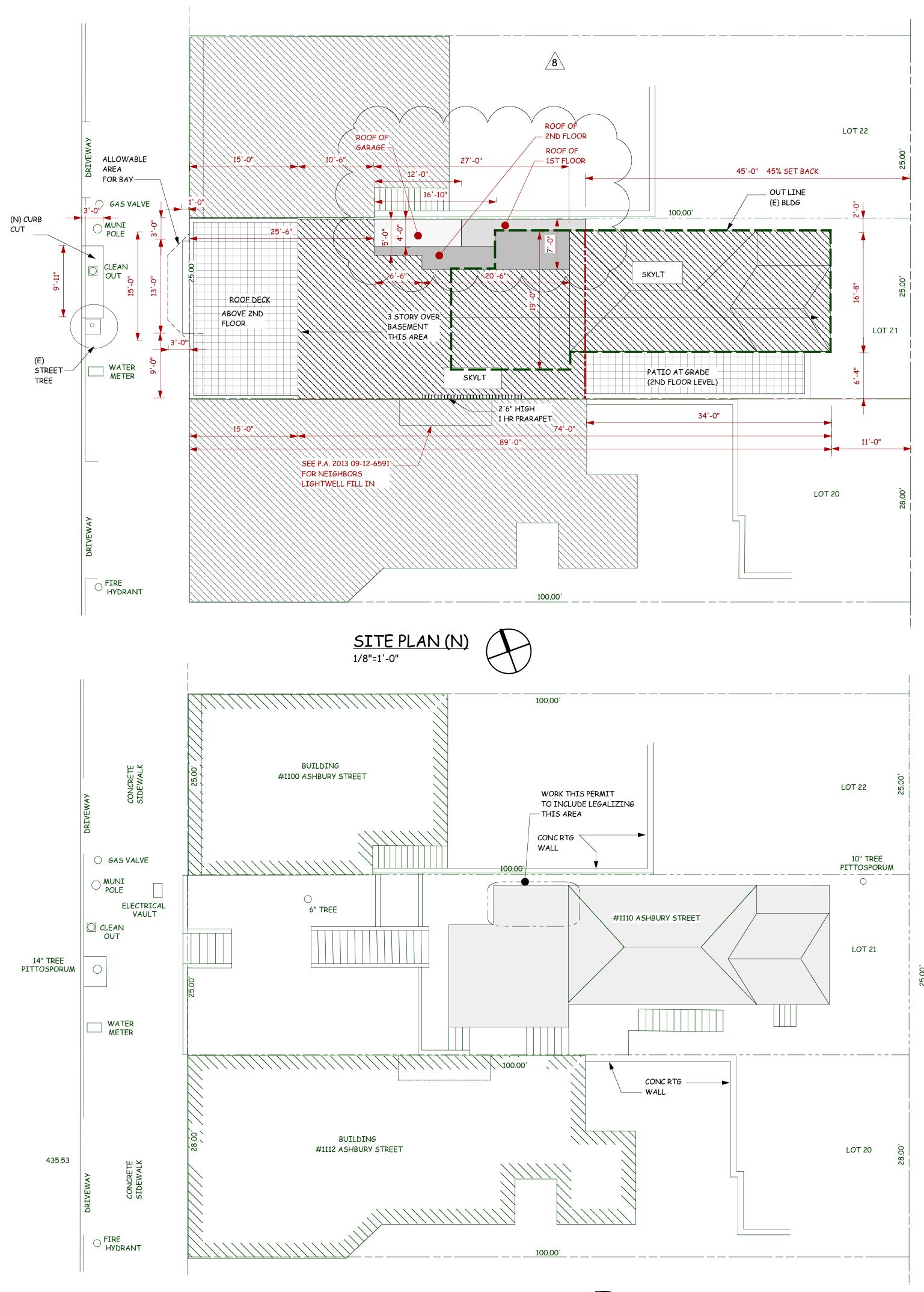


VICINITY MAP

ALL IDEAS, DESIGNS, ARRANGEMENTS AND PLANS AS INDICATED OR REPRESENTED BY THIS DRAWING ARE OWNED BY AND ARE THE PROPERTY OF WILLIAM PASHELINSKY ARCHITECT AND WERE CREATED, EVOLVED AND DEVELOPED FOR USE ON, AND IN CONNECTION WTH THIS SPECIFIC PROJECT. NONE OF THESE IDEAS, DESIGNS, ARRANGEMENTS OF PLANS SHALL BE USED BY OR DISCLOSED TO ANY PERSON, FIRM, OR CORPORATION FOR ANY PURPOSE WHAT SO EVER WITHOUT THE WRITTEN PERMISSION OF WILLIAM PASHELINSKY ARCHITECT

| NO. | DATE | DESCRIPTION | |
|------------|------------------|-------------|--|
| | | | |
| | | | |
| | | | |
| | | | |
| | | | |
| | | | |
| | | | |
| | | | |
| | | | |
| | | | |
| PRO SHE | JECT NO. 2 ET | 013.08 | |



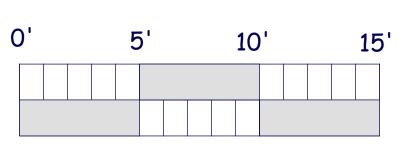


<u>SITE PLAN (E)</u> 1/8"=1'-0"



WILLIAM PASHELINSKY ARCHITECT 1937 HAYES STREET SAN FRANCISCO, CA.94117 415 379 3676

ALTERATIONS 1110 ASHBURY STREET SAN FRANCISCO, CA.



GRAPHIC SCALE

PROJECT NO. 2013.08 SHEET

ALL IDEAS, DESIGNS, ARRANGEMENTS AND PLANS AS INDICATED OR REPRESENTED BY THIS DRAWING ARE OWNED BY AND ARE THE

PROPERTY OF WILLIAM PASHELINSKY ARCHITECT AND WERE CREATED, EVOLVED AND DEVELOPED FOR USE ON, AND IN CONNECTION WTH THIS SPECIFIC PROJECT. NONE OF THESE IDEAS,

DESIGNS, ARRANGEMENTS OF PLANS SHALL BE USED BY OR DISCLOSED TO ANY PERSON, FIRM, OR CORPORATION FOR ANY PURPOSE

PERMISSION OF WILLIAM PASHELINSKY ARCHITECT

DESCRIPTION

WHAT SO EVER WITHOUT THE WRITTEN

07/05/13 PLANNING

2 09/17/13 PLANNING REV

3 01/06/14 PLANNING REV

4 02/03/14 PLANNING REV

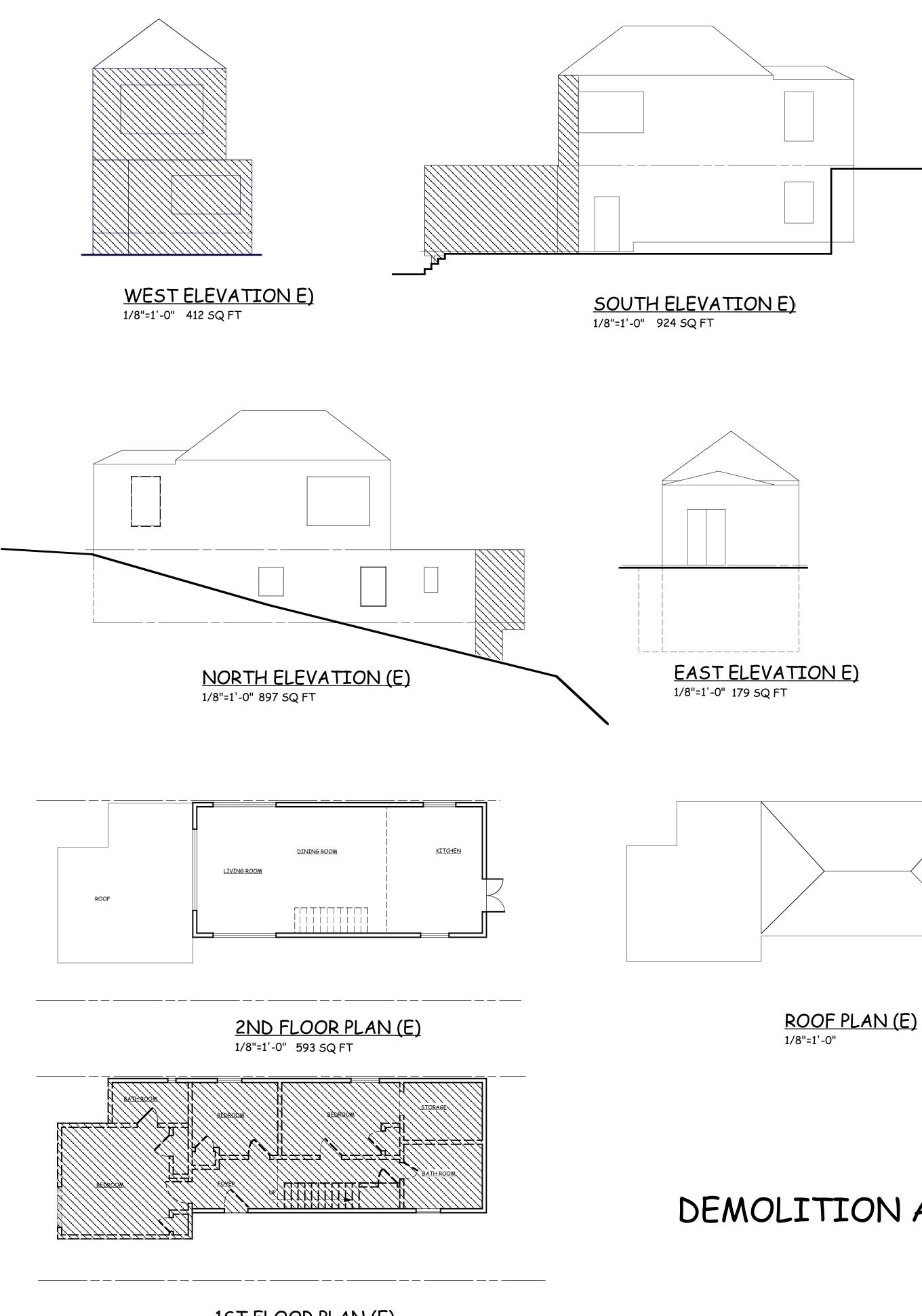
7 02/24/14 PLANNING REV

8 05/06/14 PLANNING REV

NO. DATE

1

A-1.02



1/8"=1'-0" 867 SQ FT

DEMOLITION ANALYSIS

| ELEVATION | EXISTING | DEMOLISH | |
|-----------|-------------|-----------|--|
| NORTH | 897 SQ FT | 70 SQ FT | |
| SOUTH | 924 SQ FT | 235 SQ FT | |
| EAST | 179 SQ FT | | |
| WEST | 412 SQ FT | 412 SQ FT | |
| TOTAL | 2,412 SQ FT | 417 SQ FT | |

29% DEMOLITION VERTICAL ELEMENTS

| FLOOR | EXISTING | DEMOLISH | |
|-----------|-------------|-----------|--|
| 1ST FLOOR | 867 SQ FT | 867 SQ FT | |
| 2ND FLOOR | 593 SQ FT | | |
| ROOF | 854 SQ FT | | |
| TOTAL | 2,301 SQ FT | 879 SQ FT | |

38% DEMOLITION HORIZONTAL ELEMENTS

LLEGEND

EXISTING TO REMAIN



DEMOLISH

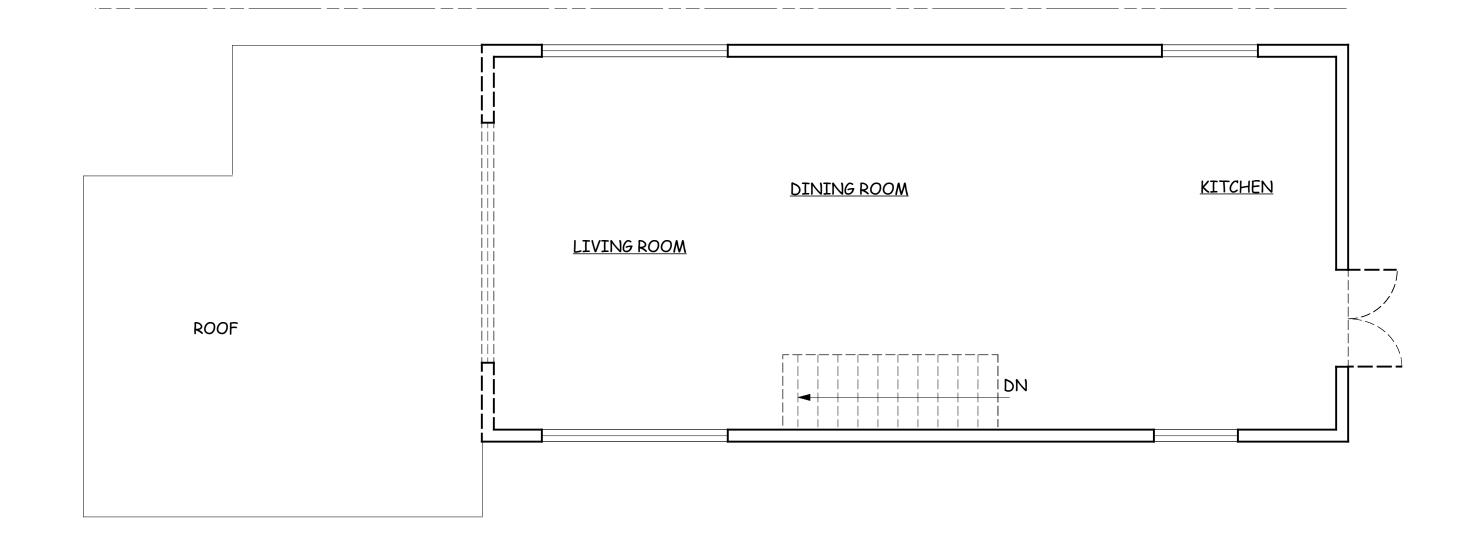
WILLIAM PASHELINSKY ARCHITECT 1937 HAYES STREET SAN FRANCISCO, CA.94117 415 379 3676

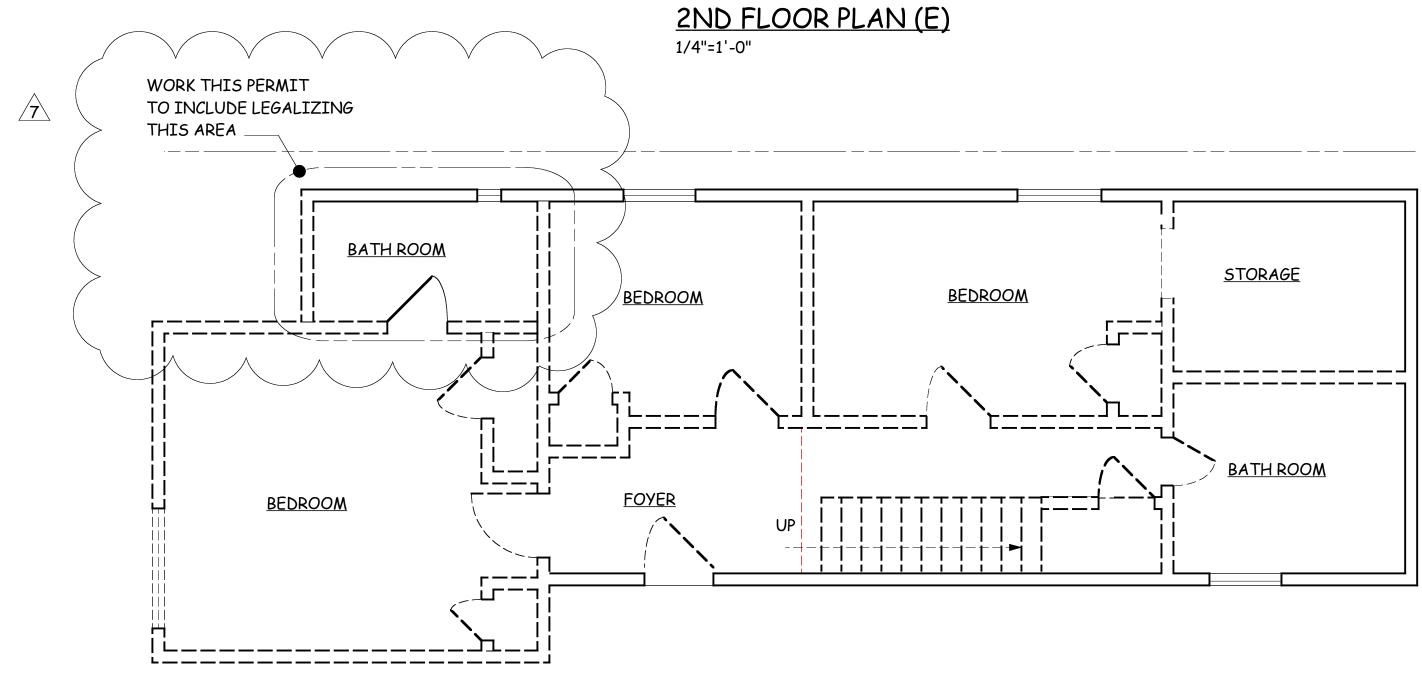
ALTERATIONS 1110 ASHBURY STREET SAN FRANCISCO, CA.

ALL IDEAS, DESIGNS, ARRANGEMENTS AND PLANS AS INDICATED OR REPRESENTED BY THIS DRAWING ARE OWNED BY AND ARE THE PROPERTY OF WILLIAM PASHELINSKY ARCHITECT AND WERE CREATED, EVOLVED AND DEVELOPED FOR USE ON, AND IN CONNECTION WTH THIS SPECIFIC PROJECT. NONE OF THESE IDEAS, DESIGNS, ARRANGEMENTS OF PLANS SHALL BE USED BY OR DISCLOSED TO ANY PERSON, FIRM, OR CORPORATION FOR ANY PURPOSE WHAT SO EVER WITHOUT THE WRITTEN PERMISSION OF WILLIAM PASHELINSKY ARCHITECT

| NO. | DATE | DESCRIPTION |
|-----|-----------|--------------|
| 6 | 2/4/14/14 | PLANNING REV |
| | | |
| | | |
| | | |
| | | |
| | | |
| | | |
| | | |
| | | |







<u>1ST FLOOR PLAN (E)</u> 1/4"=1'-0"

WALL SCHEDULE

EXISTING:

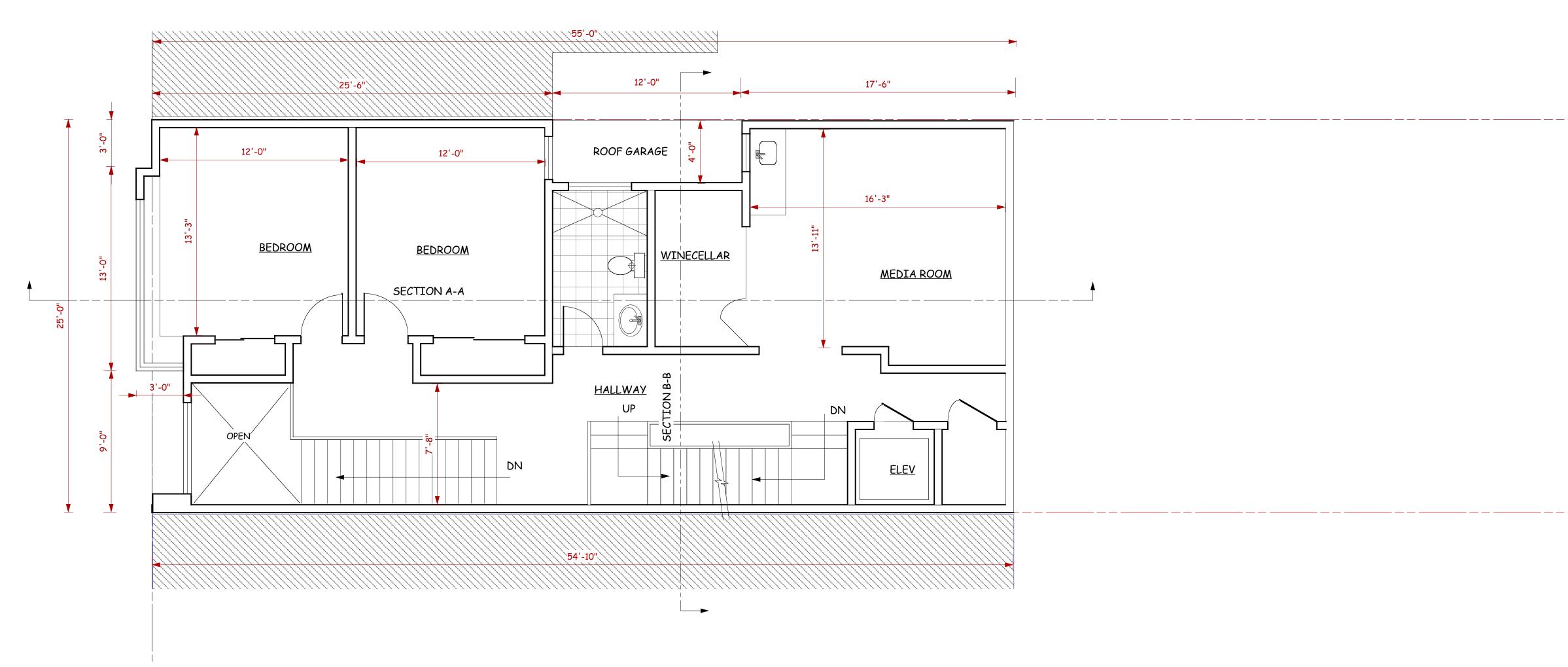
WILLIAM PASHELINSKY ARCHITECT 1937 HAYES STREET SAN FRANCISCO, CA.94117 415 379 3676

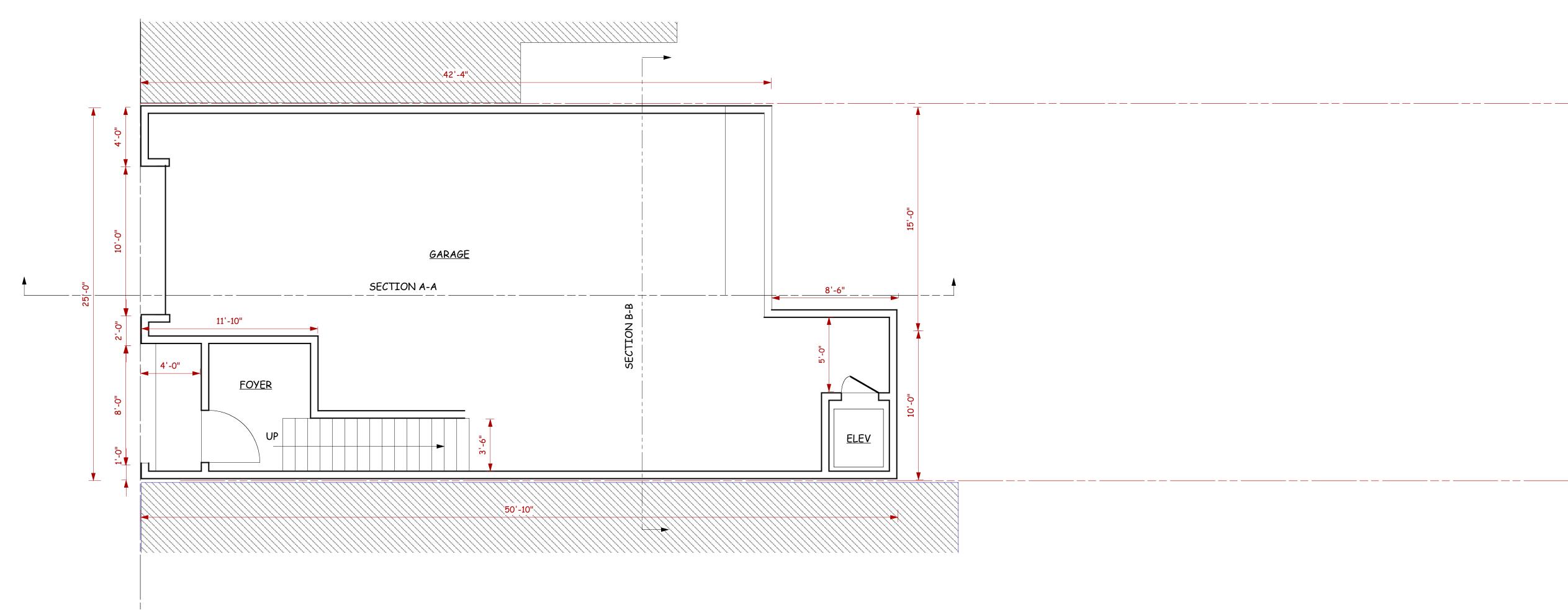
ALTERATIONS 1110 ASHBURY STREET SAN FRANCISCO, CA.

ALL IDEAS, DESIGNS, ARRANGEMENTS AND PLANS AS INDICATED OR REPRESENTED BY THIS DRAWING ARE OWNED BY AND ARE THE PROPERTY OF WILLIAM PASHELINSKY ARCHITECT AND WERE CREATED, EVOLVED AND DEVELOPED FOR USE ON, AND IN CONNECTION WTH THIS SPECIFIC PROJECT. NONE OF THESE IDEAS, DESIGNS, ARRANGEMENTS OF PLANS SHALL BE USED BY OR DISCLOSED TO ANY PERSON, FIRM, OR CORPORATION FOR ANY PURPOSE WHAT SO EVER WITHOUT THE WRITTEN PERMISSION OF WILLIAM PASHELINSKY ARCHITECT


| NO. | DATE | DESCRIPTION |
|-----|---------|--------------|
| 6 | 2/4/14 | PLANNING REV |
| 7 | 2/24/14 | PLANNING REV |
| | | |



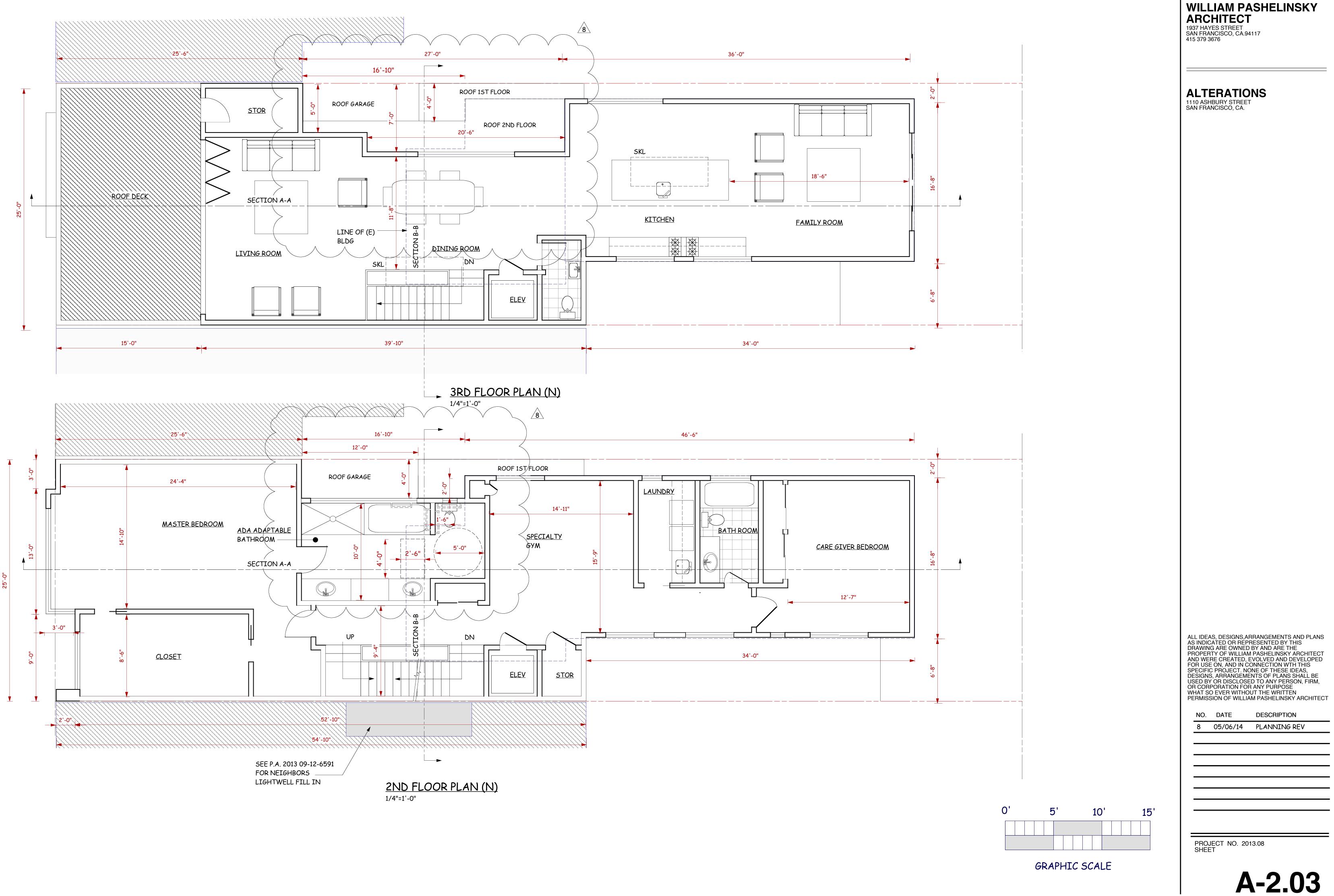


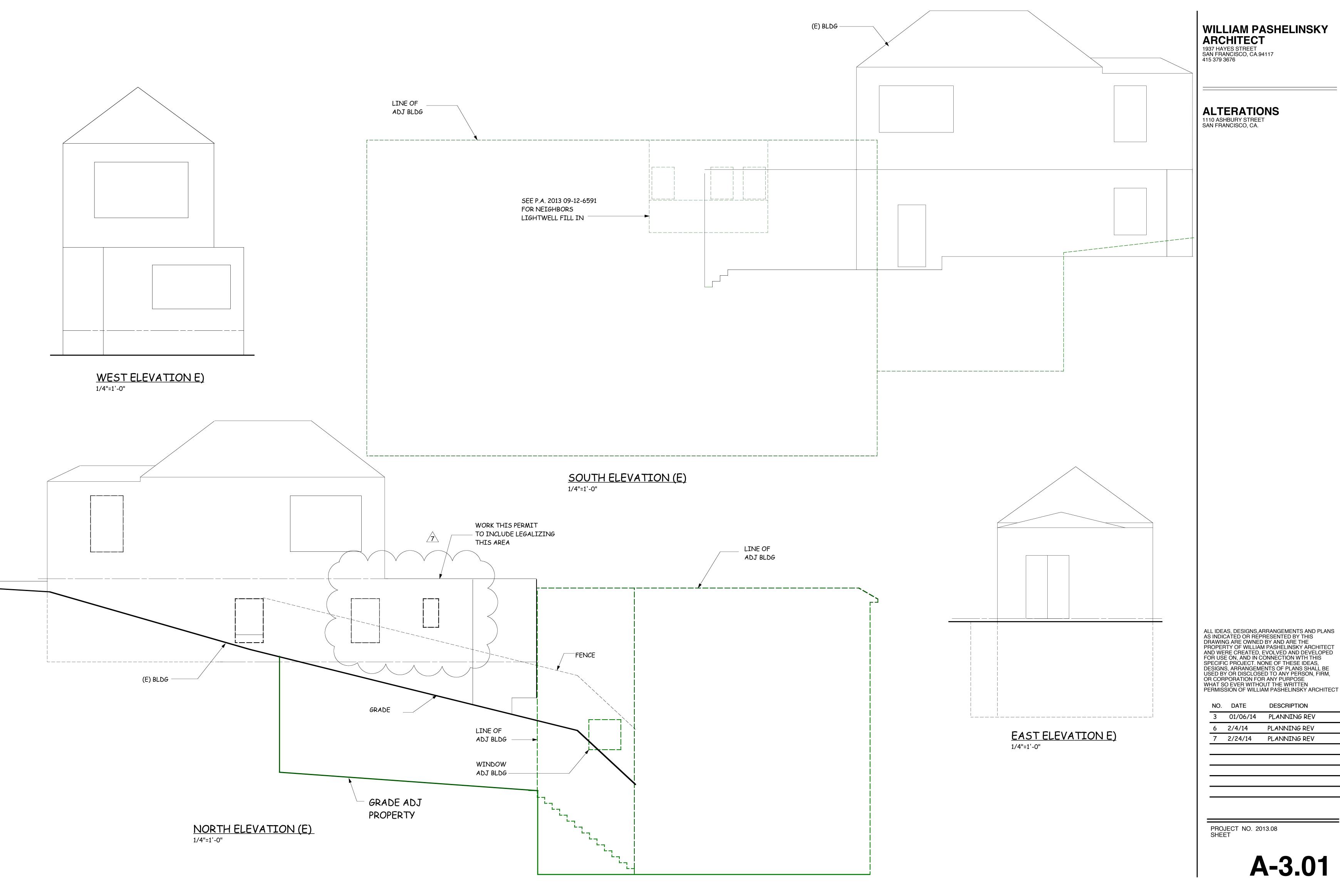


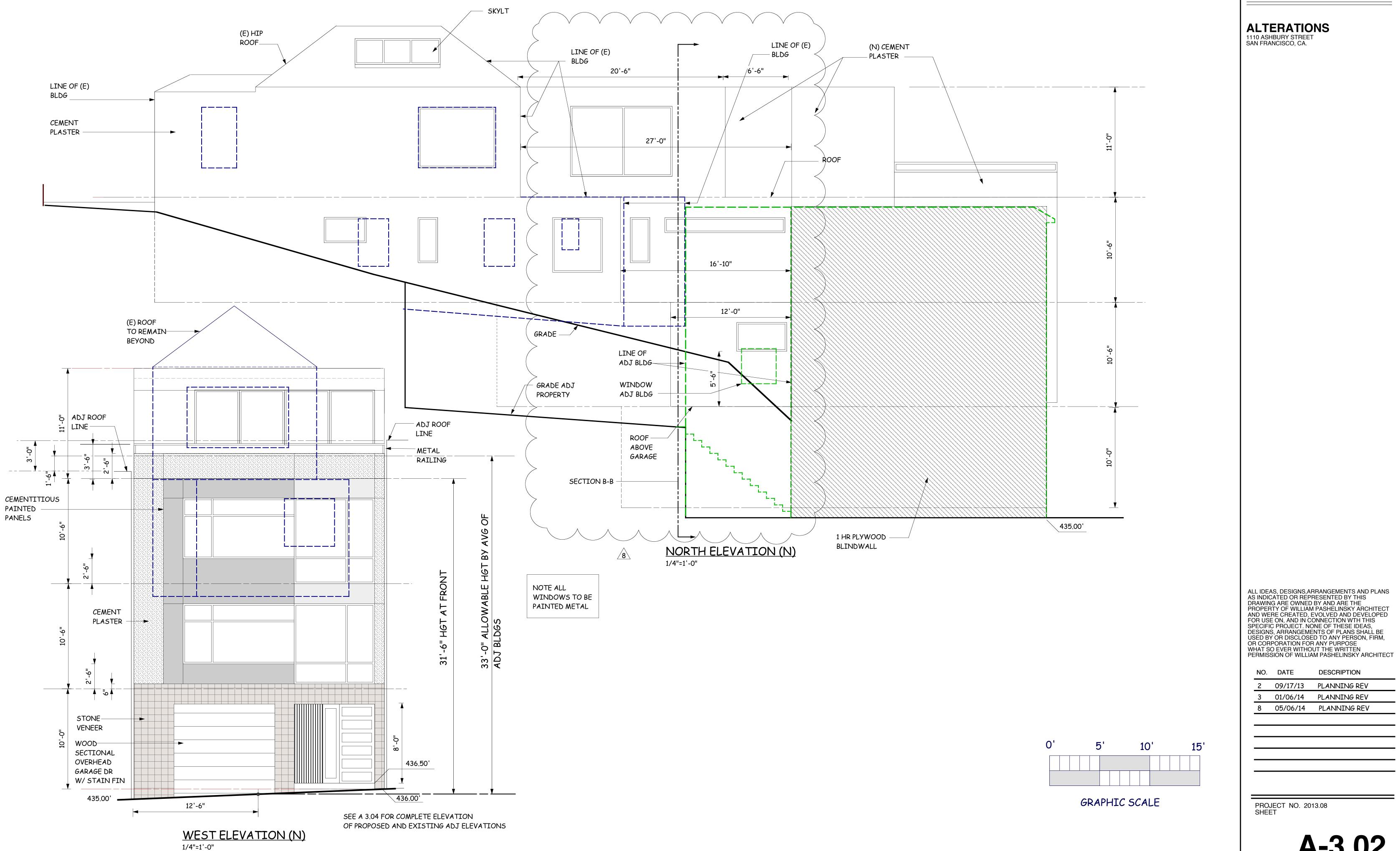




A-2.02





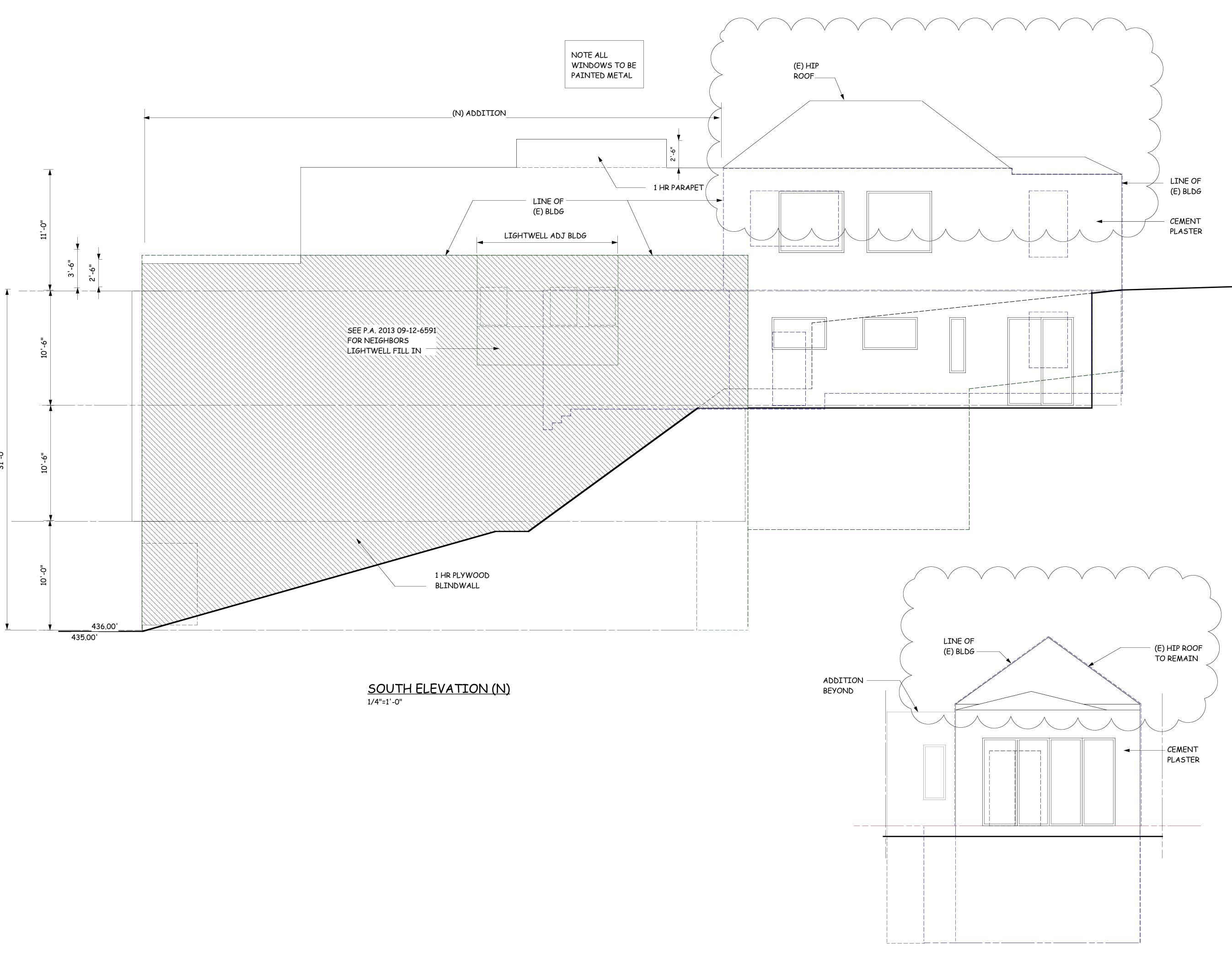


3

A-3.02

WILLIAM PASHELINSKY

ARCHITECT 1937 HAYES STREET SAN FRANCISCO, CA.94117 415 379 3676



EAST ELEVATION (N) 1/4"=1'-0"

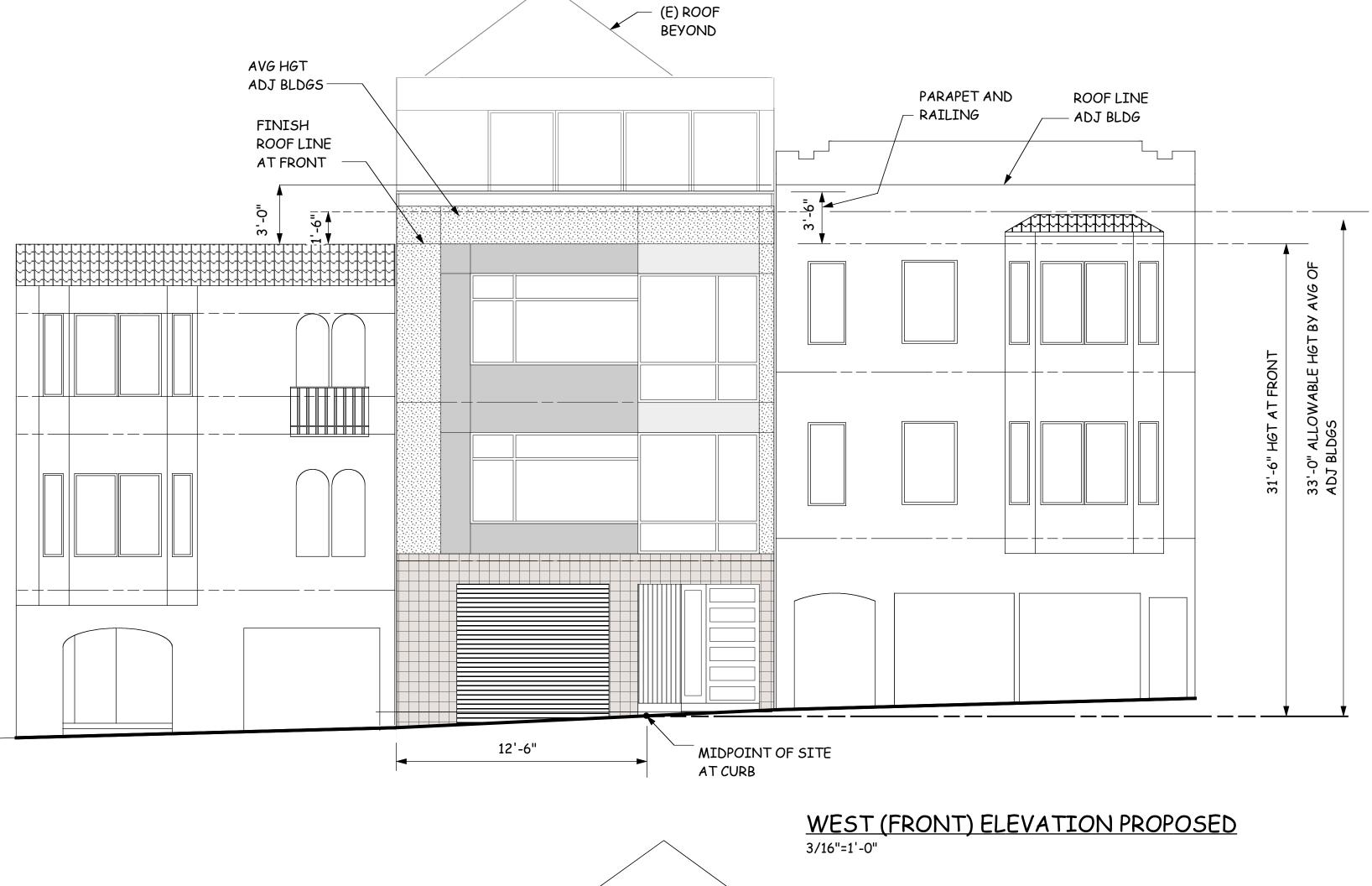
WILLIAM PASHELINSKY **ARCHITECT** 1937 HAYES STREET SAN FRANCISCO, CA.94117 415 379 3676

ALTERATIONS 1110 ASHBURY STREET SAN FRANCISCO, CA.

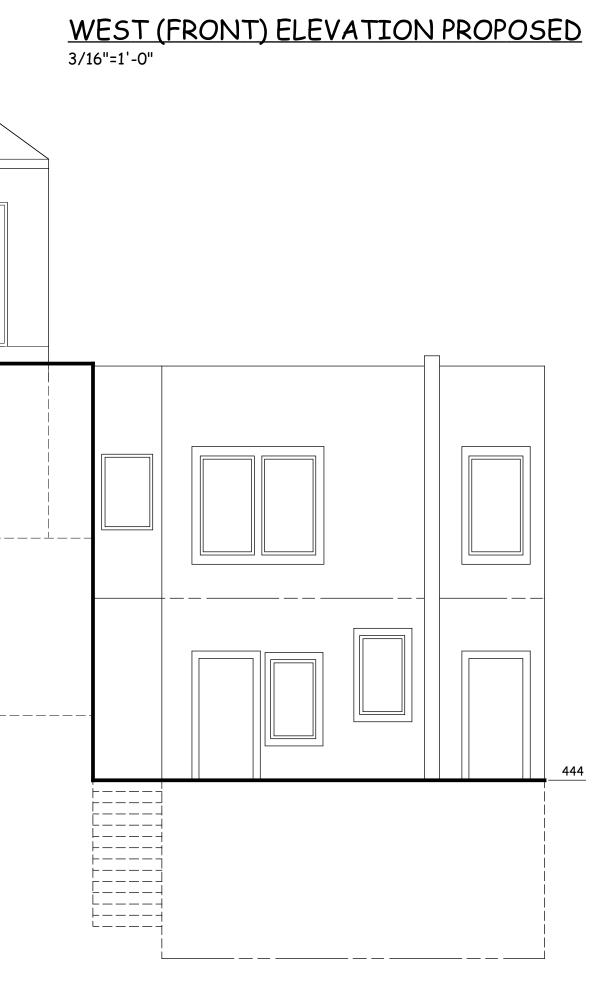
ALL IDEAS, DESIGNS, ARRANGEMENTS AND PLANS AS INDICATED OR REPRESENTED BY THIS DRAWING ARE OWNED BY AND ARE THE PROPERTY OF WILLIAM PASHELINSKY ARCHITECT AND WERE CREATED, EVOLVED AND DEVELOPED FOR USE ON, AND IN CONNECTION WTH THIS SPECIFIC PROJECT. NONE OF THESE IDEAS, DESIGNS, ARRANGEMENTS OF PLANS SHALL BE USED BY OR DISCLOSED TO ANY PERSON, FIRM, OR CORPORATION FOR ANY PURPOSE WHAT SO EVER WITHOUT THE WRITTEN PERMISSION OF WILLIAM PASHELINSKY ARCHITECT

| NO. | DATE | DESCRIPTION |
|-----|----------|--------------|
| 3 | 01/06/14 | PLANNING REV |
| | | |
| | | |
| | | |
| | | |
| | | |
| | | |
| | | |
| | | |
| | | |
| | | |
| | | |









EAST (REAR) ELEVATION PROPOSED 3/16"=1'-0"

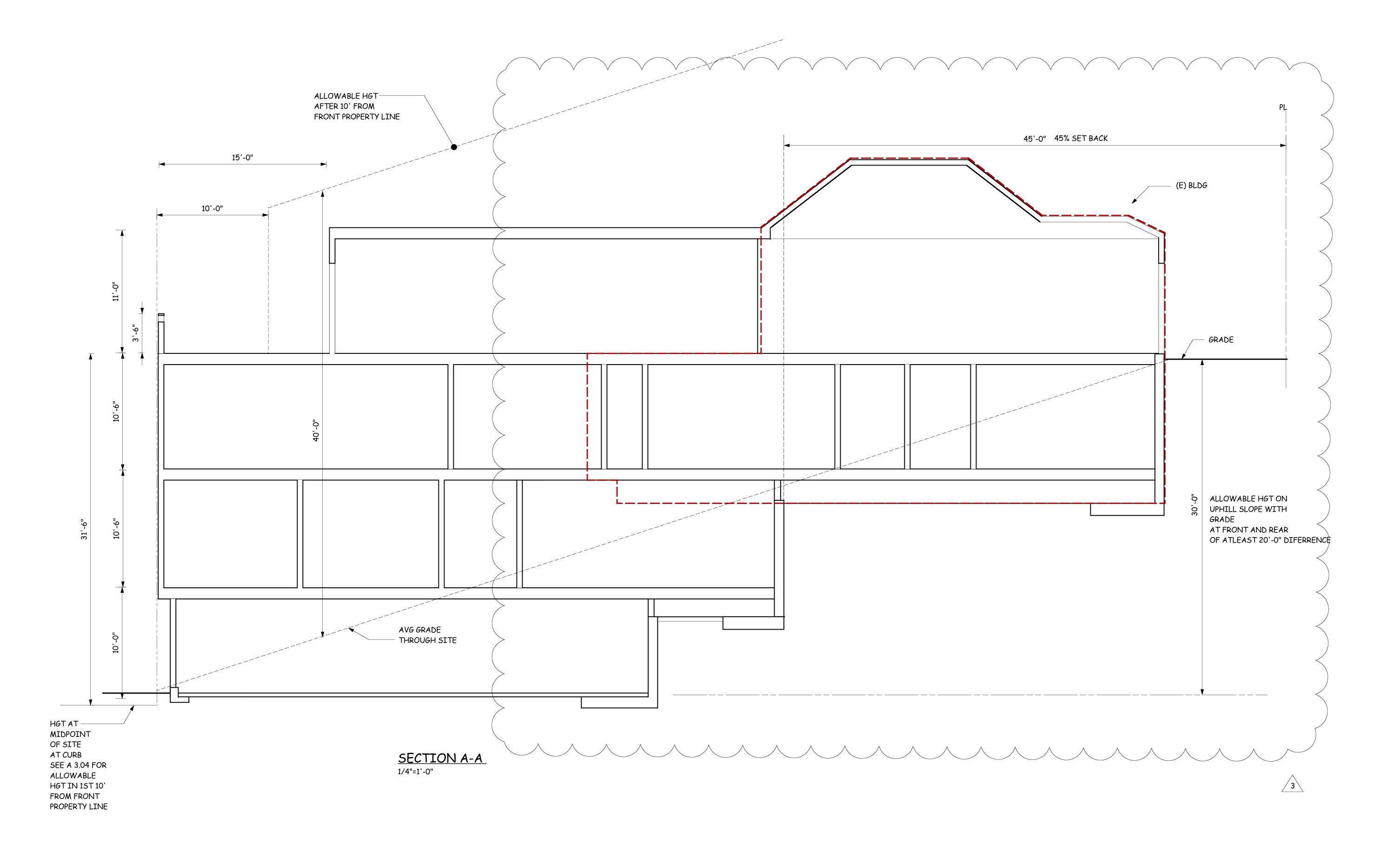
WILLIAM PASHELINSKY ARCHITECT 1937 HAYES STREET SAN FRANCISCO, CA.94117 415 379 3676

ALTERATIONS 1110 ASHBURY STREET SAN FRANCISCO, CA.

ALL IDEAS, DESIGNS, ARRANGEMENTS AND PLANS AS INDICATED OR REPRESENTED BY THIS DRAWING ARE OWNED BY AND ARE THE PROPERTY OF WILLIAM PASHELINSKY ARCHITECT AND WERE CREATED, EVOLVED AND DEVELOPED FOR USE ON, AND IN CONNECTION WTH THIS SPECIFIC PROJECT. NONE OF THESE IDEAS, DESIGNS, ARRANGEMENTS OF THESE IDEAS, DESIGNS, ARRANGEMENTS OF PLANS SHALL BE USED BY OR DISCLOSED TO ANY PERSON, FIRM, OR CORPORATION FOR ANY PURPOSE WHAT SO EVER WITHOUT THE WRITTEN PERMISSION OF WILLIAM PASHELINSKY ARCHITECT

NO. DATE DESCRIPTION 4 2/3/14 PLANNING REV

A-3.04



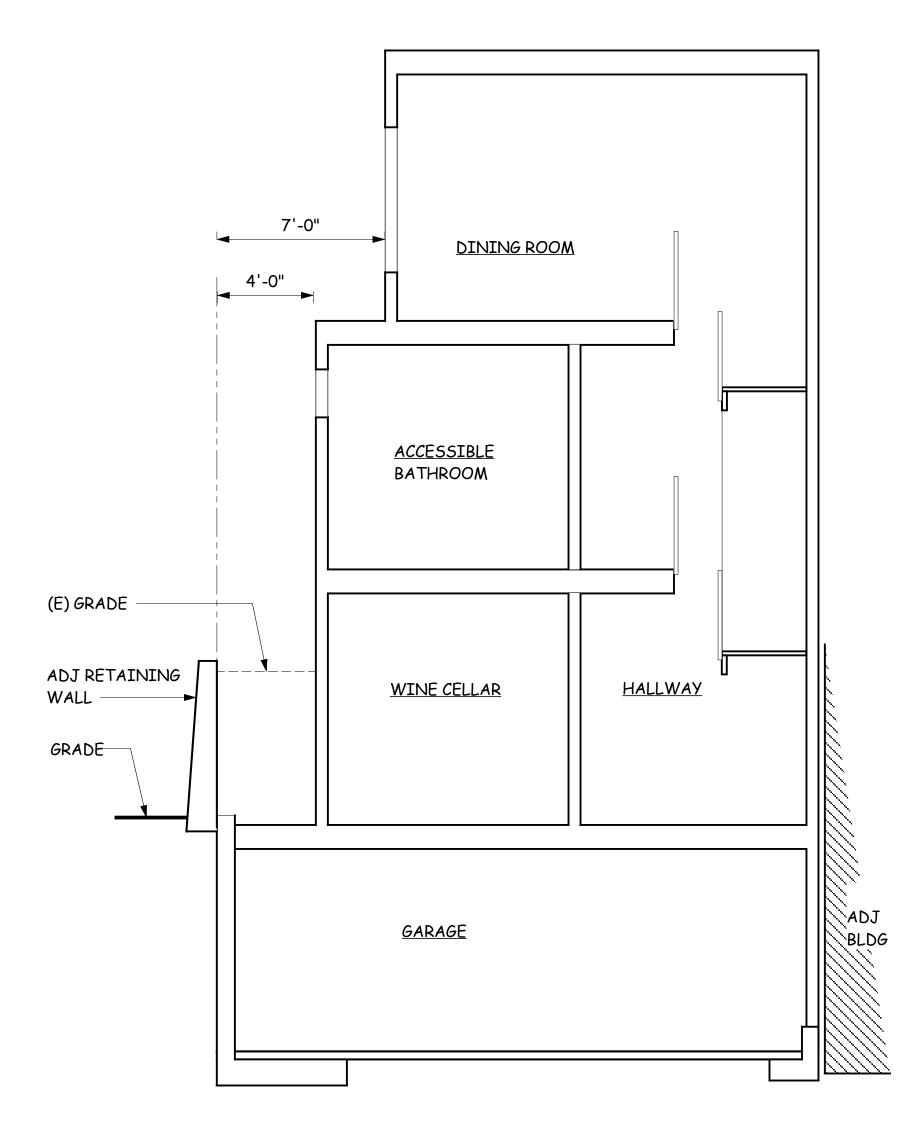
WILLIAM PASHELINSKY ARCHITECT 1937 HAYES STREET SAN FRANCISCO, CA.94117 415 379 3676

ALTERATIONS 1110 ASHBURY STREET SAN FRANCISCO, CA.

ALL IDEAS, DESIGNS, ARRANGEMENTS AND PLANS AS INDICATED OR REPRESENTED BY THIS DRAWING ARE OWNED BY AND ARE THE PROPERTY OF WILLIAM PASHELINSKY ARCHITECT AND WERE CREATED, EVOLVED AND DEVELOPED FOR USE ON, AND IN CONNECTION WTH THIS SPECIFIC PROJECT. NONE OF THESE IDEAS, DESIGNS, ARRANGEMENTS OF PLANS SHALL BE USED BY OR DISCLOSED TO ANY PERSON, FIRM, OR CORPORATION FOR ANY PURPOSE WHAT SO EVER WITHOUT THE WRITTEN PERMISSION OF WILLIAM PASHELINSKY ARCHITECT

| NO. | DATE | DESCRIPTION | |
|-----|----------|-------------|--|
| 1 | 08/05/13 | PLANNING | |
| 3 | 01/06/13 | PLANNING | |
| | | | |
| | | | |
| | | | |
| | | | |
| | | | |
| | | | |
| | | | |
| | | | |
| | | | |





<u>SECTION B-B</u> 1/4"=1'-0"

WILLIAM PASHELINSKY ARCHITECT 1937 HAYES STREET SAN FRANCISCO, CA.94117 415 379 3676

ALTERATIONS 1110 ASHBURY STREET SAN FRANCISCO, CA.

ALL IDEAS, DESIGNS, ARRANGEMENTS AND PLANS AS INDICATED OR REPRESENTED BY THIS DRAWING ARE OWNED BY AND ARE THE PROPERTY OF WILLIAM PASHELINSKY ARCHITECT AND WERE CREATED, EVOLVED AND DEVELOPED FOR USE ON, AND IN CONNECTION WTH THIS SPECIFIC PROJECT. NONE OF THESE IDEAS, DESIGNS, ARRANGEMENTS OF PLANS SHALL BE USED BY OR DISCLOSED TO ANY PERSON, FIRM, OR CORPORATION FOR ANY PURPOSE WHAT SO EVER WITHOUT THE WRITTEN PERMISSION OF WILLIAM PASHELINSKY ARCHITECT

| NO. | DATE | DESCRIPTION |
|--------------|------------------------------|-------------|
| 8 | 05/06/14 | PLANNING |
| | | |
| | | |
| | | |
| | | |
| | | |
| | | |
| | | |
| | | |
| | | |
| PROJ SHEE | ECT NO. 20 [.] T | 13.08 |

A-4.02

0'

5'

GRAPHIC SCALE

10'

15'

| From: | Kirk Scott |
|----------|---|
| To: | Look, Jessica (CPC); tybash@yahoo.com |
| Subject: | 1110 Ashbury Discretionary Review, Case# 2013.0314D |
| Date: | Monday, May 05, 2014 8:53:28 AM |

Dear Planning Department and Planning Commission,

I was unable to attend the DR Hearing for the proposed addition at 1110 Ashbury Street, but I am writing today in support of the project as approved by the Department.

The subject of the DR is the impact of the proposed addition on the DR Requestor's rear yard and rear kitchen window, based on the Residential Design Guideline to "Provide shared light wells to provide more light to both properties." It is customary for these setbacks to match (generally 3' from the property line).

From my review of the plans and the testimony provided at the hearing, the project sponsor has more than met that obligation by providing a stepped light well at 4' from the property line, and increasing to 5' at the upper floor. This unusually generous setback should be more than adequate to preserve light and air to the DR Requestor's rear yard.

Since the Commission has not taken action on this matter yet, I would request that you convey my support of the project to them.

- Kirk Scott 293 Downey St, SF, CA 94117

kirk@kirk.com 415-577-1095



SAN FRANCISCO PLANNING DEPARTMENT

Memo to the Planning Commission

HEARING DATE: MAY 1, 2014

Continued from the April 3, 2014 Hearing

| Date: | April 24, 2014 |
|---------------------|---|
| Case No.: | 2013.0314D |
| Project Address: | 1110 Ashbury Street |
| Permit Application: | 2013.04.05.3911 |
| Zoning: | RH-2 (Residential House, Two-Family) |
| | 40-X Height and Bulk District |
| Block/Lot: | 2629/021 |
| Project Sponsor: | Bill Pashelinsky |
| | 197 Hayes Street |
| | San Francisco, CA 94117 |
| Staff Contact: | Jessica Look – (415) 575-6812 |
| | jessica.look@sfgov.org |
| Recommendation: | Do not take DR and approve the project as proposed. |

1650 Mission St. Suite 400 San Francisco, CA 94103-2479

Reception: 415.558.6378

Fax: 415.558.6409

Planning Information: 415.558.6377

BACKGROUND

The proposed project would involve a 2,169-square-foot horizontal and vertical addition to the existing two-story single family residence that is set in the rear of the lot. The proposed project would result in a 3,917-square-foot, 4-bedroom residence.. This addition would expand the existing structure into a larger single-family residence, which would be three stories over a garage on a significant portion of the lot, for a total of 4 floors. The third story would be set back 15 feet from the front property line. The new structure would also include a two-car garage, and feature additions such as a study, a roof deck, two patios, and an elevator. Two skylights would be installed to allow natural light onto the third floor living areas (living room, dining room, and kitchen). Due to the sloping nature of the project site, the proposed garage and first levels would be fully above grade along the front of the building but would be below-grade along the rear of the building.

This case was continued on request of the Commission to allow additional time to review materials. The floor plans were revised to include additional dimensions. In addition, the Commission requested additional renderings of the project and information on the existing conditions of the block face. The project sponsor, Ty Bash (owner of 1110 Ashbury) and Bill Pashelinsky (architect) delivered these three items (updated floor plans, additional renderings and a street wall montage) via hard copied to the Commission on April 3, 2014. Additional hard copies are submitted with this memo.

CURRENT PROPOSAL

The proposed project would result in a 3,917 square-foot, 4-bedroom single-family residence, which would expand the existing structure into a larger single-family residence. This proposed project would be three stories over a garage on the majority of the lot. There is no building expansion in the required rear

yard. The third story has been set back 15 feet from the front property line to not impact the street with excessive building height. The new structure would also include a two-car garage. Due to the topography of the project site, the proposed garage and first levels would be fully above grade along the front of the building but would be below-grade along the rear of the building. Per Planning Code Section 135, the usable open space requirements for 1 dwelling unit in RH-2 if private is 125 square feet. The project currently has 275 square feet of code complying open space in the rear of the building as well as 375 square feet located on the roof deck above the 2nd floor.

The project proposes side notching at the property line to the north, which should be reviewed closely in relationship with the existing building envelope. On the first floor, the proposed addition will be notched back 4 x 12 feet from the property line along the DR Requestor's yard. The roof of the garage would be below this 1st floor notch. On the second floor, the proposed addition will be set back 4 feet from the property line and continuing all the way back to the existing structure. This notching would result in portions of the roof of the garage and roof of the 1st floor to be exposed. On the third floor, the proposed addition is proposed to be setback 5 feet from the property line, continuing all the way back to the existing structure. Again, below the third floor setback, portions of the roof of the garage and both the first and second floors roofs would be exposed. This is illustrated on the proposed floor plans and through the enclosed renderings provided by the project sponsor.

Due to the unusual circumstances that the existing building is a noncomplying structure within the required rear yard, the project does not build within the required rear yard. As such the existing pattern of mid-block open space will not be affected by this project.

The proposed building also complies with the height requirements of the Planning Code. In addition, based on shadow studies provided by the project sponsor, the project will not result in substantial negative impacts on light to the adjacent properties. In an attempt to further reduce any impacts to light and shadow to the property to the north, the building provides various setbacks at the site of the property's rear side setback. In addition, the project's adjacent neighbor to the south has an approved building permit 2013.09.12.6591 for infill of their light well; therefore the building expansion will not have impacts on light to 1112 Ashbury Street.

It was brought to the Department's attention, that part of the front portion of the building may not have been constructed without the permit getting reviewed through the Planning Department. The front portion in question is the bathroom (5 feet by 10 feet) that is located on the 1st floor as shown on Sheet A-1.02 and A-2.01. This issue along with permit history has been reviewed by the Zoning Administrator who has determined that the permit history is inconclusive and thus the existing permit will include legalizing this addition. This portion of the building was also brought back to review through the Residential Design Team, which approved the bathroom addition in context of the Residential Design Guidelines. Department staff has requested all available building permit history from DBI and can be submitted by request.

Furthermore, the DR requestor is concerned that the project does not comply with an existing interpretation of Sections 134 and 135 (Effective date 3/2010) which states:

The existence of a building within the rear yard could allow for expansion within the buildable area that would result in excessive overall lot coverage, up to 100 percent. This is contrary to the General Plan and the principles of the Planning Code with respect to lot coverage. In such cases,

the Zoning Administrator shall require open space to be provided elsewhere on the site. The requirement would be based on established patterns of adjacent development and would be equivalent to the area that would otherwise be provided by a rear yard equal to 25% of lot depth or 15 feet times rear lot width, whichever is greater. In order to count towards the standard, the space would have to meet the minimum dimension requirements for open space of Section 135(f). The Zoning Administrator shall consider lot coverage which does not meet these requirements on a case by case basis and may approve them administratively, or require a variance.

The Zoning Administrator has reviewed this project and determined that the project meets the requirements of this interpretation. The amount of open space required per this code interpretation would be 375 square feet (15 times rear lot width of 25 feet). The project complies with the minimum dimension requirements of Section 135(f). The roof deck provided on the 2nd floor is approximately 375 square feet with dimensions of 25 by 15 feet and the open space in the rear yard is approximately 275 square feet with dimensions of approximately 25 x 11 feet. Therefore, the total amount of open space is meets the requirement of Section 135 (f). Finally, it should be noted, that within the current code, there is no lot coverage controls in RH Districts, as lot coverage is maintained through setbacks.

REQUIRED COMMISSION ACTION

In order for the project to proceed as proposed, the Commission would not take DR and approve the proposed as proposed.

BASIS FOR RECOMMENDATION

- The project complies with the Planning Code, in particular Planning Code Interpretation 134+135. The proposed addition is within the buildable area and meets all applicable sections of the code including open space and building height.
- The project complies with the Residential Design Guidelines as determined by the Residential Design Team. The project provides adequate side spacing to the adjacent property to the north of various levels of the project and finally unifies the building wall on Ashbury Street.

RECOMMENDATION: Do not take DR and approve the project as proposed.

Attachments:

- Floor Plans with additional dimensions on existing and proposed floor plans.
- Renderings
- Photos of the street wall along Ashbury Street.

GENERAL NOTES:

INTENT OF DOCUMENTS:

It is the intent of these Contract Documents to establish a high quality of material and workmanship, but not necessarily to note and call for every last item of work to be done. Any item not specifically covered but deemed necessary for satisfactory completion of the work shall be accomplished by the Contractor in a manner consistent with the quality of the work without additional cost to the Owner. All materials and methods of installation shall be in accordance with industry standards and manufacturers recommendations.

A. All materials and workmanship shall conform to the requirements of the following codes and regulations and any other local and state laws and regulations:

San francisco Building Code 2010 Edition San franciscoFire Code 2010 Edition San francisco Plumbing Code 2010 Edition San francisco Electrical Code 2010 Edition San francisco Mechanical Code 2010 Edition

Verify all existing conditions and dimensions at the project site. Notify the Architect and/or Engineer of any discrepancies before beginning construction.

B. Provide adequate and proper shoring and bracing to maintain safe conditions at all times. The contractor shall be solely responsible for providing adequate shoring and bracing as required for protection of life and property during the construction of the project. C. At all times the Contractor shall be solely and completely responsible for all conditions at the jobsite, including safety of persons and property, and all necessary independent engineering reviews of these conditions. The Architects jobsite reviews are not intended nor shall they be construed to include a review of the adequancy of the contractors safety measures. D. Unless otherwise shown or noted, all typical details shall used where applicable. E. All details shall be constued typical at similar conditions. F. All Drawing conflicts shall be brought to the attention of the Architect

and/or Consulting Engineer for clarification before work proceeds. G. The Contractor shall supply all labor, materials, equipment and services, including water and power, necessary for the proper execution of the work shown on these drawings. All materials shall be new and workmanship shall be good quality. All workman and subcontractors shall be skilled in their trade. Any inspections, special or otherwise, that are required by the building codes, local builing departments, on these plans shall be done by an independent inspection company. H. Finishes: Replace patch, repair and refinish all existing surfaces affected by the new work. All new finishes shall match the adjacent surface.

all surfaces shall align. I. The General Contractor shall visit the site and familiarize themselves with the existing site conditions prior to finalizing of any proposal to the owner. The general Contractor shall be responsibe to inform the owner or Architect of potential existing conditions that need to be addressed and or modified inorder to cmplete the work as herein described in these Drawings. J. The General Contractor shall be reponsible for all means and methods of construction including but not limited to leveling, shiming, and blocking. The General Contractor shall make specific note of such items that can not be known prior to the commencement of construction.

BUILDING TO BE FULLY FIRE SPRINKLERED PER NFPA 13 REGULATIONS BY SEPERATE PERMIT

DRAWING INDEX:

A 1.01 SITE AND ROOF PLAN, GENERAL NOTES, AND DRAWING INDEX

- A 1.02 SITE AND ROOF PLAN EXISTING
- A 2.01 FLOOR PLANS EXISTING
- A 2.02 FLOOR PLANS NEW
- A 2.03 FLOOR PLANS NEW
- A 3.01 EXTERIOR ELEVATIONS EXISTING
- A 3.02 EXTERIOR ELEVATIONS NEW
- A 3.03 EXTERIOR ELEVATIONS NEW
- A 3.04 EXTERIOR ELEVATIONS NEW
- A 4.01 BUILDING SECTIONS

PROJECT INFORMATION:

| ZONING: RH-2 | | |
|--|------------------------------|--|
| OCCUPANCY R-3 PROPOSED USE: SINGLE | FAMILY RESIDENCE | |
| CONSTRUCTION TYPE: | 5-B EXISTING 5-A PROPOSED | |
| BLOCK 2618 LOT005 | | |
| SCOPE OF WORK: NEW HORIZONTAL ADDITION AT FRONT. NEW VERTICAL 1 STORY ADDITION WITH ROOF DECK. PROVIDE | | |

ADDITION WITH ROOF DECK. PROVIDE NEW GARAGE. PROVIDE 3 NEW BATHROOMS, VANITY, AND REMODEL KITCHEN.

| EXISTING: | 1,748 SQ FT |
|------------------|-------------|
| PROPOSED: | |
| HABITABLE: | 2,169 SQ FT |
| TOTAL HABITABLE: | 3,917 SQ FT |
| GARAGE/STORAGE | 992 SQ FT |
| | |
| | |

| @ G | AT CENTERLINE | HGT./HT. | HEIGHT |
|--------------|-------------------------------|------------|------------------------|
| Ø (E) | DIAMETER OR ROUND EXISTING | INSUL. | INSULATION |
| (N) | NEW | | |
| (R) | REPLACE | MFG. | MANUFACTURING |
| | | MAX. | MAXIMUM |
| | | MTL. | METAL MINIMUM |
| AFF | ABOVE FINISH FLOOR | MIN. | MINIMUM |
| /// I | ADOVE TIMISHT LOOK | O.C. | ON CENTER |
| BM. | BEAM | 0.0. | |
| BLDG. | BUILDING | PR. | PAIR |
| | | PKT. | POCKET |
| CBC | CALIFORNIA BUILDING CODE | P.T. | PRESSURE TREATED |
| CLR. | CLEAR | | |
| CLOS. | CLOSET | REF. | REFRIGERATOR |
| CONC. | CONCRETE | REQ'D | REQUIRED |
| | | REQ'T | - |
| DECK'G | DECKING | RTG. | |
| DET. | DETAIL | R&S | |
| DIA. | DIAMETER | RM. | ROOM |
| | DISPOSAL | | |
| DW. | DISHWASHER | SIM. | SIMILAR |
| DR. | DOOR | | SOLID CORE |
| DBL. DN. | DOUBLE DOWN | SQ. FT. | SQUARE FOOT/FEET |
| DRWGS. | DRAWINGS | STOR. | _ |
| DRWGS. D | DRYER | STRUCT. | STRUCTURAL |
| D | ORIER | | |
| EA. | EACH | TEMP. | TEMPERED |
| CA. | EACH | TRANS. | TRANSPARENT |
| - | | TYP. | TYPICAL |
| F | FAHRENHEIT | | |
| FIN. | FINISH | U.O.N. | UNLESS OTHERWISE |
| F.R. | FIRE RATED | | NOTED |
| FLR. | FLOOR | | |
| FT. FR. | FOOT OR FEET FRENCH | V.I.F. | VERIFY IN FIELD |
| FK. FURN. | FURNISH | W | |
| FURN. | FURRING | WH. | WASHER WATER HEATER |
| FUKK. | FURRING | WP. | WATERPROOF |
| | | WP WDO. | WINDOW |
| GA. | GAUGE | WDO. W/ | WINDOW |
| GL. | GLAZING | WD. | WOOD |
| GYP. | GYPSUM | | |

DRAWING SYMBOLS


GYPSUM BOARD

ABBREVIATIONS:

GYP.BD.

101 DOOR NUMBER (201) WINDOW NUMBER (101) SKYLIGHT NUMBER DRAWING REVISION

1 DETAIL NUMBER AND A 6.02 DRAWING REFERENCE



0'-0" GRADE

-PL---- PROPERTY LINE

Cole Valley Of Carl St Grattan S on Alma St Rivoli St



A 3.01


ELEV NO.

DRAWING REFERENCE

ARCHITECT 1937 HAYES STREET SAN FRANCISCO, CA.94117 415 379 3676

WILLIAM PASHELINSKY

ALTERATIONS 1110 ASHBURY STREET SAN FRANCISCO, CA.

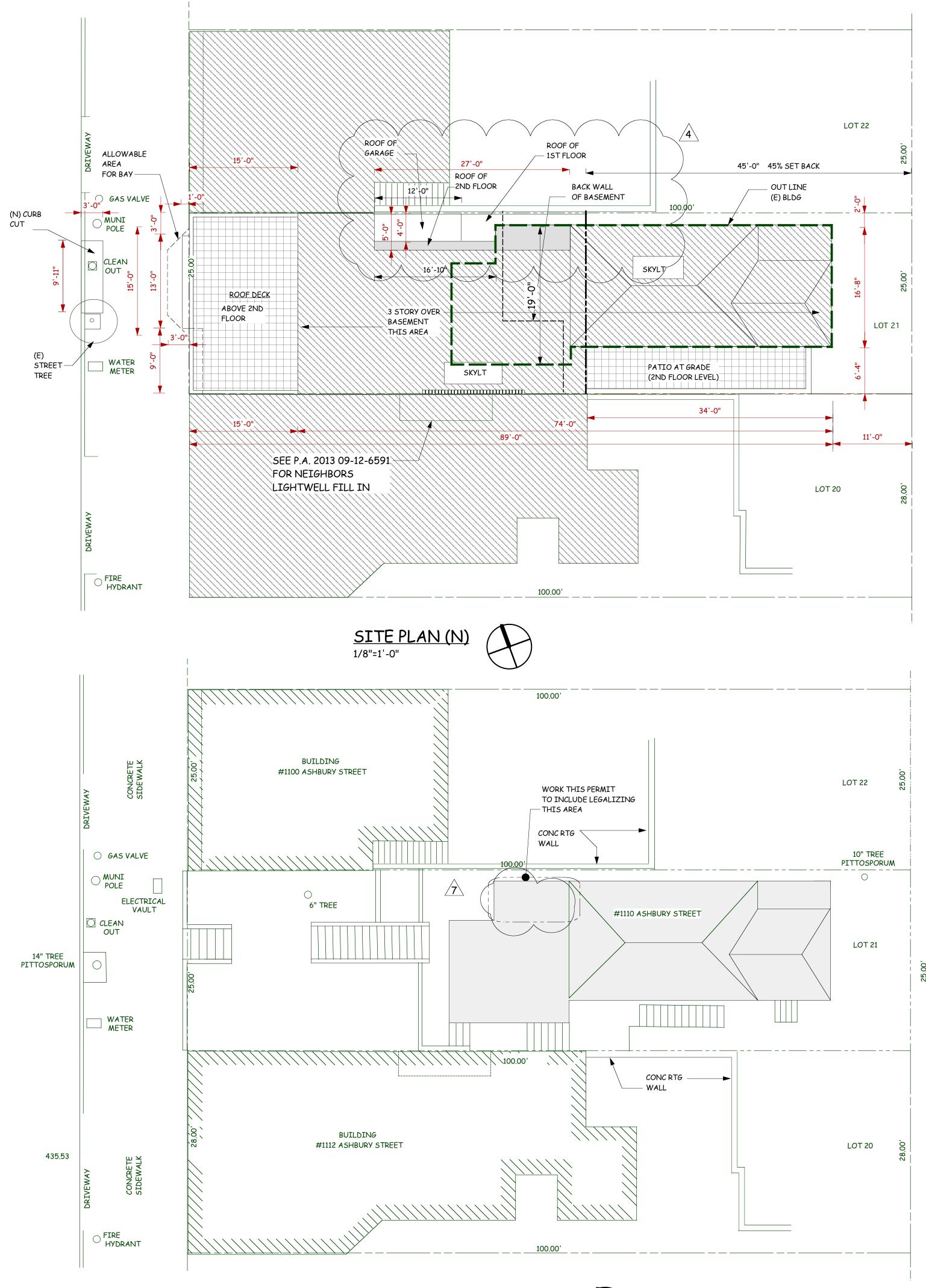


VICINITY MAP

ALL IDEAS, DESIGNS, ARRANGEMENTS AND PLANS AS INDICATED OR REPRESENTED BY THIS DRAWING ARE OWNED BY AND ARE THE PROPERTY OF WILLIAM PASHELINSKY ARCHITECT AND WERE CREATED, EVOLVED AND DEVELOPED FOR USE ON, AND IN CONNECTION WTH THIS SPECIFIC PROJECT. NONE OF THESE IDEAS, DESIGNS, ARRANGEMENTS OF PLANS SHALL BE USED BY OR DISCLOSED TO ANY PERSON, FIRM, OR CORPORATION FOR ANY PURPOSE WHAT SO EVER WITHOUT THE WRITTEN PERMISSION OF WILLIAM PASHELINSKY ARCHITECT

| NO. | DATE | DESCRIPTION | |
|------------|------------------|-------------|--|
| | | | |
| | | | |
| | | | |
| | | | |
| | | | |
| | | | |
| | | | |
| | | | |
| | | | |
| | | | |
| PRO SHE | JECT NO. 2 ET | 013.08 | |







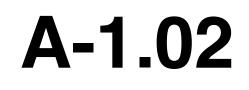


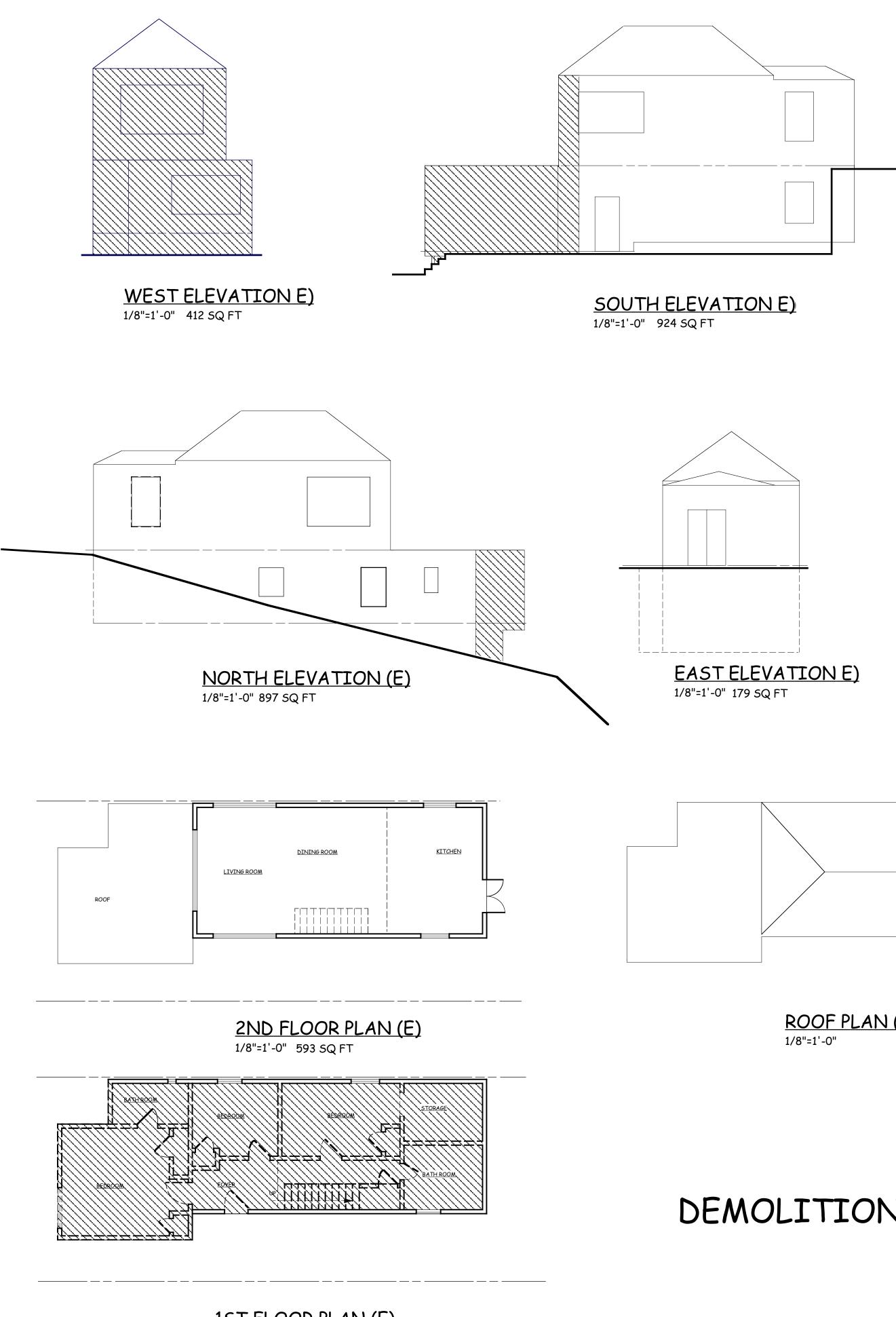
WILLIAM PASHELINSKY ARCHITECT 1937 HAYES STREET SAN FRANCISCO, CA.94117 415 379 3676

ALTERATIONS 1110 ASHBURY STREET SAN FRANCISCO, CA.

ALL IDEAS, DESIGNS, ARRANGEMENTS AND PLANS AS INDICATED OR REPRESENTED BY THIS DRAWING ARE OWNED BY AND ARE THE PROPERTY OF WILLIAM PASHELINSKY ARCHITECT AND WERE CREATED, EVOLVED AND DEVELOPED FOR USE ON, AND IN CONNECTION WTH THIS SPECIFIC PROJECT. NONE OF THESE IDEAS, DESIGNS, ARRANGEMENTS OF PLANS SHALL BE USED BY OR DISCLOSED TO ANY PERSON, FIRM, OR CORPORATION FOR ANY PURPOSE WHAT SO EVER WITHOUT THE WRITTEN PERMISSION OF WILLIAM PASHELINSKY ARCHITECT

| NO. | DATE | DESCRIPTION |
|-----|----------|--------------|
| 1 | 07/05/13 | PLANNING |
| 2 | 09/17/13 | PLANNING REV |
| 3 | 01/06/14 | PLANNING REV |
| 4 | 02/03/14 | PLANNING REV |
| 7 | 02/24/14 | PLANNING REV |
| | | |





1/8"=1'-0" 867 SQ FT

DEMOLITION ANALYSIS

<u>ROOF PLAN (E)</u>

| ELEVATION | EXISTING | DEMOLISH | |
|-----------|-------------|-----------|--|
| NORTH | 897 SQ FT | 70 SQ FT | |
| SOUTH | 924 SQ FT | 235 SQ FT | |
| EAST | 179 SQ FT | | |
| WEST | 412 SQ FT | 412 SQ FT | |
| TOTAL | 2,412 SQ FT | 417 SQ FT | |

29% DEMOLITION VERTICAL ELEMENTS

| FLOOR | EXISTING | DEMOLISH | |
|-----------|-------------|-----------|--|
| 1ST FLOOR | 867 SQ FT | 867 SQ FT | |
| 2ND FLOOR | 593 SQ FT | | |
| ROOF | 854 SQ FT | | |
| TOTAL | 2,301 SQ FT | 879 SQ FT | |

38% DEMOLITION HORIZONTAL ELEMENTS

LLEGEND

EXISTING TO REMAIN



DEMOLISH

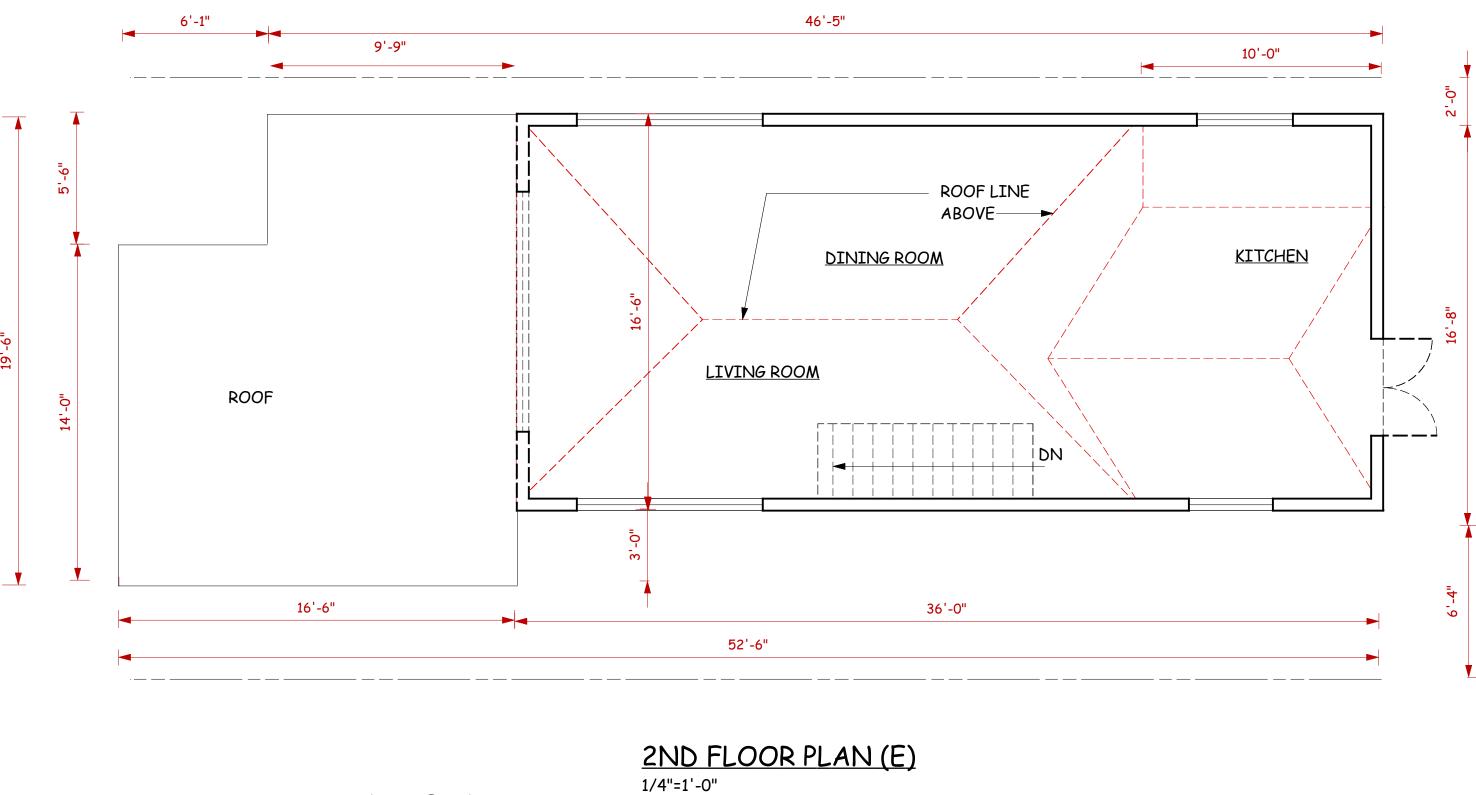
WILLIAM PASHELINSKY ARCHITECT 1937 HAYES STREET SAN FRANCISCO, CA.94117 415 379 3676

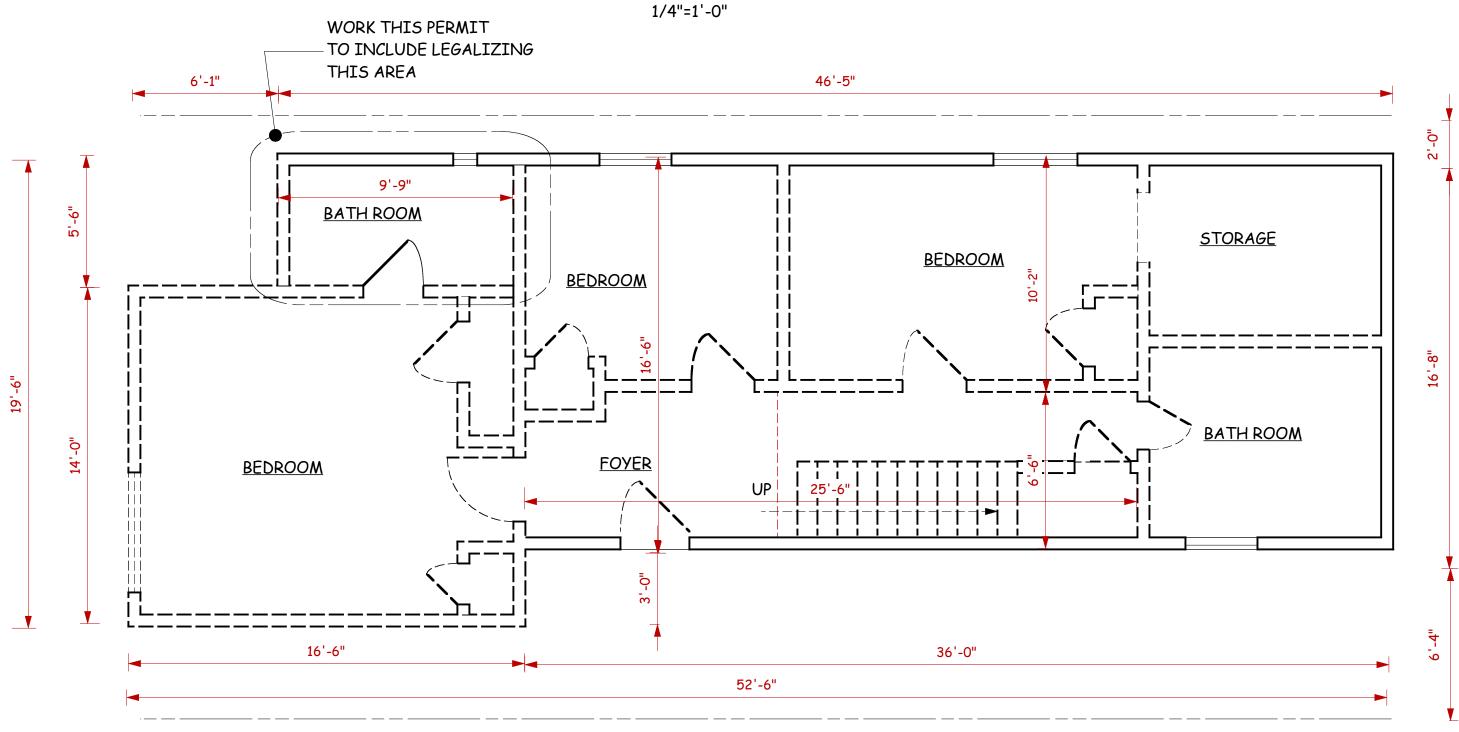
ALTERATIONS 1110 ASHBURY STREET SAN FRANCISCO, CA.

ALL IDEAS, DESIGNS, ARRANGEMENTS AND PLANS AS INDICATED OR REPRESENTED BY THIS DRAWING ARE OWNED BY AND ARE THE PROPERTY OF WILLIAM PASHELINSKY ARCHITECT AND WERE CREATED, EVOLVED AND DEVELOPED FOR USE ON, AND IN CONNECTION WTH THIS SPECIFIC PROJECT. NONE OF THESE IDEAS, DESIGNS, ARRANGEMENTS OF PLANS SHALL BE USED BY OR DISCLOSED TO ANY PERSON, FIRM, OR CORPORATION FOR ANY PURPOSE WHAT SO EVER WITHOUT THE WRITTEN PERMISSION OF WILLIAM PASHELINSKY ARCHITECT

| NO. | DATE | DESCRIPTION |
|-----|-----------|--------------|
| 6 | 2/4/14/14 | PLANNING REV |
| | | |
| | | |
| | | |
| | | |
| | | |
| | | |
| | | |
| | | |







<u>15T FLOOR PLAN (E)</u> 1/4"=1'-0"

WILLIAM PASHELINSKY ARCHITECT 1937 HAYES STREET SAN FRANCISCO, CA.94117 415 379 3676

ALTERATIONS 1110 ASHBURY STREET SAN FRANCISCO, CA.

WALL SCHEDULE

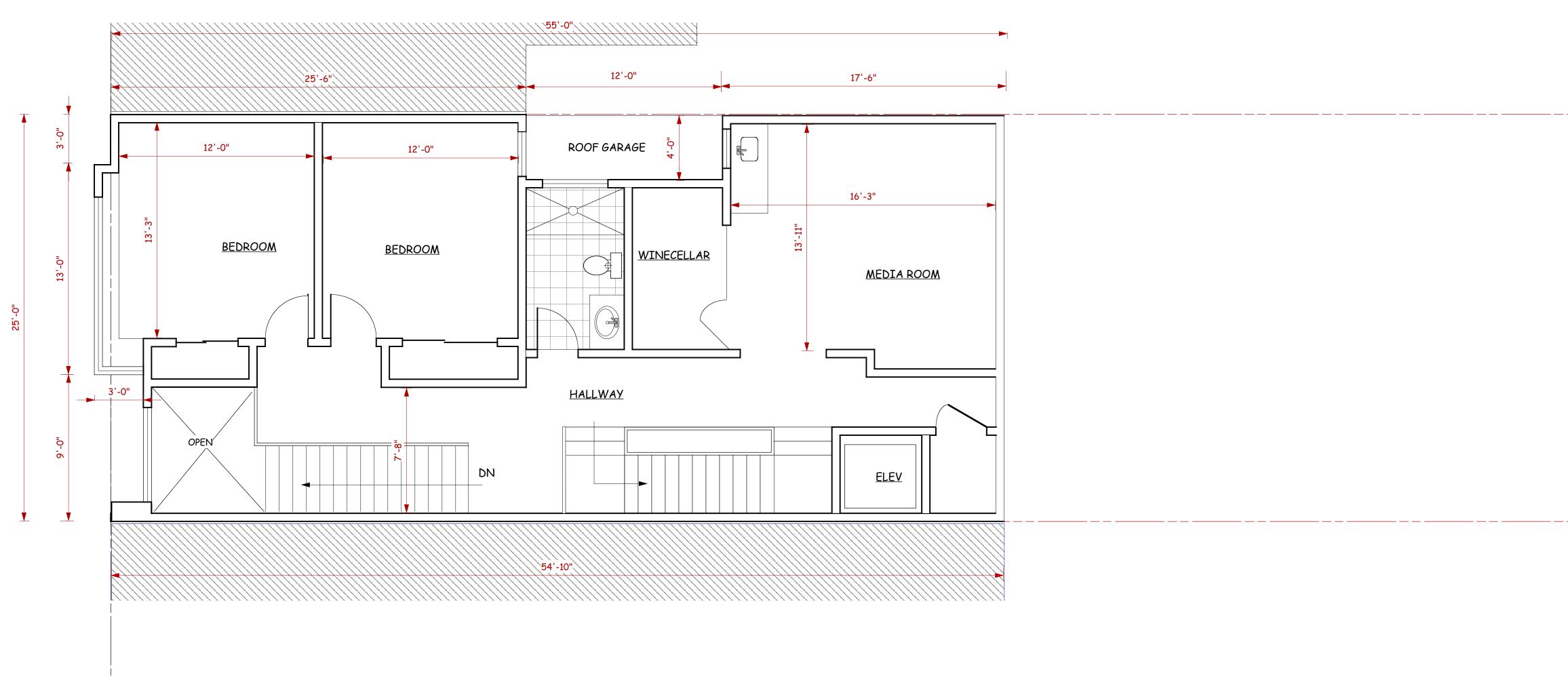
EXISTING:

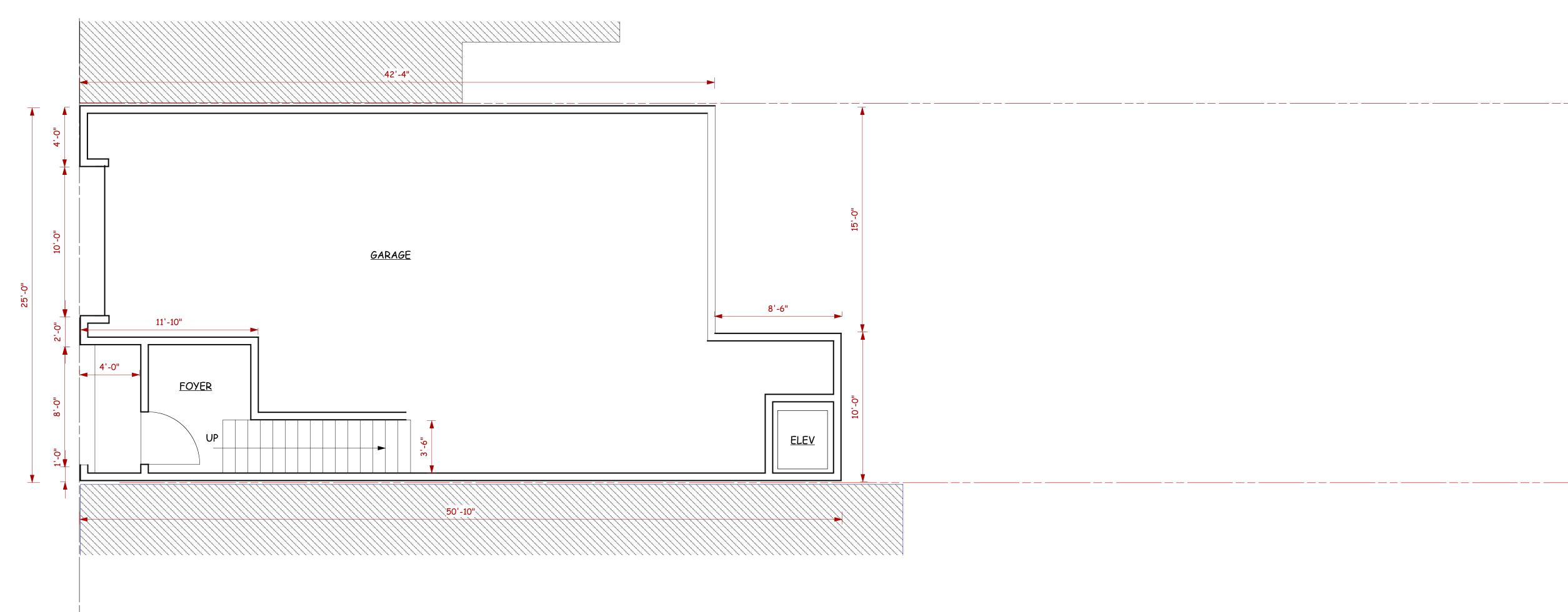
DEMOLISH:

ALL IDEAS, DESIGNS, ARRANGEMENTS AND PLANS AS INDICATED OR REPRESENTED BY THIS DRAWING ARE OWNED BY AND ARE THE PROPERTY OF WILLIAM PASHELINSKY ARCHITECT AND WERE CREATED, EVOLVED AND DEVELOPED FOR USE ON, AND IN CONNECTION WTH THIS SPECIFIC PROJECT. NONE OF THESE IDEAS, DESIGNS, ARRANGEMENTS OF PLANS SHALL BE USED BY OR DISCLOSED TO ANY PERSON, FIRM, OR CORPORATION FOR ANY PURPOSE WHAT SO EVER WITHOUT THE WRITTEN PERMISSION OF WILLIAM PASHELINSKY ARCHITECT

| NO. | DATE | DESCRIPTION |
|-----|---------|--------------|
| 6 | 2/4/14 | PLANNING REV |
| 7 | 2/24/14 | PLANNING REV |
| | | |







<u>1ST FLOOR PLAN (N)</u> 1/4"=1'-0"

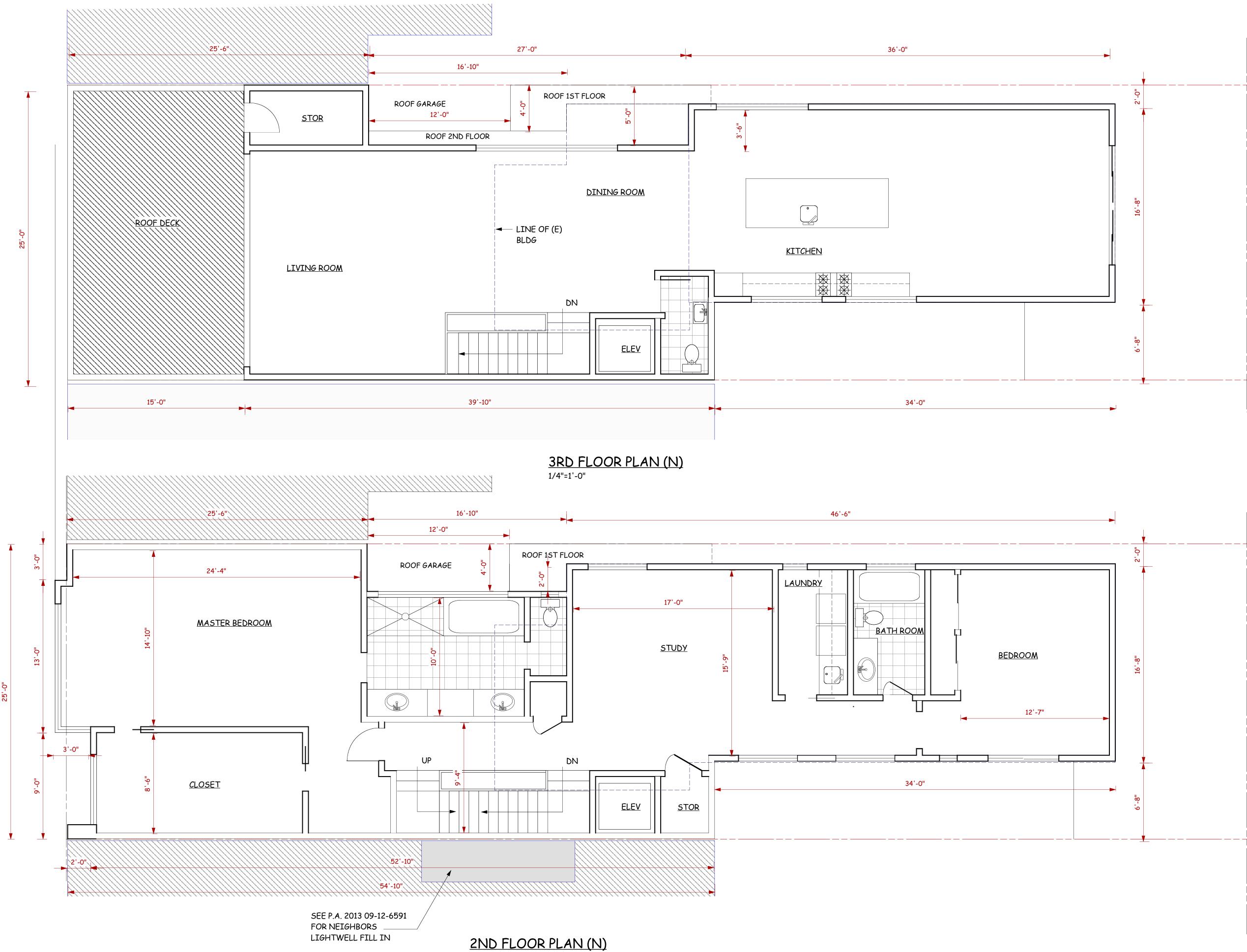
WILLIAM PASHELINSKY **ARCHITECT** 1937 HAYES STREET SAN FRANCISCO, CA.94117 415 379 3676

ALTERATIONS 1110 ASHBURY STREET SAN FRANCISCO, CA.

ALL IDEAS, DESIGNS, ARRANGEMENTS AND PLANS AS INDICATED OR REPRESENTED BY THIS DRAWING ARE OWNED BY AND ARE THE PROPERTY OF WILLIAM PASHELINSKY ARCHITECT AND WERE CREATED, EVOLVED AND DEVELOPED FOR USE ON, AND IN CONNECTION WTH THIS SPECIFIC PROJECT. NONE OF THESE IDEAS, DESIGNS, ARRANGEMENTS OF PLANS SHALL BE USED BY OR DISCLOSED TO ANY PERSON, FIRM, OR CORPORATION FOR ANY PURPOSE WHAT SO EVER WITHOUT THE WRITTEN PERMISSION OF WILLIAM PASHELINSKY ARCHITECT

NO. DATE DESCRIPTION

A-2.02



1/4"=1'-0"


WILLIAM PASHELINSKY ARCHITECT 1937 HAYES STREET SAN FRANCISCO, CA.94117 415 379 3676

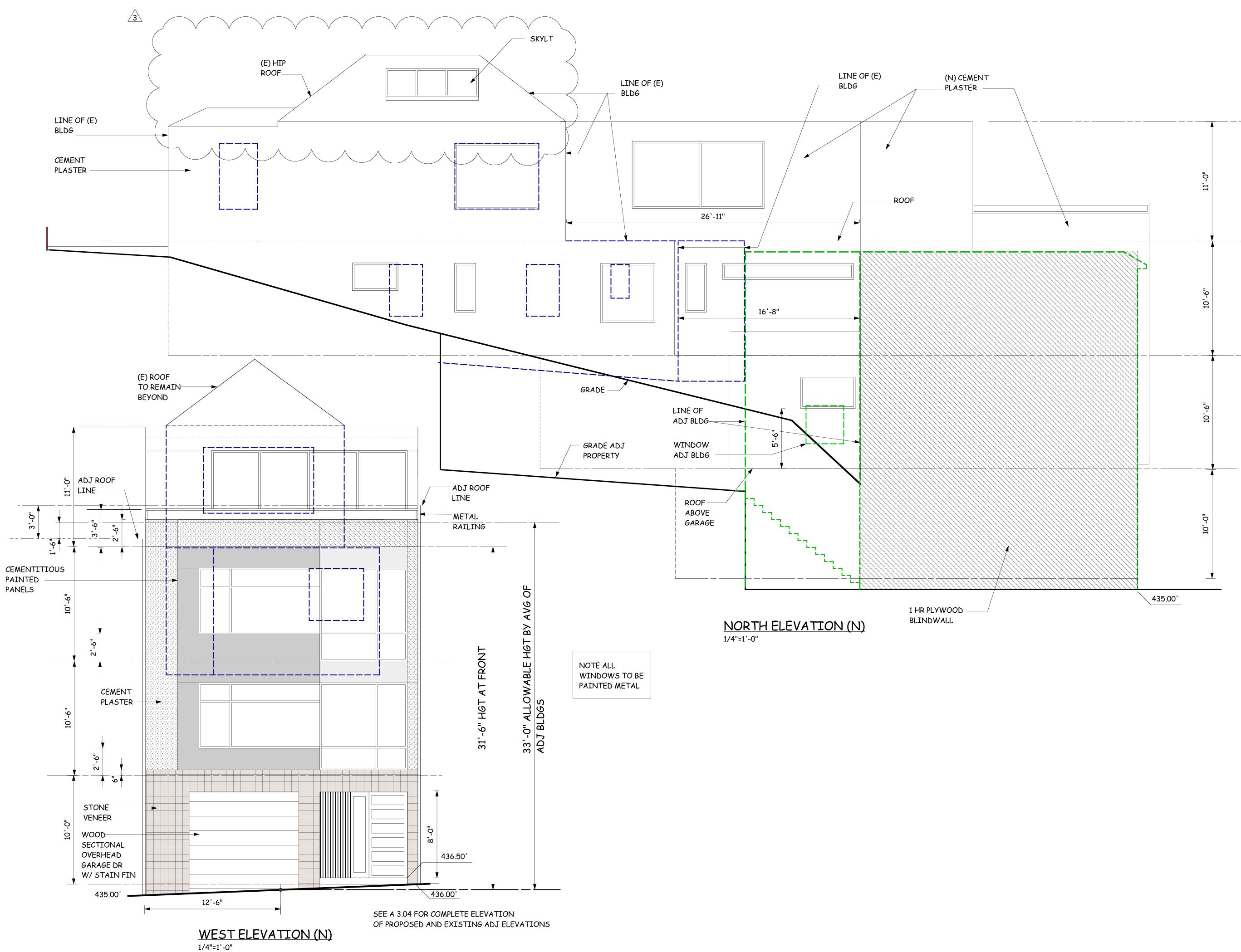
ALTERATIONS 1110 ASHBURY STREET SAN FRANCISCO, CA.

ALL IDEAS, DESIGNS, ARRANGEMENTS AND PLANS AS INDICATED OR REPRESENTED BY THIS DRAWING ARE OWNED BY AND ARE THE PROPERTY OF WILLIAM PASHELINSKY ARCHITECT AND WERE CREATED, EVOLVED AND DEVELOPED FOR USE ON, AND IN CONNECTION WTH THIS SPECIFIC PROJECT. NONE OF THESE IDEAS, DESIGNS, ARRANGEMENTS OF PLANS SHALL BE USED BY OR DISCLOSED TO ANY PERSON, FIRM, OR CORPORATION FOR ANY PURPOSE WHAT SO EVER WITHOUT THE WRITTEN PERMISSION OF WILLIAM PASHELINSKY ARCHITECT

NO. DATE DESCRIPTION








WILLIAM PASHELINSKY ARCHITECT 1937 HAYES STREET SAN FRANCISCO, CA.94117 415 379 3676

ALTERATIONS 1110 ASHBURY STREET SAN FRANCISCO, CA.

ALL IDEAS, DESIGNS, ARRANGEMENTS AND PLANS AS INDICATED OR REPRESENTED BY THIS DRAWING ARE OWNED BY AND ARE THE PROPERTY OF WILLIAM PASHELINSKY ARCHITECT AND WERE CREATED, EVOLVED AND DEVELOPED FOR USE ON, AND IN CONNECTION WTH THIS SPECIFIC PROJECT. NONE OF THESE IDEAS, DESIGNS, ARRANGEMENTS OF PLANS SHALL BE USED BY OR DISCLOSED TO ANY PERSON, FIRM, OR CORPORATION FOR ANY PURPOSE WHAT SO EVER WITHOUT THE WRITTEN PERMISSION OF WILLIAM PASHELINSKY ARCHITECT

| NO. | DATE | DESCRIPTION | |
|-----|----------|--------------|--|
| 2 | 09/17/13 | PLANNING REV | |
| 3 | 01/06/14 | PLANNING REV | |
| | | | |





EAST ELEVATION (N) 1/4"=1'-0"


WILLIAM PASHELINSKY **ARCHITECT** 1937 HAYES STREET SAN FRANCISCO, CA.94117 415 379 3676

ALTERATIONS 1110 ASHBURY STREET SAN FRANCISCO, CA.


ALL IDEAS, DESIGNS, ARRANGEMENTS AND PLANS AS INDICATED OR REPRESENTED BY THIS DRAWING ARE OWNED BY AND ARE THE PROPERTY OF WILLIAM PASHELINSKY ARCHITECT AND WERE CREATED, EVOLVED AND DEVELOPED FOR USE ON, AND IN CONNECTION WTH THIS SPECIFIC PROJECT. NONE OF THESE IDEAS, DESIGNS, ARRANGEMENTS OF PLANS SHALL BE USED BY OR DISCLOSED TO ANY PERSON, FIRM, OR CORPORATION FOR ANY PURPOSE WHAT SO EVER WITHOUT THE WRITTEN PERMISSION OF WILLIAM PASHELINSKY ARCHITECT

| NO. | DATE | DESCRIPTION |
|-----|----------|--------------|
| 3 | 01/06/14 | PLANNING REV |
| | | |
| | | |
| | | |
| | | |
| | | |
| | | |
| | | |
| | | |
| | | |
| | | |
| | | |









EAST (REAR) ELEVATION PROPOSED 3/16"=1'-0"


WILLIAM PASHELINSKY ARCHITECT 1937 HAYES STREET SAN FRANCISCO, CA.94117 415 379 3676

ALTERATIONS 1110 ASHBURY STREET SAN FRANCISCO, CA.

ALL IDEAS, DESIGNS, ARRANGEMENTS AND PLANS AS INDICATED OR REPRESENTED BY THIS DRAWING ARE OWNED BY AND ARE THE PROPERTY OF WILLIAM PASHELINSKY ARCHITECT AND WERE CREATED, EVOLVED AND DEVELOPED FOR USE ON, AND IN CONNECTION WTH THIS SPECIFIC PROJECT. NONE OF THESE IDEAS, DESIGNS, ARRANGEMENTS OF THESE IDEAS, DESIGNS, ARRANGEMENTS OF PLANS SHALL BE USED BY OR DISCLOSED TO ANY PERSON, FIRM, OR CORPORATION FOR ANY PURPOSE WHAT SO EVER WITHOUT THE WRITTEN PERMISSION OF WILLIAM PASHELINSKY ARCHITECT

NO. DATE DESCRIPTION 4 2/3/14 PLANNING REV

A-3.04



WILLIAM PASHELINSKY ARCHITECT 1937 HAYES STREET SAN FRANCISCO, CA.94117 415 379 3676

ALTERATIONS 1110 ASHBURY STREET SAN FRANCISCO, CA.

ALL IDEAS, DESIGNS, ARRANGEMENTS AND PLANS AS INDICATED OR REPRESENTED BY THIS DRAWING ARE OWNED BY AND ARE THE PROPERTY OF WILLIAM PASHELINSKY ARCHITECT AND WERE CREATED, EVOLVED AND DEVELOPED FOR USE ON, AND IN CONNECTION WTH THIS SPECIFIC PROJECT. NONE OF THESE IDEAS, DESIGNS, ARRANGEMENTS OF PLANS SHALL BE USED BY OR DISCLOSED TO ANY PERSON, FIRM, OR CORPORATION FOR ANY PURPOSE WHAT SO EVER WITHOUT THE WRITTEN PERMISSION OF WILLIAM PASHELINSKY ARCHITECT

| NO. | DATE | DESCRIPTION | |
|-----|----------|-------------|---|
| 1 | 08/05/13 | PLANNING | |
| 3 | 01/06/13 | PLANNING | |
| | | | |
| | | | |
| | | | |
| | | | |
| | | | |
| | | | |
| | | | |
| | | | |
| | | | _ |



East side of Ashbury (from left to right)







Applicant's Home







West side of Ashbury (from left to right)



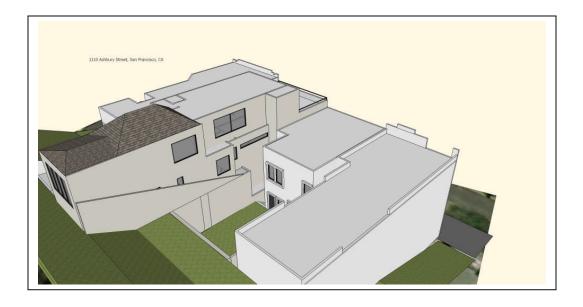




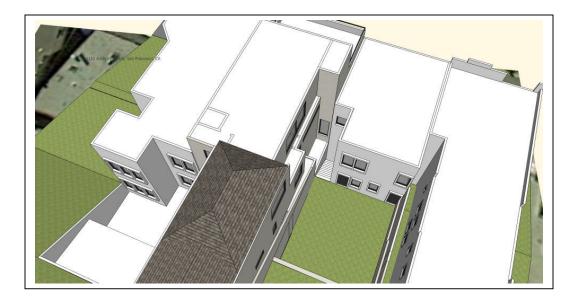






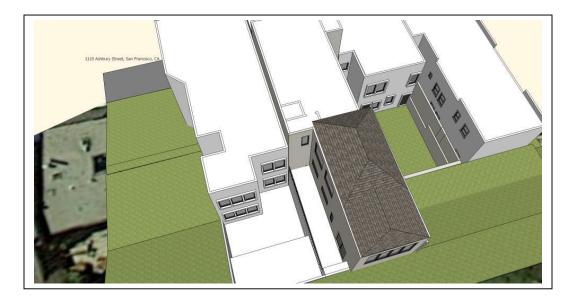














SAN FRANCISCO PLANNING DEPARTMENT

Discretionary Review Full Analysis

HEARING DATE MARCH 27, 2014

| Date: | March 20, 2014 |
|---------------------|---|
| Case No.: | 2013.0314D |
| Project Address: | 1110 Ashbury Street |
| Permit Application: | 2013.04.05.3911 |
| Zoning: | RH-2 (Residential House, Two-Family) |
| | 40-X Height and Bulk District |
| Block/Lot: | 2629/021 |
| Project Sponsor: | Bill Pashelinsky |
| | 197 Hayes Street |
| | San Francisco, CA 94117 |
| Staff Contact: | Jessica Look – (415) 575-6812 |
| | jessica.look@sfgov.org |
| Recommendation: | Do not take DR and approve the project as proposed. |

1650 Mission St. Suite 400 San Francisco, CA 94103-2479

Reception: 415.558.6378

Fax: 415.558.6409

Planning Information: 415.558.6377

PROJECT DESCRIPTION

The proposed project would involve a 2,169-square-foot horizontal and vertical addition to the existing two-story single family residence that is set in the rear of the lot. The proposed project would result in a 3,917-square-foot, 4-bedroom residence.. This addition would expand the existing structure into a larger single-family residence, which would be three stories over a garage on a significant portion of the lot, for a total of 4 floors. The third story would be set back 15 feet from the front property line. The new structure would also include a two-car garage, and feature additions such as a study, a roof deck, two patios, and an elevator. Two skylights would be installed to allow natural light onto the third floor living areas (living room, dining room, and kitchen). Due to the sloping nature of the project site, the proposed garage and first levels would be fully above grade along the front of the building but would be below-grade along the rear of the building.

SITE DESCRIPTION AND PRESENT USE

The project site is located on the eastern side of Ashbury Street, just north of its intersection with Clayton Street, in the city's Haight Ashbury neighborhood. The lot is approximately 25 feet in width and 100 feet in length and was built in the 1900's. The subject parcel is $2,495 \pm$ square feet in size and slopes downward toward the front property line. The existing structure on the project site is a two-story single-family residence located at the rear of the parcel. According to the project architect, the dwelling has 1,748 square feet of habitable space and is 26 feet in height. The existing dwelling has three bedrooms and two bathrooms. The yard in the front of the house is terraced with landscaping and has retaining walls that lead to the entrance.

SURROUNDING PROPERTIES AND NEIGHBORHOOD

The surrounding neighborhood is residential in nature and characterized by a mix of multi-story, single family and multi-family dwellings. The buildings on 1100 block of Ashbury Street, including the subject property, sit upon the lower slope of a small but steep hill of Mount Olympus. The properties on the west side of the street (across the street from the subject property), slope up towards the street. Finally, with the exception of the subject property, the block face on Ashbury Street has a defined visual character of existing buildings that are built up to the front property line. Ashbury Street is partially zoned RH-2 and to the north is zoned RM-1. The block behind the subject property is zoned RH-3.

BUILDING PERMIT APPLICATION NOTIFICATION

| TYPE | REQUIRED PERIOD | NOTIFICATION DATES | DR FILE DATE | DR HEARING DATE | FILING TO HEARING TIME |
|---------------|--------------------|------------------------|--------------|-----------------|------------------------|
| 311 Notice | 30 days | 10/8/2013 11/7/2013 | 11/7/2013 | 3/27/2014 | 140 days |

HEARING NOTIFICATION

| ТҮРЕ | REQUIRED PERIOD | REQUIRED NOTICE DATE | EQUIRED NOTICE DATE ACTUAL NOTICE DATE | |
|---------------|--------------------|----------------------|--|---------|
| Posted Notice | 10 days | 3/17/2014 | 3/17/2014 | 10 days |
| Mailed Notice | 10 days | 3/17/2014 | 3/14/2014 | 14 days |

PUBLIC COMMENT

| | SUPPORT | OPPOSED | NO POSITION |
|--------------------------|---------|---------|-------------|
| Adjacent neighbor(s) | | 1 | |
| Other neighbors on the | | | |
| block or directly across | | 1 | |
| the street | | | |
| Neighborhood groups | | | |

The neighbor at 1096 Ashbury Street in the rear apartment, which is located 2 lots over to the north, sent an email to the Department on 11/26/2013 with concerns of impacts of light to her apartment. The email is attached to this report. At the date of this report, the Department has not received any other public input on this project.

DR REQUESTOR

Michelle Myers, owner/occupant of **1100 Ashbury Street**, a two-story over garage, single family building north of and directly adjacent to the subject building.

DR REQUESTOR'S CONCERNS

Issue #1: As described in the DR application, the DR requestor is concerned that the project does not meet Planning Code Interpretation Section 134: Rear Yard, two buildings on a lot (Effective Date 11/86). In addition, the DR requestor is concerned the proposed building's scale is too large for its site, has excessive lot coverage and does not provide any new open space on the lot.

Issue #2: The DR requestor is concerned that the project does not meet the Residential Design Guidelines in that the proposed project is not articulated to minimize light impacts to the DR requestor's rear yard and creates a "walled in effect".

Issue #3: The DR requestor is concerned that the project is not responsive to the overall neighborhood context and character, specifically lot coverage patterns, height patterns and quality of open spaces.

Issue #4: The DR requestor is concerned that the Section 311 notification plans were sent out without a scale, key dimensions and plans were not legible due to reduced scale of 11 x17 paper size.

Issue #5: The DR requestor is concerned that the project will utilize the existing footprint of an unpermitted room (the addition in question is a 50 square foot bathroom located on the first floor).

PROPOSED ALTERNATIVES

- **1.** As described in the DR application, the DR requestor recommends that the project sponsor design a project with an alternate rear yard location that equals to 45% of the lot, which respects the existing yards of the adjacent properties.
- 2. The DR requestor recommends to setback the new addition away from the property line on the side of the DR requestor to the portion of the existing building. The DR requestor also recommends that the top story of the building (the third floor), should be pushed back so that it aligns with the rear of the building wall of the 1100 Ashbury

Reference the *Discretionary Review Application* for additional information. The *Discretionary Review Application* is an attached document. The DR Requestor has also submitted alternative drawings as part of this packet. Please see DR Requestor Submittals.

PROJECT SPONSOR'S RESPONSE

Issue #1: The project sponsor is proposing a front addition to a single-family house, and the final structure will remain a single structure. As such, a second structure does not exist, and therefore, the Planning Code Interpretation Section 134: Rear Yard, two buildings on a lot (Effective Date 11/86) does not apply. Furthermore, the entire proposed addition is within the buildable area, and no change to the bulk or size of the existing non-conforming structure is proposed. In response to the lot coverage percentage, the project sponsor states that the actual lot coverage is 83% and provides 875 usable open space (both in the rear yard and on decks).

Issue #2: The project sponsor is proposing a design that attempts to minimally impact the light to windows that face the proposed project. This was done by providing setbacks and articulation at the north side of the proposed addition. On the first floor, the proposed addition was notched back 4 x 12 feet from the property line along the DR Requestor's light well. On the second floor, the proposed addition was set back 4 feet from the property line and continuing all the way back to the existing structure. On the third floor, the proposed addition was setback 5 feet from the property line, continuing all the way back to the existing structure. The project's setbacks were designed to minimize the impact of shadow and light reduction to the DR requestor's windows and yard. Finally, the project will remove the existing fence that is currently 4 feet from the DR requestor's kitchen window in an attempt to allow for additional light.

Issue #3: The project sponsor is proposing a design that has open space and is not 100% full lot coverage. In addition, the project sponsor is designing a project that will create and unify a strong building wall by building along the front of the lot.

Issue #4: The project sponsor did not comment on issue #4.

Issue #5: The project sponsor believes that the addition in question is done with proper permits. The project sponsor has provided documentation, including a foundation permit approved by DBI Application number 09603527, which shows the entire front addition. The project sponsor has submitted other permit history as well. Please see Project Sponsor Submittals for further information.

Reference the *Response to Discretionary Review* for additional information. The *Response to Discretionary Review* is an attached document.

PROJECT ANALYSIS

The proposed project would result in a 3,917 square-foot, 4-bedroom single-family residence, which would expand the existing structure into a larger single-family residence. This proposed project would be three stories over a garage on the majority of the lot. There is no building expansion in the required rear yard. The third story has been set back 15 feet from the front property line to not impact the street with excessive building height. The new structure would also include a two-car garage. Due to the topography of the project site, the proposed garage and first levels would be fully above grade along the front of the building but would be below-grade along the rear of the building. Per Planning Code Section 135, the usable open space requirements for 1 dwelling unit in RH-2 if private is 125 square feet. The project currently has 275 square feet of code complying open space in the rear of the building as well as 375 square feet located on the roof deck above the 2nd floor.

The project proposes side notching at the property line to the north, which should be reviewed closely in relationship with the existing building envelope. On the first floor, the proposed addition will be notched back 4 x 12 feet from the property line along the DR Requestor's yard. The roof of the garage would be below this 1st floor notch. On the second floor, the proposed addition will be set back 4 feet from the property line and continuing all the way back to the existing structure. This notching would result in portions of the roof of the garage and roof of the 1st floor to be exposed. On the third floor, the proposed addition is proposed to be setback 5 feet from the property line, continuing all the way back to the

existing structure. Again, below the third floor setback, portions of the roof of the garage and both the first and second floors roofs would be exposed. This is illustrated on the proposed floor plans and through the enclosed renderings provided by the project sponsor.

Due to the unusual circumstances that the existing building is a noncomplying structure within the required rear yard, the project does not build within the required rear yard. As such the existing pattern of mid-block open space will not be affected by this project.

The proposed building also complies with the height requirements of the Planning Code. In addition, based on shadow studies provided by the project sponsor, the project will not result in substantial negative impacts on light to the adjacent properties. In an attempt to further reduce any impacts to light and shadow to the property to the north, the building provides various setbacks at the site of the property's rear side setback. In addition, the project's adjacent neighbor to the south has an approved building permit 2013.09.12.6591 for infill of their light well; therefore the building expansion will not have impacts on light to 1112 Ashbury Street.

It was brought to the Department's attention, that part of the front portion of the building may not have been constructed without the permit getting reviewed through the Planning Department. The front portion in question is the bathroom (5 feet by 10 feet) that is located on the 1st floor as shown on Sheet A-1.02 and A-2.01. This issue along with permit history has been reviewed by the Zoning Administrator who has determined that the permit history is inconclusive and thus the existing permit will include legalizing this addition. This portion of the building was also brought back to review through the Residential Design Team, which approved the bathroom addition in context of the Residential Design Guidelines. Department staff has requested all available building permit history from DBI and can be submitted by request.

Furthermore, the DR requestor is concerned that the project does not comply with an existing interpretation of Sections 134 and 135 (Effective date 3/2010) which states:

The existence of a building within the rear yard could allow for expansion within the buildable area that would result in excessive overall lot coverage, up to 100 percent. This is contrary to the General Plan and the principles of the Planning Code with respect to lot coverage. In such cases, the Zoning Administrator shall require open space to be provided elsewhere on the site. The requirement would be based on established patterns of adjacent development and would be equivalent to the area that would otherwise be provided by a rear yard equal to 25% of lot depth or 15 feet times rear lot width, whichever is greater. In order to count towards the standard, the space would have to meet the minimum dimension requirements for open space of Section 135(f). The Zoning Administrator shall consider lot coverage which does not meet these requirements on a case by case basis and may approve them administratively, or require a variance.

The Zoning Administrator has reviewed this project and determined that the project meets the requirements of this interpretation. The amount of open space required per this code interpretation would be 375 square feet (15 times rear lot width of 25 feet). The project complies with the minimum dimension requirements of Section 135(f). The roof deck provided on the 2nd floor is approximately 375 square feet with dimensions of 25 by 15 feet and the open space in the rear yard is approximately 275 square feet with dimensions of approximately 25 x 11 feet. Therefore, the total amount of open space is

meets the requirement of Section 135 (f). Finally, it should be noted, that within the current code, there is no lot coverage controls in RH Districts, as lot coverage is maintained through setbacks.

ENVIRONMENTAL REVIEW

The Department has determined that the proposed project is exempt from environmental review, pursuant to CEQA Guideline Sections 15301(e)(2)).

RESIDENTIAL DESIGN TEAM REVIEW

While this project is unique due to grade and much of the existing building is set back in the rear of the lot, the Department has determined that with the existing tools of our Residential Design Guidelines and Zoning, the proposed dwelling's form and scale are designed to be compatible with neighborhood character and for the site. The proposed building's scale and form at the front building wall is compatible with that of the surrounding buildings. The two adjacent properties are both three stories and the building's top floor (4th floor) will be setback 15-feet from the front building wall to maintain the existing scale at the street. By making these modifications, the visibility of the upper floor (4th floor) is limited from the street, and the upper floor appears subordinate to the primary façade.

In addition, the Residential Design Team (RDT) reviewed the project on December 11, 2013 upon receipt of the Discretionary Review application in regards to the DR requestor's concerns. The team determined that the proposed side setback is sufficient with regard to the residential design guidelines as the project provides continued light and air access via a side setback similar to a matching lightwell. In addition, the RDT found that the upper story appears appropriate per the guidelines as a side setback is provided against the rear yard of the DR requestor and the depth of the addition is approximately at the same depth as the adjacent building to the south. RDT did find that there are exceptional and extraordinary circumstances to the project since the existing building is a noncomplying structure within the rear yard and the topography of the site and thus warrants a full analysis.

Under the Commission's pending DR Reform Legislation, this project <u>would</u> be referred to the Commission, as this project involves exceptional and extraordinary circumstances.

BASIS FOR RECOMMENDATION

- The project complies with the Planning Code, in particular Planning Code Interpretation 134+135. The proposed addition is within the buildable area and meets all applicable sections of the code including open space and building height.
- The project complies with the Residential Design Guidelines as determined by the Residential Design Team. The project provides adequate side spacing to the adjacent property to the north of various levels of the dwelling unit and finally unifies the building wall on Ashbury Street.

RECOMMENDATION:

Do not take DR and approve the project as proposed.

Attachments:

Block Book Map Sanborn Map Zoning Map Aerial Photographs Site Photos Certificate of Determination – Exemption from Environmental Review Preservation Team Review Form Section 311 Notice DR Application Response to DR Application dated 12/18/2013 Public Comment Reduced Plans

Project Sponsor Submittals

3-D Rendering Shadow Study Letter regarding the legality of the bathroom addition dated 12/18/2013

DR Requestor Submittals

Letter to the Commissioners Alternative Proposals Shadow Study

Design Review Checklist

NEIGHBORHOOD CHARACTER (PAGES 7-10)

| QUESTION | |
|--------------------------------------|---|
| The visual character is: (check one) | |
| Defined | |
| Mixed | X |

Comments: The neighborhood character is mixed with two to four story structures that were constructed between 1930s -1950s.

SITE DESIGN (PAGES 11 - 21)

| QUESTION | YES | NO | N/A |
|---|-----|----|-----|
| Topography (page 11) | | | |
| Does the building respect the topography of the site and the surrounding area? | X | | |
| Is the building placed on its site so it responds to its position on the block and to the placement of surrounding buildings? | x | | |
| Front Setback (pages 12 - 15) | | | |
| Does the front setback provide a pedestrian scale and enhance the street? | | | x |
| In areas with varied front setbacks, is the building designed to act as transition | | | x |
| between adjacent buildings and to unify the overall streetscape? | | | ^ |
| Does the building provide landscaping in the front setback? | | | X |
| Side Spacing (page 15) | | | |
| Does the building respect the existing pattern of side spacing? | | | X |
| Rear Yard (pages 16 - 17) | | | |
| Is the building articulated to minimize impacts on light to adjacent properties? | X | | |
| Is the building articulated to minimize impacts on privacy to adjacent properties? | X | | |
| Views (page 18) | | | |
| Does the project protect major public views from public spaces? | | | X |
| Special Building Locations (pages 19 - 21) | | | |
| Is greater visual emphasis provided for corner buildings? | | | X |
| Is the building facade designed to enhance and complement adjacent public spaces? | | | x |
| Is the building articulated to minimize impacts on light to adjacent cottages? | | | X |

Comments: The project conforms to the Residential Design Guidelines because the new addition has been designed to have a stepped back form to reduce mass at the street and provides articulation to minimize light and shadow to adjacent properties.

BUILDING SCALE AND FORM (PAGES 23 - 30)

| QUESTION | YES | NO | N/A |
|---|-----|----|-----|
| Building Scale (pages 23 - 27) | | | |
| Is the building's height and depth compatible with the existing building scale at | x | | |
| the street? | Λ | | |
| Is the building's height and depth compatible with the existing building scale at | | | v |
| the mid-block open space? | | | ~ |
| Building Form (pages 28 - 30) | | | |
| Is the building's form compatible with that of surrounding buildings? | x | | |
| Is the building's facade width compatible with those found on surrounding | x | | |
| buildings? | ~ | | |
| Are the building's proportions compatible with those found on surrounding | x | | |
| buildings? | Λ | | |
| Is the building's roofline compatible with those found on surrounding buildings? | X | | |

Comments: The project conforms to the Residential Guidelines because the buildings height is 31-feet, 6 inches, its width 25 feet, and the proportions and form are compatible with the surrounding buildings. The existing building is already set at the rear of the lot and as such, could be argued impacts the midblock open space.

ARCHITECTURAL FEATURES (PAGES 31 - 41)

| QUESTION | YES | NO | N/A |
|---|-----|----|-----|
| Building Entrances (pages 31 - 33) | | | |
| Does the building entrance enhance the connection between the public realm of | x | | |
| the street and sidewalk and the private realm of the building? | • | | |
| Does the location of the building entrance respect the existing pattern of building | x | | |
| entrances? | λ | | |
| Is the building's front porch compatible with existing porches of surrounding | | | x |
| buildings? | | | λ |
| Are utility panels located so they are not visible on the front building wall or on | | | x |
| the sidewalk? | | | ~ |
| Bay Windows (page 34) | | | |
| Are the length, height and type of bay windows compatible with those found on | x | | |
| surrounding buildings? | λ | | |
| Garages (pages 34 - 37) | | | |
| Is the garage structure detailed to create a visually interesting street frontage? | X | | |
| Are the design and placement of the garage entrance and door compatible with | x | | |
| the building and the surrounding area? | Α | | |
| Is the width of the garage entrance minimized? | X | | |
| Is the placement of the curb cut coordinated to maximize on-street parking? | X | | |
| Rooftop Architectural Features (pages 38 - 41) | | | |
| Is the stair penthouse designed to minimize its visibility from the street? | | | X |

| Are the parapets compatible with the overall building proportions and other | | x |
|---|--|---|
| building elements? | | Л |
| Are the dormers compatible with the architectural character of surrounding | | v |
| buildings? | | Λ |
| Are the windscreens designed to minimize impacts on the building's design and | | * |
| on light to adjacent buildings? | | Х |

Comments: The project conforms to the Residential Design Guidelines because the building's entrance connects the public realm of the street and sidewalk with the private realm of the building, the placement of the garage entrance and door are compatible with the surrounding area, and width of the garage entrance is minimized to ten feet.

BUILDING DETAILS (PAGES 43 - 48)

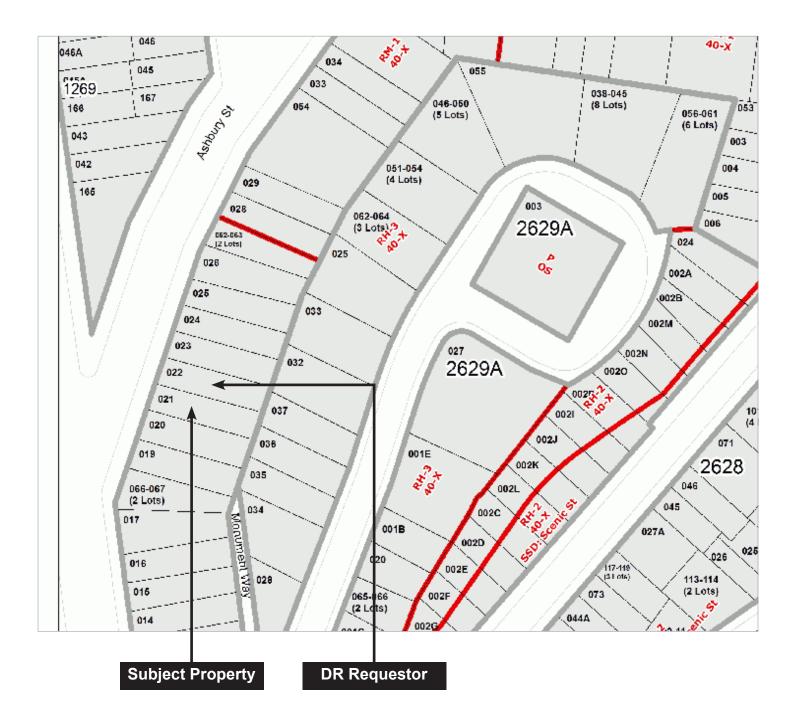
| QUESTION | YES | NO | N/A |
|--|-----|----|-----|
| Architectural Details (pages 43 - 44) | | | |
| Are the placement and scale of architectural details compatible with the building and the surrounding area? | x | | |
| Windows (pages 44 - 46) | | | |
| Do the windows contribute to the architectural character of the building and the neighborhood? | x | | |
| Are the proportion and size of the windows related to that of existing buildings in the neighborhood? | x | | |
| Are the window features designed to be compatible with the building's architectural character, as well as other buildings in the neighborhood? | x | | |
| Are the window materials compatible with those found on surrounding buildings, especially on facades visible from the street? | x | | |
| Exterior Materials (pages 47 - 48) | | | |
| Are the type, finish and quality of the building's materials compatible with those used in the surrounding area? | x | | |
| Are the building's exposed walls covered and finished with quality materials that are compatible with the front facade and adjacent buildings? | x | | |
| Are the building's materials properly detailed and appropriately applied? | X | | |

Comments: The project conforms to the Residential Design Guidelines because the proportion, size and material of the windows relate to that of existing buildings in the neighborhood and contribute to the architectural character. The combination of stone veneer and cement plaster are compatible with those used in the surrounding area, and the exposed side walls are finished with cement plaster.

Attachments

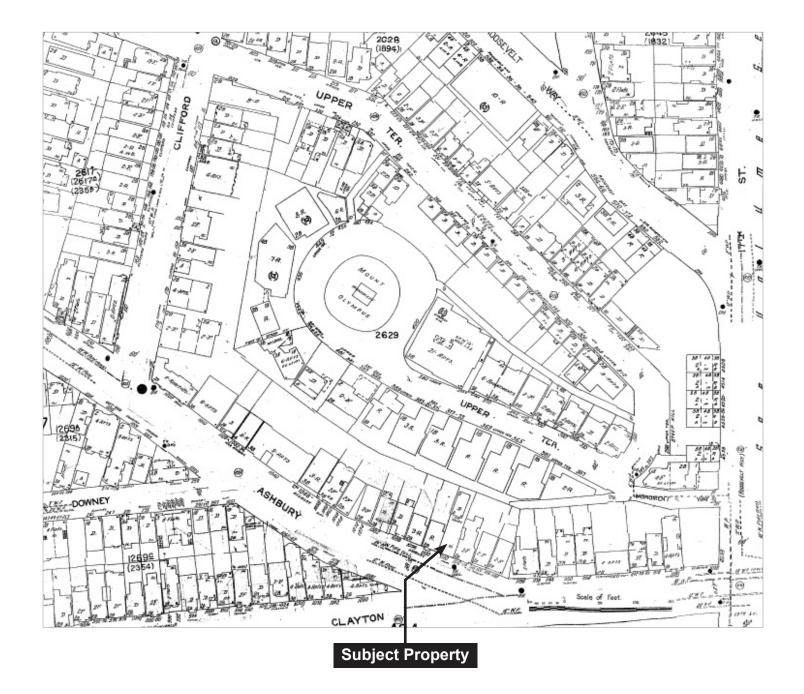
SAN FRANCISCO PLANNING DEPARTMENT Discretionary Review - Full Analysis **Case Number 2013.0314D** 1110 Ashbury Street

Block Book Map



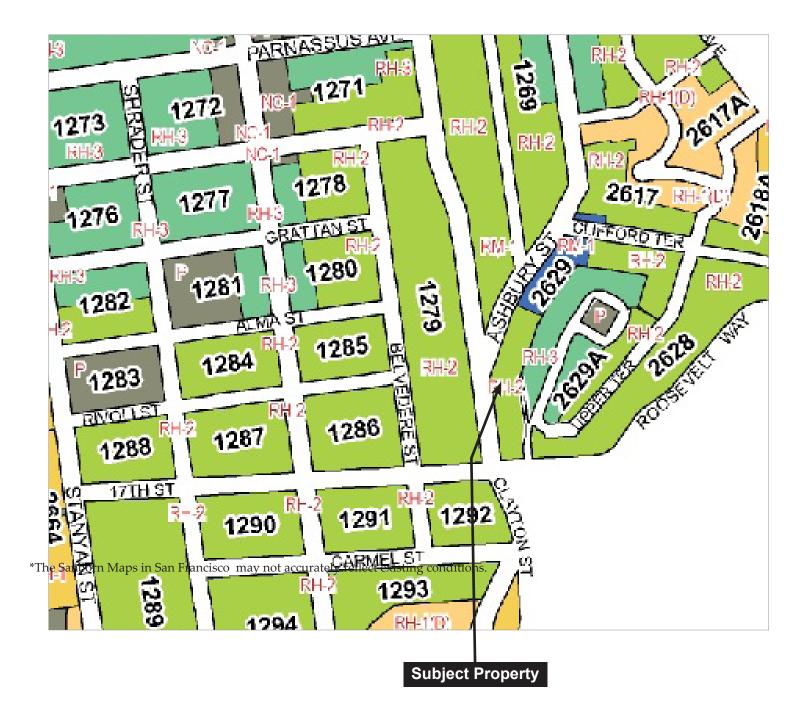
SAN FRANCISCO PLANNING DEPARTMENT Discretionary Review - Full Analysis **Case Number 2013.0314D** 1110 Ashbury Street

Sanborn Map



^{*}The Sanborn Maps in San Francisco may not accurately reflect existing conditions.

Zoning Map



SAN FRANCISCO PLANNING DEPARTMENT Discretionary Review - Full Analysis **Case Number 2013.0314D** 1110 Ashbury Street

Aerial Map



Subject Property

Site Photos





DR Requestor's Side Windows





Subject Property



SAN FRANCISCO PLANNING DEPARTMENT

Certificate of Determination Exemption from Environmental Review

| Case No.: | 2013.0314E |
|------------------|---|
| Project Title: | 1110 Ashbury Street |
| Zoning: | RH-2 (Residential – House, Two Family) Use District |
| | 40-X Height and Bulk District |
| Block/Lot: | 2629/021 |
| Lot Size: | 2,495 square feet |
| Project Sponsor: | Ty Bash – (415) 515-5003 |
| Staff Contact: | Tania Sheyner – (415) 575-9127 |
| | Tania.Sheyner@sfgov.org |

1650 Mission St. Suite 400 San Francisco, CA 94103-2479

Reception: 415.558.6378

Fax: 415.558.6409

Planning Information: 415.558.6377

PROJECT DESCRIPTION:

The project site is located on the eastern side of Ashbury Street, just north of its intersection with Clayton Street, in the city's Haight Ashbury neighborhood. The subject parcel is 2,495 square feet in size and slopes downward toward the west. The existing structure on the project site is a two-story single-family residence, encompassing 1,472 square feet of space and spanning 26 feet in height. The proposed project would involve a 2,502-square-foot horizontal and vertical addition to the existing four-bedroom residence (built circa 1900), as well as interior renovations. [Continued on the following page.]

EXEMPT STATUS:

Categorical Exemption, Class 1 (California Environmental Quality Act (CEQA) Guidelines Section 15301(e)(2))

REMARKS:

See next page.

DETERMINATION:

I do hereby certify that the above determination has been made pursuant to State and local requirements.

Sarah B. Jones

Acting Environmental Review Officer

cc: Ty Bash, Project Sponsor Jessica Look, Current Planning Jonathan Lammers, Preservation Planner

July 15, 2013 Date

Supervisor Scott Wiener, District 8 Virna Byrd, M.D.F.

PROJECT DESCRIPTION (continued):

The proposed project would result in a 3,974-square-foot, 4-bedroom residence, expanding the existing structure into a larger single-family residence, which would be three stories over a garage on the majority of the lot (the third story would be set back 15 feet from the front property line). The new structure would also include a two-car garage that would be able to accommodate two vehicles, and additions such as a study, a roof deck, two patios, and an elevator. Two skylights would be installed to allow natural light onto the third floor living areas (living room, dining room, and kitchen). The project would also include a new roof, exterior cladding and fenestration, and mechanical, electrical and plumbing work. Due to the sloping nature of the project site, the proposed garage and first levels would be fully above grade along the front of the building but would be below-grade along the rear of the building. The maximum depth of excavation for the project is approximately 11 feet.

REMARKS:

Historical Resources. A property may be considered a historic resource if it meets any of the criteria related to events, persons, architecture, or prehistory that make it eligible for listing in the California Register of Historical Resources, or if it is considered a contributor to a potential historic district. The Planning Department's Preservation staff evaluated the subject property to determine whether the existing structure on the project site is a historical resource as defined by CEQA.¹

According to property records (and as summarized in the Department's Preservation Team Review Form), the existing building at 1110 Ashbury Street is a wood-frame dwelling constructed in 1909 for Horace Shutts, a dairy salesman, and his wife Nellie Shutts. The building was one of the earliest residences constructed in the immediate area, which was subdivided as part of Adolph Sutro's Park Lane Tract. Alterations in 1950 resulted in a one-story, flat-roofed addition and the removal of the front porch.

Based on Planning Department Preservation staff evaluation, the building does not retain integrity to its original construction, and the addition does not appear architecturally significant in its own right. The structure also does not appear to contribute to a historic district. It is not architecturally significant, and does not appear to be associated with significant events or persons such that it would qualify as a historic resource under CEQA.

Archeological Resources. The proposed project would excavate to a depth of up to 11 feet to accommodate the proposed garage and first floor additions. Although the project site is not located in an archeologically sensitive area, given the proposed depth of excavation, a review of the project by the Department's archeologist was required to assess potential impacts with respect to archeological resources. This review concluded that the proposed project is unlikely to result in any archeological disturbances.

Geotechnical. The Planning Department's records show that the property is not in a landslide or liquefaction zone; however the structure is located on a slope of approximately 20 percent or more. A

¹ San Francisco Planning Department, *Preservation Team Review Form*, 1110 Ashbury Street, June 17, 2013. This report is available for review as part of Case No. 2013.0314E.

geotechnical investigation was conducted for the property at 1110 Ashbury Street² and notes that the residence slopes downward toward the northwest at an average inclination of about 3:1 (horizontal:vertical). Based on the borings conducted, the project site is underlain by firm to hard, lean clay with varying amounts of sand to the maximum depth explored of 7.5 feet. No groundwater was encountered in the borings. The geotechnical report concludes that the project site is suitable for the proposed project, noting that the primary geotechnical issues of concern are ensuring an adequate foundation support and seismic shaking and related effects during earthquakes. These items are addressed below.

Foundation Support. The Geotechnical Investigation recommended that the project be supported on a conventional spread footing foundation bearing in competent earth materials. A mat foundation may be used as an alternative if the spread footings are expected to cover a substantial portion of the building area. Drilled piers may be used to support the project or for shoring and underpinning, if required.

Seismic Hazards. Because the project site does not lie within the Alquist-Priolo earthquake Fault Zone as defined by the California Division of Mines and Geology, the potential risk for damage to improvements at the site due to surface rupture from faults is low. Moreover, compliance with the Building Code would reduce potential impacts related to earthquake shaking. The project site does not lie within a liquefaction potential zone, and the earth materials encountered in the performed borings were not subject to liquefaction; thus, the project would have low potential for impacts related to liquefaction, and consequently, it would also have low potential for impacts related to lateral spreading.³ Furthermore, the project has a low potential to result in densification,⁴ as earth materials subject to densification do not exist beneath the site in sufficient thickness to cause this potential impact.

The project site lies within an area of potential earthquake-induced landsliding, as mapped by the California Division of Mines and Geology for the City and County of San Francisco. While the geotechnical report notes that there is some potential for ground displacement, it further states that such potential is relatively low and that the proposed project would likely reduce this potential by improving site drainage and by adding rigidity within the slope with the proposed structural improvements.

The Geotechnical Report provided specific technical recommendations and requirements concerning site preparation and grading, seismic design, foundations, retaining walls, slab-on-grade floors and exterior flatwork, and site drainage. The report ultimately concluded that the project site is suitable to support the proposed project, provided that its recommendations are incorporated into the design and construction of the proposed project. The sponsor has agreed to implement the recommendations of the geotechnical report into the final project design, subject to final review and permitting by the Department of Building Inspection.⁵

The San Francisco Building Code ensures the safety of all new construction in the City. Decisions about appropriate foundation and structural design are considered as part of the Department of Building

² Earth Mechanics Consulting Engineers, Geotechnical Investigation, Planned Improvements at 1110 Ashbury Street, San Francisco, California, March 1, 2013. This report is available for review as part of Case No. 2013.0314E.

³ Lateral spreading or lurching is generally caused by liquefaction of marginally stable soils underlying gentle slopes.

⁴ Densification generally occurs in clean, loose granular soils during earthquake shaking, resulting in seismic settlement and differential compaction.

⁵ Letter from Ty Bash (Project Sponsor) to Tania Sheyner, Planning Department, July 2, 2013. This document is available for review at the Planning Department, 1650 Mission Street, Suite 400, in Case File No. 2013.0314E.

Inspection (DBI) permit review process. Prior to issuing a building permit for the proposed project, the DBI would review the geotechnical report to ensure that the security and stability of adjoining properties and the subject property is maintained during and following project construction. Therefore, potential damage to structures from geologic hazards on the project site would be addressed through compliance with the San Francisco Building Code.

Exemption Class. Under CEQA State Guidelines Section 15301(e)(2), or Class 1(e)(2), additions to existing structures of up to 10,000 sf are exempt from environmental review provided that the project is located in an area where all public services and facilities are available and the area is not environmentally sensitive. The proposed project would increase the existing 1,472 square foot floor area by 2,502 square feet to about 3,974 square feet, substantially less than 10,000 square feet. In addition, the project site does not provide habitat for any sensitive species and is located in an urbanized area where all public services and facilities are available. Therefore, the proposed project would be exempt from environmental review under Class 1.

Summary. CEQA State Guidelines Section 15300.2 states that a categorical exemption shall not be used for an activity where there is a reasonable possibility that the activity will have a significant effect on the environment due to unusual circumstances. There are no unusual circumstances surrounding the current proposal that would suggest a reasonable possibility of a significant effect. The proposed project would not have significant geotechnical, historical, or archeological resource impacts. The proposed project would have no other significant environmental effects. The project would be exempt under the above-cited classification. For the above reasons, the proposed project is appropriately exempt from environmental review.



SÂN FRANCISCO PLANNING DEPARTMENT

PRESERVATION TEAM REVIEW FORM

| Preservati | on Team Meeting Dat | e: 6/5/2013 | Date of Form Con | npletion 6/6/2 | 2013 | Suite 400 San Francisco CA 94103-24 |
|------------|---|--------------------------|---|------------------|----------------|---|
| PROJECT | INFORMATION: | | | | | Reception: |
| Planner: | Planner: Address: | | | | | 415.558.637 |
| Jonathan L | onathan Lammers 1110 Ashbury Street | | | | | |
| Block/Lot: | | Cross Streets; | | | | 415.558.640 |
| 2629/021 | | Clayton Street & | Clifford Terrace | | | Planning |
| CEQA Cat | egory: | Art. 10/11: | BPA/C | ase No.: | | Information: 415.558.63 |
| В | | | 2013.03 | 314E | | |
| PURPOSE | OF REVIEW: | | PROJECT DESCRI | PTION: | | |
| ●CEQA | C Article 10/11 | O Preliminary/PIC | Alteration | C Demo/Ne | w Construction | |
| DATE OF P | LANS UNDER REVIEW: | not dated | | | | |
| PROJECT | ISSUES: | | | | | |
| 🔀 ls th | ne subject Property an e | eligible historic resour | rce? | | | |
| If so | o, are the proposed chai | nges a significant imp | bact? | | | |
| Additior | nal Notes: | | | | |] |
| | | | | | | |
| PRESERV | ATION TEAM REVIEW: | | | | | |
| Historic R | esource per CEQA | | CY | es 💽 No | * * |] |
| | Individual | | Histori | c District/Conte | ext | |
| Califor | ty is individually eligible nia Register under one o ng Criteria: | | Property is eligible Register Historic Di more of the followi | strict/Context u | | |
| Criterio | on 1 - Event: | C Yes No | Criterion 1 - Event: | C | Yes 💿 No | |
| Criterio | on 2 -Persons: | C Yes No | Criterion 2 -Persons | s: C | Yes 💿 No | |
| Criterio | on 3 - Architecture: | C Yes ⊙ No | Criterion 3 - Archite | ecture: C | Yes 💿 No | |
| Criterio | on 4 - Info. Potential: | C Yes ⊙ No | Criterion 4 - Info. Po | otential: C | Yes 💿 No | |
| Period | of Significance: | | Period of Significan | ice: | | |

Contributor CNon-Contributor

1650 Mission St. '9

8

9

7

| Complies with the Secretary's Standards/Art 10/Art 11: | C Yes | C No | @ N/A |
|--|-------|------|-------|
| CEQA Material Impairment: | C Yes | CNo | |
| Needs More Information: | C Yes | CN₀ | |
| Requires Design Revisions: | C Yes | ⊖No | |
| Defer to Residential Design Team: | • Yes | C No | |

* If No is selected for Historic Resource per CEQA, a signature from Senior Preservation Planner or Preservation Coordinator is required.

PRESERVATION TEAM COMMENTS:

1110 Ashbury Street is a wood-frame dwelling located in the Ashbury Heights area on a steeply sloping lot southwest of Mount Olympus. The original building permit is not on file.

Based on information provided by architectural historian, William Kostura (report dated February 2013 and attached to the Supplemental Information Form), the subject building was constructed circa 1909 for Horace Shutts, a dairy salesman, and his wife Nellie Shutts. Staff research confirms that Schutts previously lived on Cole Street, and does not appear at this address in city directories until 1910.

The dwelling was one of the earliest residences constructed in the immediate area, which was subdivided as part of Adolph Sutro's Park Lane Tract. The 1913 Sanborn map shows the building as a two-story dwelling with front porch, and deeply recessed on its lot. The building was subsequently altered in 1950 with a 14' x 16' one-story, flat-roofed addition extending from the front of the original building toward Ashbury Street. This work was done for owner William Hulbert (then assistant treasurer of Western Box Distributors), and completed by contractor, Thomas Lowe. The addition, which shows Mid-Century Modern design influences, removed the front porch and obscured much of the original primary facade of the building. However, the rear and sides of the original building retain their original wood shingle and rustic channel siding.

The building does not retain integrity to its original construction, and the addition does not appear architecturally significant in its own right. The building also does not appear to contribute to a potential historic district. The subject block is characterized by buildings constructed during the 1930s - 1950s in a variety of styles, including Mediterranean Revival, French Provincial, Streamline and Mid-century Modern. Scattered examples of older buildings constructed with Pueblo Revival and Craftsman influences are also present. There is little overall architectural cohesion and no historic district appears to be present.


In summary, the building is not architecturally significant, and does not appear to be associated with significant events or persons such that it would qualify as a historic resource under CEQA.

Signature of a Senior Preservation Planner / Preservation Coordinator. Date:


6-17-2013

Ima Da

SAN FRANCISCO PLANNING DEPARTMENT



1110 Ashbury Street (William Kostura)



1110 Ashbury Street satellite view (Google Maps)



SAN FRANCISCO PLANNING DEPARTMENT

1650 Mission Street Suite 400 San Francisco. CA 94103

NOTICE OF BUILDING PERMIT APPLICATION (SECTION 311/312)

On **April 5**, **2013**, the Applicant named below filed Building Permit Application No. **2013.04.05.3911** with the City and County of San Francisco.

| PROPERTY INFORMATION | | APPI | APPLICANT INFORMATION | | |
|----------------------|--|--------------|-------------------------|--|--|
| Project Address: | 1110 Ashbury Street | Applicant: | Bill Pashelinksky | | |
| Cross Street(s): | 17 th Street and Clifford Terrace | Address: | 197 Hayes Street | | |
| Block/Lot No.: | 2629/021 | City, State: | San Francisco, CA 94117 | | |
| Zoning District(s): | RH-2 / 40-X | Telephone: | (415) 379-3676 | | |

You are receiving this notice as a property owner or resident within 150 feet of the proposed project. You are not required to take any action. For more information about the proposed project, or to express concerns about the project, please contact the Applicant listed above or the Planner named below as soon as possible. If you believe that there are exceptional or extraordinary circumstances associated with the project, you may request the Planning Commission to use its discretionary powers to review this application at a public hearing. Applications requesting a Discretionary Review hearing must be filed during the 30-day review period, prior to the close of business on the Expiration Date shown below, or the next business day if that date is on a week-end or a legal holiday. If no Requests for Discretionary Review are filed, this project will be approved by the Planning Department after the Expiration Date.

Members of the public are not required to provide personal identifying information when they communicate with the Commission or the Department. All written or oral communications, including submitted personal contact information, may be made available to the public for inspection and copying upon request and may appear on the Department's website or in other public documents.

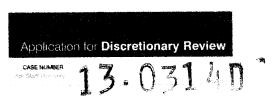
| | PROJECT SCOPE | |
|--------------------------|---|-----------------------------------|
| Demolition | New Construction | □ Alteration |
| Change of Use | Façade Alteration(s) | Front Addition |
| Rear Addition | Side Addition | Vertical Addition |
| PROJECT FEATURES | EXISTING | PROPOSED |
| Building Use | Residential | Residential |
| Front Setback | 36 feet | 0 feet |
| Side Setbacks | 2 feet (North) 4 feet (South) | 2 feet (North) and 0 Feet (South) |
| Building Depth | 53 feet | 89 feet |
| Rear Yard | 11 feet | No Change |
| Building Height | 26 feet (original construction in rear) | 31 feet, 6 inches (at front) |
| Number of Stories | 2 | 3 stories over garage |
| Number of Dwelling Units | 1 | 1 |

The proposed project would result in a 3,917 square-foot, 4-bedroom single-family residence, which would expand the existing structure into a larger single-family residence. This proposed project would be three stories over a garage on the majority of the lot. The third story has been set back 15 feet from the front property line. The new structure would also include a two- car garage. Due to the sloping nature of the project site, the proposed garage and first levels would be fully above grade along the front of the building but would be below-grade along the rear of the building. Please see attached plans.

For more information, please contact Planning Department staff:

| Planner: | Jessica Look |
|------------|------------------------|
| Telephone: | (415) 575-6812 |
| E-mail: | jessica.look@sfgov.org |

| Notice Date: | 10/8/13 | |
|------------------|---------|--|
| Expiration Date: | 11/7/13 | |



APPLICATION FOR Discretionary Review

1 Owner/Applicant Information

DR APPLICANT'S NAME

Michelle Meyer DR APPLICANT'S ADDRESS ZIP CODE 1100 Ashbury Street San Francisco, CA 94117

PROPERTY OWNER WHO IS DOING THE PROJECT ON WHICH YOU ARE REQUESTING DISCRETIONARY REVIEW NAME

ADDRESS Bash ZIP CODE: P.O. Box 2747 Sunvale CA 94087

CONTACT FOR DR APPLICATION

Same as Above X

ZIP CODE

TELEPHONE

TELEPHONE

TELEPHONE

(415)271-3471

(415) 515- 500 3

E-MAIL ADDRESS

Mam 62 Osbcglobal.net

2. Location and Classification ZIP CODE: STREET ADDRESS OF PROJECT. 1110 Ashbury Street San Francisco CA 94117 Clayton Street ZONING DISTRICT: HEIGHT/BULK DISTRICT ASSESSORS BLOCK/LOT LOT DIMENSIONS: LOT AREA (SQ FT): 40-X 2629 1071 2495 RH-2

3. Project Description

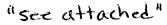
| Please check all that apply Change of Use | inge of Hours 🗌 | New Construction | on 🗌 Alterations 🕅 | & Demoli | ition 🗌 Other 🗌 |
|--|-----------------|------------------------|--------------------|------------|-----------------|
| Additions to Building: | Rear 🗌 🛛 Fro | ont 🕅 Height's | Side Yard | | |
| Present or Previous Use: | single | family du | selling | | |
| Proposed Use: | Single | family du family du | clling | | • • • • • |
| Building Permit Applicat | tion No. 201 | 3040339 | 11 D | ate Filed: | 41512013 |

4. Actions Prior to a Discretionary Review Request

| Prior Action | YES | NO |
|---|-----|----|
| Have you discussed this project with the permit applicant? | X | |
| Did you discuss the project with the Planning Department permit review planner? | X | |
| Did you participate in outside mediation on this case? | | X |

5. Changes Made to the Project as a Result of Mediation

If you have discussed the project with the applicant, planning staff or gone through mediation, please summarize the result, including any changes there were made to the proposed project.



Application for Discretionary Review CASE NUMBER Pro Start Line provide 13.0.314D

Discretionary Review Request

In the space below and on separate paper, if necessary: please present facts sufficient to answer each question.

 What are the reasons for requesting Discretionary Review? The project meets the minimum standards of the Planning Code. What are the exceptional and extraordinary circumstances that justify Discretionary Review of the project? How does the project conflict with the City's General Plan or the Planning Code's Priority Policies or Residential Design Guidelines? Please be specific and site specific sections of the Residential Design Guidelines.

"See attached"

2. The Residential Design Guidelines assume some impacts to be reasonable and expected as part of construction. Please explain how this project would cause unreasonable impacts. If you believe your property, the property of others or the neighborhood would be adversely affected, please state who would be affected, and how:

5

3. What alternatives or changes to the proposed project, beyond the changes (if any) already made would respond to the exceptional and extraordinary circumstances and reduce the adverse effects noted above in question #1?

"see attached"

Applicant's Affidavit

Under penalty of perjury the following declarations are made:


- a: The undersigned is the owner or authorized agent of the owner of this property.
- b: The information presented is true and correct to the best of my knowledge.
- c: The other information or applications may be required.

Signature:

Date: 11/7/2013

Print name, and indicate whether owner, or authorized agent:

Owney / Authorized Agent (circle one)



Discretionary Review Application Submittal Checklist

Applications submitted to the Planning Department must be accompanied by this checklist and all required materials. The checklist is to be completed and **signed by the applicant or authorized agent**.

| REQUIRED MATERIALS (please check correct column) | DR APPLICATION |
|---|----------------|
| Application, with all blanks completed | |
| Address labels (original), if applicable | 6 |
| Address labels (copy of the above), if applicable | |
| Photocopy of this completed application | |
| Photographs that illustrate your concerns | |
| Convenant or Deed Restrictions | |
| Check payable to Planning Dept. | |
| Letter of authorization for agent | |
| Other: Section Plan, Detail drawings (i.e. windows, door entries, trim), Specifications (for cleaning, repair, etc.) and/or Product cut sheets for new elements (i.e. windows, doors) | S. |

NOTES:

Required Material.

🎂 Optional Material.

O Two sets of original labels and one copy of addresses of adjacent property owners and owners of property across street.

For Department Use Only Application received by Planning Department:

Date: 11.7.13

By: M. Corres

11

5. Changes Made

I have expressed problems with this massive project since first being notified about it. The project sponsor has made no changes whatsoever.

DISCRETIONARY REVIEW QUESTIONS

1. This project covers almost 100% of its lot because of an inequitable interpretation of the Code. (SEE SANBORN MAP ATTACHED.) The Planning Code requires a 25-45% rear yard in an RH-2 Zoning District. A published interpretation of the Code requires 25% of undeveloped lot area between buildings in lieu of a standard rear when there is an existing noncomplying rear building on the lot and the owner proposes a new building at front. In order to skirt the rear yard requirement and its related interpretation altogether, the current proposal plans to link the old and new structures and provide no (ZERO) open space on the lot other than the entirely substandard rear yard of about 10 feet. The exceptional and extraordinary circumstances are as follows:

a) The existing building on the lot sits in the required rear yard while ever other building on the block sits on the front of its lot;

b) The proposed single family home proposes covering 90% of the lot area, which would not only be exceptional and extraordinary in any RH-2 zoning district but outrageous and precedent setting as NO OTHER BUILDING ON THIS BLOCK -- EVEN APARTMENT BUILDINGS -- COVERS MORE THAN 55% of ITS LOT and IN NO OTHER SITUATION DOES THE CODE ALLOW FOR 90% LOT COVERAGE ABSENT A VARIANCE;

c) The Planning Department allowed the 311 plans to go out WITHOUT a scale, WITHOUT key dimensions such as rear yard and the plans drawn SO SMALL they take up only one-quarter of each 11 x 17 page.

The proposal fails to respect the rear yard of my property, in violation of all of the rear yard guidelines in the Residential Design Guidelines (pages 16 and 17). It is not articulated sufficiently near my building wall; instead it walls in my backyard, creating a canyon effect and eliminating direct sunlight at numerous times during the year.

The proposal fails to respect all of the Neighborhood Character Guidelines (pages 7-10) in that it ignores a pattern on 45-55% open space on each lot. Instead it proposes to cover 90% of the lot by skirting the existing published interpretation requiring open space elsewhere on the lot when it cannot be in the traditional rear yard location. The interpretation was written for a situation in which the new construction would be a separate building in front and thus requiring an open space between the two buildings. Here, to avoid any alternative location for a rear yard the project proposes to link the new and old construction. CLEARLY, the purpose of the existing interpretation is to REQUIRE an alternate location for a rear yard when there is an existing noncomplying building, WHETHER OR NOT the new proposal is a separate structure or a structure linked to the existing building. If this were not the case, the interpretation would not have been written with these words: "A minimum rear yard depth is required

for the subject situation to correct this inequity and to fulfill the intent of the rear yard provisions. The minimum rear yard required for any residential development under the Planning Code is 25 percent of the subject lot's depth or 15 feet, whichever is greater."

The proposal also fails to meet the spirit of Design Guidelines having to do with Special Building Locations (page 21). While the Design Guidelines addressing existing cottages speak to adjacent development IT IS COMMON SENSE that the same principles would apply to a cottage proposed for expansion. THE REASON this circumstance was not specifically addressed in the Design Guidelines (developed in large part by Pedro Arce and Peter Albert) IS THAT IT WAS NEVER ENVISIONED A REAR COTTAGE WOULD ATTEMPT TO EXPAND FORWARD TO THE EXTENT LOT COVERAGE WOULD EXCEED 90%.

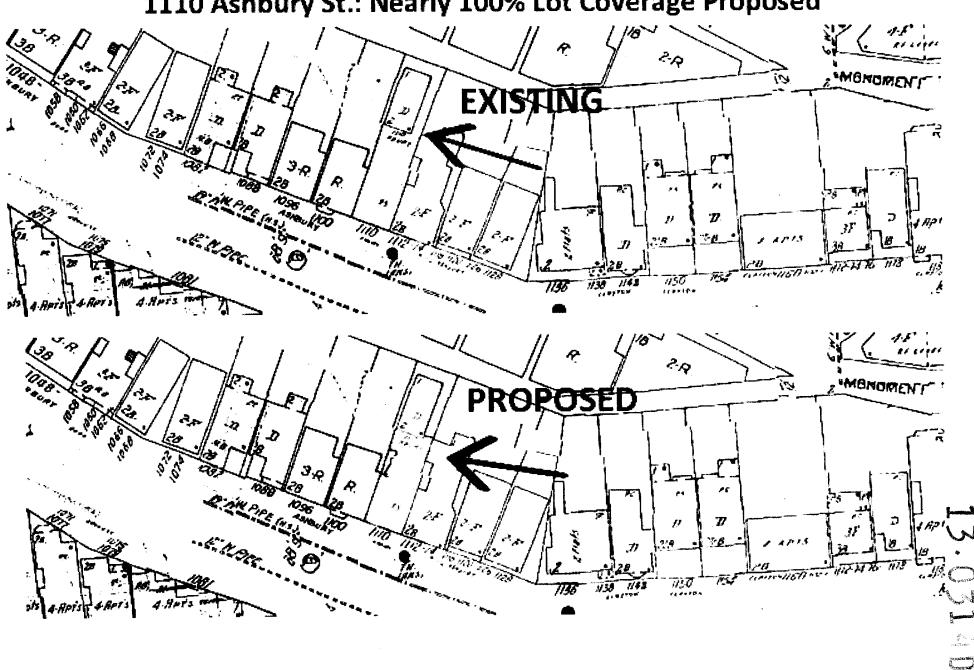
This proposal attempts to exploit an existing Code Interpretation to obviate

a) every HOUSING ELEMENT policy having to do with preserving affordable housing and preserving and respecting neighborhood character, and

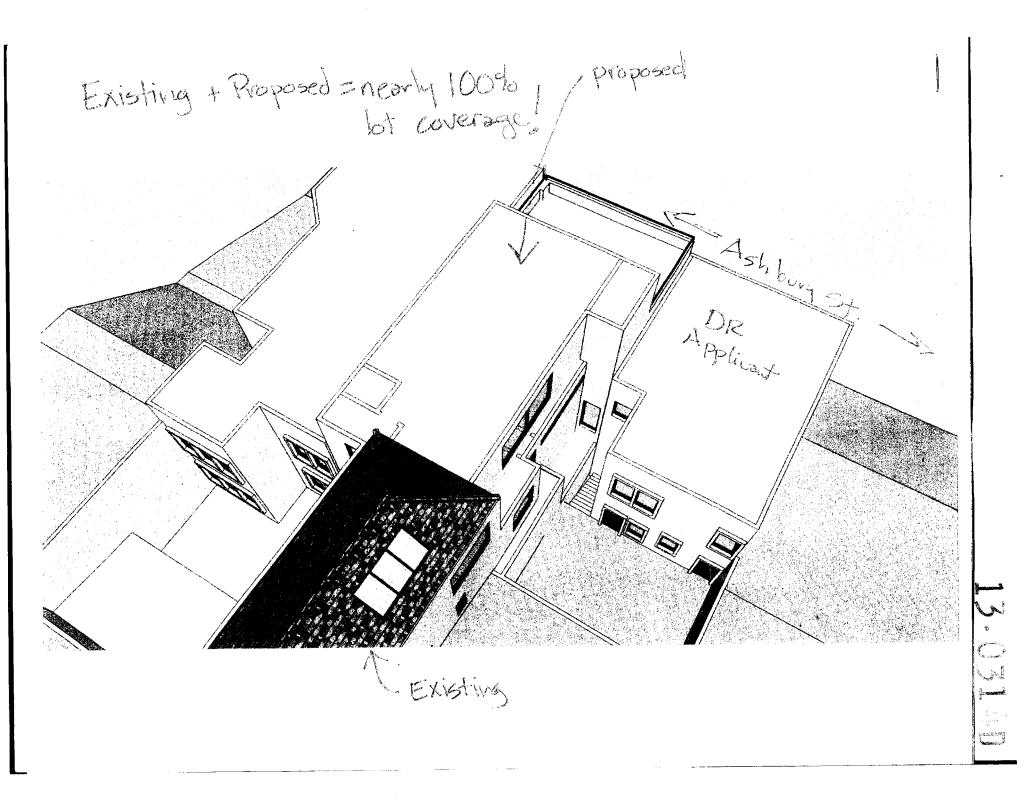
b) every URBAN DESIGN ELEMENT policy having to do with preserving characteristic lot coverage patterns, respecting and improving the integrity of open spaces, and relating new construction to existing bulk, lot coverage and height patterns.

2. Everyone who lives in every RH zoning district in the City should be afraid of a project like this -- a project that covers over 90% of its lot merely because the existing written interpretation requiring alternate rear yard location in the event of a pre-existing rear yard cottage was written for two buildings instead of one. A project like this should have never gotten to the 311 stage. The Zoning Administrator should have clarified that when the owner of an existing non-complying rear yard building wants to expand forward, into the traditionally located buildable area, he or she will have to design the project with an alternate rear yard location that respects the existing yards of adjacent properties. If the Zoning Administrator does not want to make such an interpretation, then the Design Guidelines provide ample direction to do the same.

3. The proposal needs to incorporate an approximately 45% yard on the lot in a way that respects my lot. The redesign should pull the new addition further away from my property from my rear building wall back to the existing noncomplying building. Additionally, the proposed top story of the building should be reduced in size such that it does not go deeper into the lot than my rear building wall. (SEE ATTACHED 3-D MONTAGE.)



1110 Ashbury St.: Nearly 100% Lot Coverage Proposed





SAN FRANCISCO PLANNING DEPARTMENT

| | RESPONSE TO DISCRETIONARY REVIEW |
|-------|--|
| | Case No.: 13, 03140 |
| | Building Permit No.: 2013 0405 3911 |
| | Address: 1110 Asil& NRY |
| | ct Sponsor's Name: Ty BASH |
| Feler | phone No.: |
| 1. | Given the concerns of the DR requester and other concerned parties, why do you feel your proposed project should be approved? (If you are not aware of the issues of concern to the DR requester, please meet the DR requester in addition to reviewing the attached DR application. |
| | |
| - | What alternatives or changes to the proposed project are you willing to make in order to address the concerns of the DR requester and other concerned parties? If you have already changed the project to meet neighborhood concerns, please explain those changes. Indicate whether the changes were made before filing your application with the City or atter filing the application. |
| | |
| | If you are not willing to change the proposed project or pursue other alternatives, please state why you feel that your project would not have any adverse effect on the surrounding properties. Please explain your needs for space or other personal requirements that prevent you from making the changes requested by the DR requester. |
| | Ste Attacttal |
| | |
| | |
| | |
| | www.sfplanning.org |
| | · · · · · · · · · · · · · · · · · · · |
| | |

1650 Mission St. Suite 400 San Francisco, CA 94103-2479

Reception: 415.558.6378

fax: 415.558.6409

Planning Isiormation; 415.558.6377 If you have any additional information that is not covered by this application, please feel free to attach additional sheets to this form.

Please supply the following information about the proposed project and the existing improvements on the property.

4.

| Number of | Existing | Proposed |
|---|----------|----------|
| Dwelling units (only one kitchen per unit -additional kitchens count as additional units) Occupied stories (all levels with habitable rooms) | | 3 |
| Basement levels (may include garage or windowless storage rooms) | 70 | f |
| Parking spaces (Off-Street) | | 2 |
| Bedrooms | . 3 | _4 |
| Gross square footage (floor area from exterior wall to exterior wall), not including basement and parking areas Height | | 3917 |
| Building Depth | | 89 |
| Most recent rent received (if any) | N/A | NR |
| Projected rents after completion of project | . NA | NA |
| Current value of property | \$1.45 | |
| Projected value (sale price) after completion of projection (if known) | | 7. |

I attest that the above information is true to the best of my knowledge.

Signature

Name (please print) Date

SAN FRANCISCO PLANNING DEPARTMENT

Z

Question 1.

The proposed addition should be approved because it either meets or exceeds the Planning Code requirements and the Design Guidelines and presents minimal to no impact to the neighborhood or DR requester.

Since December of last year, I have met with the DR requester three times in person, communicated with her on the phone on numerous occasions, and have exchange over 25 emails. Yet, this DR application is the first time that the DR requester discusses lot coverage or rear yard setbacks.

In her two page DR Request, she repeatedly takes creative liberty with the facts, from claiming near 100% lot coverage (actual lot coverage is 83%), to ZERO open space (project useable open space is 875 sq ft.), while not once mentioning the requests and accommodations that were made to her benefit during the design process.

Under 1(a), DR requester criticizes the location of the existing home on the lot and the resolution the proposed addition will provide. She astutely identifies that, other than my home, "every other building on the block sits of the front of its lot". With an eye to address this problem, and in an attempt to design a building that will beatify the block, while carefully adhering to the Design Guidelines, we designed an addition that will also front my home's lot. Furthermore, both in conversation and email communication, DR requester supported the addition to the front of the lot, as she stated her belief that the addition at 1110 Ashbury will physically support her home in case of an earthquake.

Under 1(b), DR requester goes further to claim that no other building on the block has less than a 45% rear yard setback, while her very next-door neighbor to the north, at 1096 Ashbury has a 32% rear yard setback.

Either way, since the entire proposed addition is within the buildable area, and no change to the bulk or size of the existing non-conforming structure is proposed, the DR requester's argument fails. It appears that the DR requester is asking for a discretionary review of the existing non-conforming structure rather than the proposed addition, as no modification to the proposed addition, even the ones that she recommends, will produce the reduction in lot coverage she erroneously seeks.

During our numerous interactions, the DR requester asked that the design would minimally impact the light to her kitchen window, which faces a 6 foot tall wood fence. We complied and incorporated this request into the design, by providing setbacks and articulation at the north side of the proposed addition (along her property). The design of the proposed addition provides minimal to no impact on the direct light to DR requester's kitchen window or yard, as can be seen in the attached shadow study.

From the project's inception, we worked with the planning department, by conducting a preapplication meeting, with the neighbors, by holding a pre-application neighborhood meeting, and individual meetings with the neighbors on either side, to design an addition that will meet both the Planning Code and Design Guidelines, as well as, incorporate neighbor's concerns.

Question 2.

Several steps were taken to minimize the proposed addition's impact on the DR requester, as was explained to her during our meetings, and email exchanges:

- 1) The proposed addition was set back 4 feet from the property line, on the first floor along DR Requester's light well, where no set back is required.
- 2) The proposed addition was set back 4 feet from the property line, on the second floor along DR Requester's light well and continuing all the way back to the existing structure, where only a 3 foot setback is required.
- 3) The proposed addition was set back 5 feet from the property line, on the third floor along DR Requester's light well continuing all the way back to the existing structure.
- 4) The proposed addition provides various setbacks, and creates substantial verticallyprogressive articulation (progressively bigger with height) in an attempt to minimize the impact of shadow and light reduction to DR requester's kitchen window and yard, per her request. These articulations are in two directions, South and East.
- 5) The proposed addition will remove the existing fence currently 4 feet from DR requester's kitchen window to allow for additional light.

Question 3.

The substantial setbacks on the proposed addition, along DR requester's property, minimize the impact to near zero, as can be seen from the shadow study.

Other comments:

Sandborn Maps

DR Requester references the historic (and inaccurate at this point) Sandborn maps. The Sandborn maps do not depict the 16-foot front addition at 1110 Ashbury that was completed in 1950. The front of the 1950 addition aligns with rear of the DR Requester's house. (See Site Plan A-1.02) The Sandborn maps also do not show the rear addition of the neighbor just north of the DR Requester's property line, which appears to protrude into the rear setback.

Impact on Direct Sunlight.

We have conducted a shadow analysis on both the summer and winter solstice at 9am 12pm and 2pm. In each case, the proposed addition has either an insignificant and non-existent impact on DR requester's property. See shadow analysis.

Setbacks between structures

Since the proposed addition is a front addition to a single-family house, the final structure will remain a single structure. As a second structure does not exist, there could not be an application of setback requirements between two structures.

Look, Jessica (CPC)

| From: | Suchitra Pandey < suchi.pandey1@gmail.com> |
|----------|--|
| Sent: | Tuesday, November 26, 2013 6:40 PM |
| То: | Look, Jessica |
| Subject: | Notice of Building Permit Application |

Dear Jessica,

I would like further information regarding a notice I received in the mail on November 14, 2013 for a building permit for 1110 Ashbury Street.

I live in 1096 Ashbury Street in Apartment #3 which is the rear apartment unit. Since I live within 150 feet of 1110 Ashbury, I received the permit application in the mail. 1110 Ashbury is south of my building. The proposed project at 1110 Ashbury significantly impacts my apartment in the following way:

My apartment is the rear unit and currently the only source of direct light into the apartment is through the south facing windows in the bedroom and kitchen. If the new proposed addition is constructed per the plans detailed in the building permit, I will lose close to all direct sunlight into the apartment. The apartment will become very dark and very different from the current brightness, which is one of the main reasons I purchased this apartment in 2011. Not only is this unacceptable for me but this will also decrease the overall value of my apartment.

Due to the concerns above, I would have put in a request for Discretionary Review. However, since I did not receive the permit in the mail until November 14th, I was not able to submit prior to the November 7th deadline listed on the permit application.

I called you on November 15th and again today to discuss the following with you:

1) Am I still able to put in a Request for Discretionary Review given the impact on my apartment? I think a shadow study should be performed to determine the extent of the affect of the proposed structure on my apartment regarding loss of light.

2) I have learned that my neighbor has put in a Request for Discretionary Review (different reasons). If I am not able to enter a separate request for Review at this point, I would like to add it as an addendum to the Discretionary Review request she has submitted. Is this possible?

Thank you for your time.

A concerned neighbor, S. Pandey 415-271-8284

GENERAL NOTES:

INTENT OF DOCUMENTS:

It is the intent of these Contract Documents to establish a high quality of material and workmanship, but not necessarily to note and call for every last item of work to be done. Any item not specifically covered but deemed necessary for satisfactory completion of the work shall be accomplished by the Contractor in a manner consistent with the quality of the work without additional cost to the Owner. All materials and methods of installation shall be in accordance with industry standards and manufacturers recommendations.

A. All materials and workmanship shall conform to the requirements of the following codes and regulations and any other local and state laws and regulations:

San francisco Building Code 2010 Edition San franciscoFire Code 2010 Edition San francisco Plumbing Code 2010 Edition San francisco Electrical Code 2010 Edition San francisco Mechanical Code 2010 Edition

Verify all existing conditions and dimensions at the project site. Notify the Architect and/or Engineer of any discrepancies before beginning construction.

B. Provide adequate and proper shoring and bracing to maintain safe conditions at all times. The contractor shall be solely responsible for providing adequate shoring and bracing as required for protection of life and property during the construction of the project. C. At all times the Contractor shall be solely and completely responsible for all conditions at the jobsite, including safety of persons and property, and all necessary independent engineering reviews of these conditions. The Architects jobsite reviews are not intended nor shall they be construed to include a review of the adequancy of the contractors safety measures. D. Unless otherwise shown or noted, all typical details shall used where applicable. E. All details shall be constued typical at similar conditions. F. All Drawing conflicts shall be brought to the attention of the Architect

and/or Consulting Engineer for clarification before work proceeds. G. The Contractor shall supply all labor, materials, equipment and services, including water and power, necessary for the proper execution of the work shown on these drawings. All materials shall be new and workmanship shall be good quality. All workman and subcontractors shall be skilled in their trade. Any inspections, special or otherwise, that are required by the building codes, local builing departments, on these plans shall be done by an independent inspection company. H. Finishes: Replace patch, repair and refinish all existing surfaces affected by the new work. All new finishes shall match the adjacent surface.

all surfaces shall align. I. The General Contractor shall visit the site and familiarize themselves with the existing site conditions prior to finalizing of any proposal to the owner. The general Contractor shall be responsibe to inform the owner or Architect of potential existing conditions that need to be addressed and or modified inorder to cmplete the work as herein described in these Drawings. J. The General Contractor shall be reponsible for all means and methods of construction including but not limited to leveling, shiming, and blocking. The General Contractor shall make specific note of such items that can not be known prior to the commencement of construction.

BUILDING TO BE FULLY FIRE SPRINKLERED PER NFPA 13 REGULATIONS BY SEPERATE PERMIT

DRAWING INDEX:

A 1.01 SITE AND ROOF PLAN, GENERAL NOTES, AND DRAWING INDEX

- A 1.02 SITE AND ROOF PLAN EXISTING
- A 2.01 FLOOR PLANS EXISTING
- A 2.02 FLOOR PLANS NEW
- A 2.03 FLOOR PLANS NEW
- A 3.01 EXTERIOR ELEVATIONS EXISTING
- A 3.02 EXTERIOR ELEVATIONS NEW
- A 3.03 EXTERIOR ELEVATIONS NEW
- A 3.04 EXTERIOR ELEVATIONS NEW
- A 4.01 BUILDING SECTIONS

PROJECT INFORMATION:

| ZONING: RH-2 | |
|--|------------------------------|
| OCCUPANCY R-3 PROPOSED USE: SINGLE | FAMILY RESIDENCE |
| CONSTRUCTION TYPE: | 5-B EXISTING 5-A PROPOSED |
| BLOCK 2618 LOT005 | |
| SCOPE OF WORK: NEW AT FRONT. NEW VERTIC ADDITION WITH ROOF | |

ADDITION WITH ROOF DECK. PROVIDE NEW GARAGE. PROVIDE 3 NEW BATHROOMS, VANITY, AND REMODEL KITCHEN.

| EXISTING: | 1,748 SQ FT |
|------------------|-------------|
| PROPOSED: | |
| HABITABLE: | 2,169 SQ FT |
| TOTAL HABITABLE: | 3,917 SQ FT |
| GARAGE/STORAGE | 992 SQ FT |
| | |
| | |

| @ G | AT CENTERLINE | HGT./HT. | HEIGHT |
|--------------|-------------------------------|------------|------------------------|
| Ø (E) | DIAMETER OR ROUND EXISTING | INSUL. | INSULATION |
| (N) | NEW | | |
| (R) | REPLACE | MFG. | MANUFACTURING |
| | | MAX. | MAXIMUM |
| | | MTL. | METAL MINIMUM |
| AFF | ABOVE FINISH FLOOR | MIN. | MINIMUM |
| /// I | ADOVE TIMISHT LOOK | O.C. | ON CENTER |
| BM. | BEAM | 0.0. | |
| BLDG. | BUILDING | PR. | PAIR |
| | | PKT. | POCKET |
| CBC | CALIFORNIA BUILDING CODE | P.T. | PRESSURE TREATED |
| CLR. | CLEAR | | |
| CLOS. | CLOSET | REF. | REFRIGERATOR |
| CONC. | CONCRETE | REQ'D | REQUIRED |
| | | REQ'T | - |
| DECK'G | DECKING | RTG. | |
| DET. | DETAIL | R&S | |
| DIA. | DIAMETER | RM. | ROOM |
| | DISPOSAL | | |
| DW. | DISHWASHER | SIM. | SIMILAR |
| DR. | DOOR | | SOLID CORE |
| DBL. DN. | DOUBLE DOWN | SQ. FT. | SQUARE FOOT/FEET |
| DRWGS. | DRAWINGS | STOR. | - |
| DRWGS. D | DRYER | STRUCT. | STRUCTURAL |
| D | ORIER | | |
| EA. | EACH | TEMP. | TEMPERED |
| CA. | EACH | TRANS. | TRANSPARENT |
| - | | TYP. | TYPICAL |
| F | FAHRENHEIT | | |
| FIN. | FINISH | U.O.N. | UNLESS OTHERWISE |
| F.R. | FIRE RATED | | NOTED |
| FLR. | FLOOR | | |
| FT. FR. | FOOT OR FEET FRENCH | V.I.F. | VERIFY IN FIELD |
| FK. FURN. | FURNISH | W | |
| FURN. | FURRING | WH. | WASHER WATER HEATER |
| FUKK. | FURRING | WP. | WATERPROOF |
| | | WP WDO. | WINDOW |
| GA. | GAUGE | WDO. W/ | WINDOW |
| GL. | GLAZING | WD. | WOOD |
| GYP. | GYPSUM | | |

DRAWING SYMBOLS


GYPSUM BOARD

ABBREVIATIONS:

GYP.BD.

101 DOOR NUMBER (201) WINDOW NUMBER (101) SKYLIGHT NUMBER DRAWING REVISION

1 DETAIL NUMBER AND A 6.02 DRAWING REFERENCE



0'-0" GRADE

-PL---- PROPERTY LINE

Cole Valley Of Carl St Grattan S on Alma St Rivoli St



A 3.01


ELEV NO.

DRAWING REFERENCE

ARCHITECT 1937 HAYES STREET SAN FRANCISCO, CA.94117 415 379 3676

WILLIAM PASHELINSKY

ALTERATIONS 1110 ASHBURY STREET SAN FRANCISCO, CA.




VICINITY MAP

ALL IDEAS, DESIGNS, ARRANGEMENTS AND PLANS AS INDICATED OR REPRESENTED BY THIS DRAWING ARE OWNED BY AND ARE THE PROPERTY OF WILLIAM PASHELINSKY ARCHITECT AND WERE CREATED, EVOLVED AND DEVELOPED FOR USE ON, AND IN CONNECTION WTH THIS SPECIFIC PROJECT. NONE OF THESE IDEAS, DESIGNS, ARRANGEMENTS OF PLANS SHALL BE USED BY OR DISCLOSED TO ANY PERSON, FIRM, OR CORPORATION FOR ANY PURPOSE WHAT SO EVER WITHOUT THE WRITTEN PERMISSION OF WILLIAM PASHELINSKY ARCHITECT

| NO. | DATE | DESCRIPTION | |
|------------|------------------|-------------|--|
| | | | |
| | | | |
| | | | |
| | | | |
| | | | |
| | | | |
| | | | |
| | | | |
| | | | |
| | | | |
| PRO SHE | JECT NO. 2 ET | 013.08 | |











ALTERATIONS 1110 ASHBURY STREET SAN FRANCISCO, CA.

ALL IDEAS, DESIGNS, ARRANGEMENTS AND PLANS AS INDICATED OR REPRESENTED BY THIS DRAWING ARE OWNED BY AND ARE THE PROPERTY OF WILLIAM PASHELINSKY ARCHITECT AND WERE CREATED, EVOLVED AND DEVELOPED FOR USE ON, AND IN CONNECTION WTH THIS SPECIFIC PROJECT. NONE OF THESE IDEAS, DESIGNS, ARRANGEMENTS OF PLANS SHALL BE USED BY OR DISCLOSED TO ANY PERSON, FIRM, OR CORPORATION FOR ANY PURPOSE WHAT SO EVER WITHOUT THE WRITTEN PERMISSION OF WILLIAM PASHELINSKY ARCHITECT

| NO. | DATE | DESCRIPTION |
|-----|----------|--------------|
| 1 | 07/05/13 | PLANNING |
| 2 | 09/17/13 | PLANNING REV |
| 3 | 01/06/14 | PLANNING REV |
| 4 | 02/03/14 | PLANNING REV |
| 7 | 02/24/14 | PLANNING REV |
| | | |





1/8"=1'-0" 867 SQ FT

DEMOLITION ANALYSIS

<u>ROOF PLAN (E)</u>

| ELEVATION | EXISTING | DEMOLISH | |
|-----------|-------------|-----------|--|
| NORTH | 897 SQ FT | 70 SQ FT | |
| SOUTH | 924 SQ FT | 235 SQ FT | |
| EAST | 179 SQ FT | | |
| WEST | 412 SQ FT | 412 SQ FT | |
| TOTAL | 2,412 SQ FT | 417 SQ FT | |

29% DEMOLITION VERTICAL ELEMENTS

| FLOOR | EXISTING | DEMOLISH | |
|-----------|-------------|-----------|--|
| 1ST FLOOR | 867 SQ FT | 867 SQ FT | |
| 2ND FLOOR | 593 SQ FT | | |
| ROOF | 854 SQ FT | | |
| TOTAL | 2,301 SQ FT | 879 SQ FT | |

38% DEMOLITION HORIZONTAL ELEMENTS

LLEGEND

EXISTING TO REMAIN



DEMOLISH


WILLIAM PASHELINSKY ARCHITECT 1937 HAYES STREET SAN FRANCISCO, CA.94117 415 379 3676


ALTERATIONS 1110 ASHBURY STREET SAN FRANCISCO, CA.

ALL IDEAS, DESIGNS, ARRANGEMENTS AND PLANS AS INDICATED OR REPRESENTED BY THIS DRAWING ARE OWNED BY AND ARE THE PROPERTY OF WILLIAM PASHELINSKY ARCHITECT AND WERE CREATED, EVOLVED AND DEVELOPED FOR USE ON, AND IN CONNECTION WTH THIS SPECIFIC PROJECT. NONE OF THESE IDEAS, DESIGNS, ARRANGEMENTS OF PLANS SHALL BE USED BY OR DISCLOSED TO ANY PERSON, FIRM, OR CORPORATION FOR ANY PURPOSE WHAT SO EVER WITHOUT THE WRITTEN PERMISSION OF WILLIAM PASHELINSKY ARCHITECT

| NO. | DATE | DESCRIPTION |
|-----|-----------|--------------|
| 6 | 2/4/14/14 | PLANNING REV |
| | | |
| | | |
| | | |
| | | |
| | | |
| | | |
| | | |
| | | |







<u>1ST FLOOR PLAN (E)</u> 1/4"=1'-0"

WALL SCHEDULE

EXISTING:

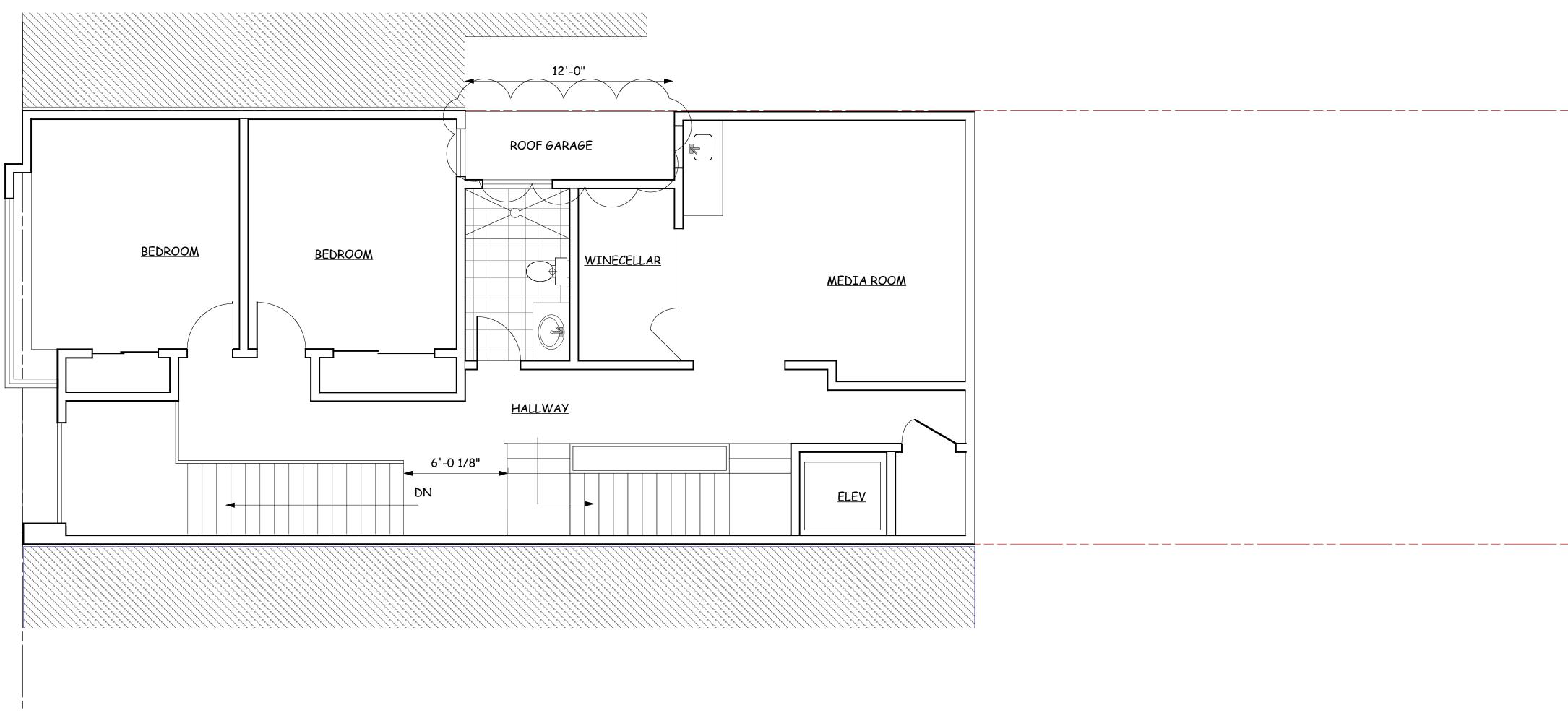
WILLIAM PASHELINSKY ARCHITECT 1937 HAYES STREET SAN FRANCISCO, CA.94117 415 379 3676

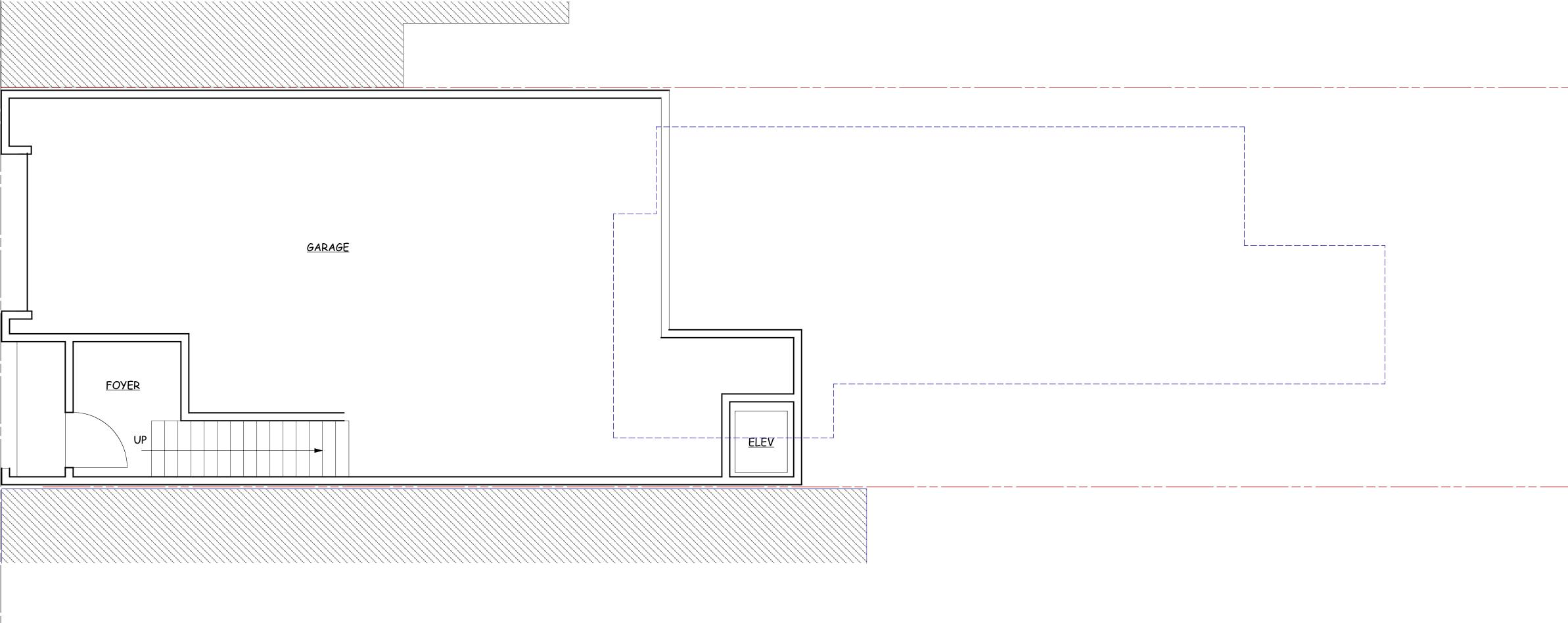
ALTERATIONS 1110 ASHBURY STREET SAN FRANCISCO, CA.

ALL IDEAS, DESIGNS, ARRANGEMENTS AND PLANS AS INDICATED OR REPRESENTED BY THIS DRAWING ARE OWNED BY AND ARE THE PROPERTY OF WILLIAM PASHELINSKY ARCHITECT AND WERE CREATED, EVOLVED AND DEVELOPED FOR USE ON, AND IN CONNECTION WTH THIS SPECIFIC PROJECT. NONE OF THESE IDEAS, DESIGNS, ARRANGEMENTS OF PLANS SHALL BE USED BY OR DISCLOSED TO ANY PERSON, FIRM, OR CORPORATION FOR ANY PURPOSE WHAT SO EVER WITHOUT THE WRITTEN PERMISSION OF WILLIAM PASHELINSKY ARCHITECT

| NO. | DATE | DESCRIPTION |
|-----|---------|--------------|
| 6 | 2/4/14 | PLANNING REV |
| 7 | 2/24/14 | PLANNING REV |
| | | |







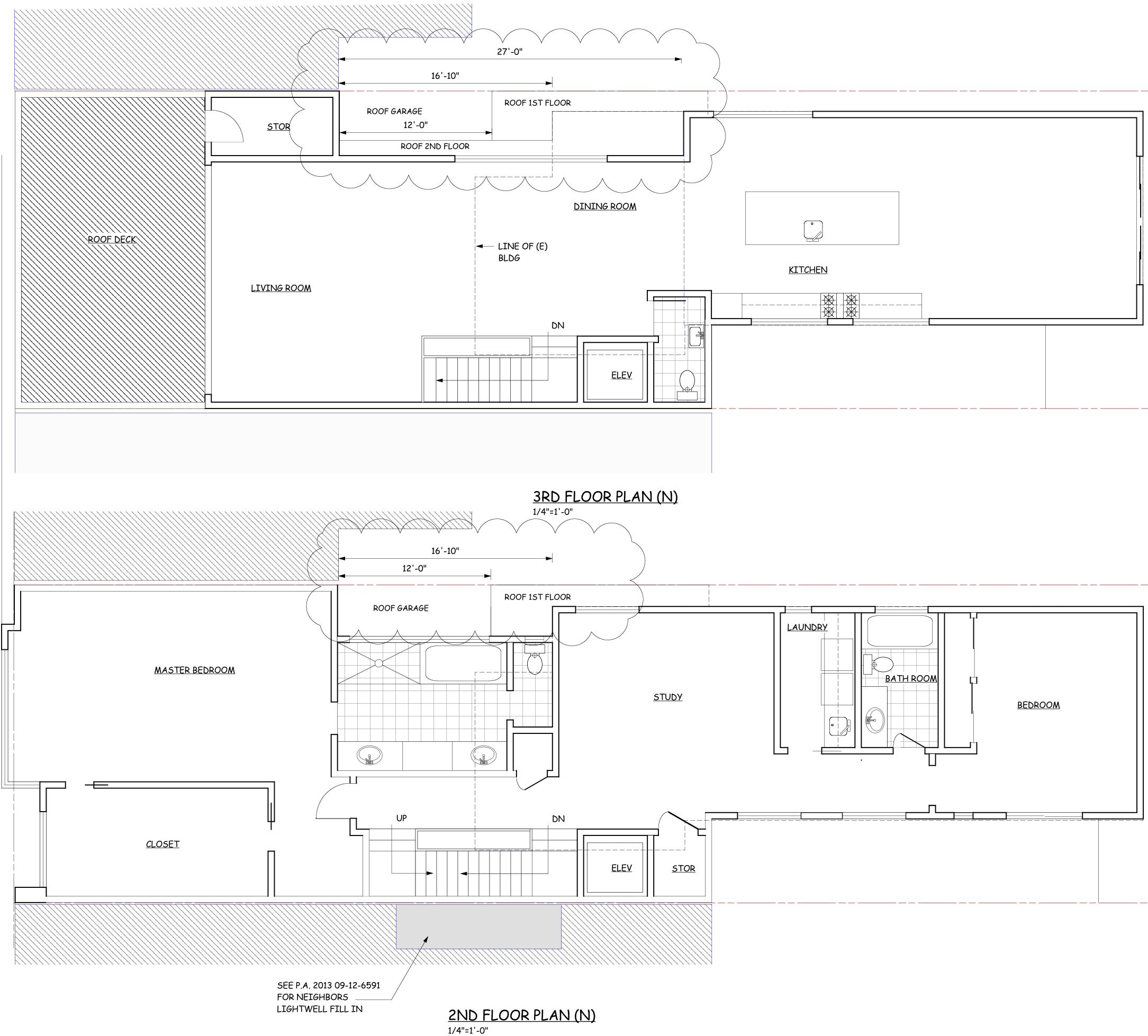


ALTERATIONS 1110 ASHBURY STREET SAN FRANCISCO, CA.

ALL IDEAS, DESIGNS, ARRANGEMENTS AND PLANS AS INDICATED OR REPRESENTED BY THIS DRAWING ARE OWNED BY AND ARE THE PROPERTY OF WILLIAM PASHELINSKY ARCHITECT AND WERE CREATED, EVOLVED AND DEVELOPED FOR USE ON, AND IN CONNECTION WTH THIS SPECIFIC PROJECT. NONE OF THESE IDEAS, DESIGNS, ARRANGEMENTS OF PLANS SHALL BE USED BY OR DISCLOSED TO ANY PERSON, FIRM, OR CORPORATION FOR ANY PURPOSE WHAT SO EVER WITHOUT THE WRITTEN PERMISSION OF WILLIAM PASHELINSKY ARCHITECT

NO. DATE DESCRIPTION

A-2.02





ALTERATIONS 1110 ASHBURY STREET SAN FRANCISCO, CA.

ALL IDEAS, DESIGNS, ARRANGEMENTS AND PLANS AS INDICATED OR REPRESENTED BY THIS DRAWING ARE OWNED BY AND ARE THE PROPERTY OF WILLIAM PASHELINSKY ARCHITECT AND WERE CREATED, EVOLVED AND DEVELOPED FOR USE ON, AND IN CONNECTION WTH THIS SPECIFIC PROJECT. NONE OF THESE IDEAS, DESIGNS, ARRANGEMENTS OF PLANS SHALL BE USED BY OR DISCLOSED TO ANY PERSON, FIRM, OR CORPORATION FOR ANY PURPOSE WHAT SO EVER WITHOUT THE WRITTEN PERMISSION OF WILLIAM PASHELINSKY ARCHITECT

NO. DATE DESCRIPTION








ALTERATIONS 1110 ASHBURY STREET SAN FRANCISCO, CA.

ALL IDEAS, DESIGNS, ARRANGEMENTS AND PLANS AS INDICATED OR REPRESENTED BY THIS DRAWING ARE OWNED BY AND ARE THE PROPERTY OF WILLIAM PASHELINSKY ARCHITECT AND WERE CREATED, EVOLVED AND DEVELOPED FOR USE ON, AND IN CONNECTION WTH THIS SPECIFIC PROJECT. NONE OF THESE IDEAS, DESIGNS, ARRANGEMENTS OF PLANS SHALL BE USED BY OR DISCLOSED TO ANY PERSON, FIRM, OR CORPORATION FOR ANY PURPOSE WHAT SO EVER WITHOUT THE WRITTEN PERMISSION OF WILLIAM PASHELINSKY ARCHITECT

| NO. | DATE | DESCRIPTION | |
|-----|----------|--------------|--|
| 2 | 09/17/13 | PLANNING REV | |
| 3 | 01/06/14 | PLANNING REV | |
| | | | |





EAST ELEVATION (N) 1/4"=1'-0"


WILLIAM PASHELINSKY **ARCHITECT** 1937 HAYES STREET SAN FRANCISCO, CA.94117 415 379 3676

ALTERATIONS 1110 ASHBURY STREET SAN FRANCISCO, CA.


ALL IDEAS, DESIGNS, ARRANGEMENTS AND PLANS AS INDICATED OR REPRESENTED BY THIS DRAWING ARE OWNED BY AND ARE THE PROPERTY OF WILLIAM PASHELINSKY ARCHITECT AND WERE CREATED, EVOLVED AND DEVELOPED FOR USE ON, AND IN CONNECTION WTH THIS SPECIFIC PROJECT. NONE OF THESE IDEAS, DESIGNS, ARRANGEMENTS OF PLANS SHALL BE USED BY OR DISCLOSED TO ANY PERSON, FIRM, OR CORPORATION FOR ANY PURPOSE WHAT SO EVER WITHOUT THE WRITTEN PERMISSION OF WILLIAM PASHELINSKY ARCHITECT

| NO. | DATE | DESCRIPTION |
|-----|----------|--------------|
| 3 | 01/06/14 | PLANNING REV |
| | | |
| | | |
| | | |
| | | |
| | | |
| | | |
| | | |
| | | |
| | | |
| | | |
| | | |









EAST (REAR) ELEVATION PROPOSED 3/16"=1'-0"


WILLIAM PASHELINSKY ARCHITECT 1937 HAYES STREET SAN FRANCISCO, CA.94117 415 379 3676

ALTERATIONS 1110 ASHBURY STREET SAN FRANCISCO, CA.

ALL IDEAS, DESIGNS, ARRANGEMENTS AND PLANS AS INDICATED OR REPRESENTED BY THIS DRAWING ARE OWNED BY AND ARE THE PROPERTY OF WILLIAM PASHELINSKY ARCHITECT AND WERE CREATED, EVOLVED AND DEVELOPED FOR USE ON, AND IN CONNECTION WTH THIS SPECIFIC PROJECT. NONE OF THESE IDEAS, DESIGNS, ARRANGEMENTS OF THESE IDEAS, DESIGNS, ARRANGEMENTS OF PLANS SHALL BE USED BY OR DISCLOSED TO ANY PERSON, FIRM, OR CORPORATION FOR ANY PURPOSE WHAT SO EVER WITHOUT THE WRITTEN PERMISSION OF WILLIAM PASHELINSKY ARCHITECT

NO. DATE DESCRIPTION 4 2/3/14 PLANNING REV

A-3.04



ALTERATIONS 1110 ASHBURY STREET SAN FRANCISCO, CA.

ALL IDEAS, DESIGNS, ARRANGEMENTS AND PLANS AS INDICATED OR REPRESENTED BY THIS DRAWING ARE OWNED BY AND ARE THE PROPERTY OF WILLIAM PASHELINSKY ARCHITECT AND WERE CREATED, EVOLVED AND DEVELOPED FOR USE ON, AND IN CONNECTION WTH THIS SPECIFIC PROJECT. NONE OF THESE IDEAS, DESIGNS, ARRANGEMENTS OF PLANS SHALL BE USED BY OR DISCLOSED TO ANY PERSON, FIRM, OR CORPORATION FOR ANY PURPOSE WHAT SO EVER WITHOUT THE WRITTEN PERMISSION OF WILLIAM PASHELINSKY ARCHITECT

| NO. | DATE | DESCRIPTION | |
|-----|----------|-------------|---|
| 1 | 08/05/13 | PLANNING | |
| 3 | 01/06/13 | PLANNING | |
| | | | |
| | | | |
| | | | |
| | | | |
| | | | |
| | | | |
| | | | |
| | | | |
| | | | _ |



Project Sponsor Submittals

SAN FRANCISCO PLANNING DEPARTMENT Discretionary Review - Full Analysis **Case Number 2013.0314D** 1110 Ashbury Street Existing June 21st at 12pm



Proposed June 21st at 12pm



Conclusion: Proposed construction has a minimum to no impact on adjacent lot in June 21st at noon.

Existing June 21 st at 2:00pm



Proposed June 21st at 2:00pm



<u>Conclusion</u>: Proposed construction has a minimum to no impact on adjacent lot on June 21st at 2pm. Note: adjacent building casting shadow on own yard. Existing December 20th at 12pm



Proposed December 20th at 12pm



Conclusion: Proposed construction has a minimum to no impact on adjacent lot in December 20th at noon.

Existing December 20th at 2pm



Proposed December 20th at 2pm



Conclusion: Proposed construction has a minimum to no impact on adjacent lot on December 20th at 2pm.

Existing June 21st at 9am



Proposed June 21st at 9am



Conclusion: Proposed construction has no impact on adjacent lot on June 21st at 9am.

Existing December 20th at 9am



Proposed December 20th at 9am



Conclusion: Proposed construction has a minimum to no impact on adjacent lot on December 20th at 9am.

December 18, 2013

JESSICA LOOK, AICP Planner San Francisco Planning Department 1650 Mission Street, Suite 400 San Francisco, CA 94103-2479

Dear Jessica,

The DR requester for our proposed addition at 1110 Ashbury has put into question the legality of a portion of a front addition constructed in 1950 (Addition In Question). I have obtained copies of the permit applications related to this addition and will present them within this letter. These documents will show, unequivocally, that the entire addition, including the Addition In Question, was done with permits.

On March 4, 1950 an application to construct an addition approximately 400 square feet in size with the description of work stating "Build an addition 14' by 16' as per plan" was submitted. Application Number 125023 (See "Exhibit A".) Unfortunately, the City Records Department does not have the architectural plans for this addition. Both the dimensions in the description of the addition and the approximate size, point to the fact that the entire addition, including the Addition in Question, was done in 1950. The one item the application leaves unclear is if plumbing work was performed as part of the permit. (Currently the portion of the addition in question is a bathroom, previous used as a closet). The Addition In Question was remodeled as a bathroom in 1997 with permit 9705441. (See "Exhibit B".)

On March 4, 1996, the Building Department approved application number 09603527 for foundation work (See "Exhibit C"). This is the first available permit with drawings (See Exhibit D".) The drawings attached to the permit, show the entire front addition, including the Addition In Question. As these were foundation plans, they were not reviewed by the Planning Department. Still, they do show the Addition In Question as Existing. Furthermore, the permit specifies to Cap the existing concrete footing, which resides below the Addition In Question. In other words, the structural work was done on a portion of the foundation, under the Addition In Question, which was a part of the structure, at the time of the application. This permit reinforces the claim that the Addition In Question was previously permitted.

On November 15, 2005, the Building Department approved application number 200506094645s for a remodel of the existing single-family house (See "Exhibit E".) This application accompanied by a set of plans, which show the entire front addition, including the Addition In Question (See "Exhibit F".) Again, this permit reinforces the fact that the addition in question was previously permitted. This approved set of plans show that the addition in question returned to be a closet – possibly its original use.

Finally, the addition under application number 200506094645s, was initially vetted through the rigorous scrutiny of the Planning Department, was sent out to neighborhood notification and only then approved. As such, even if the claims by DR requester were considered, the legality of the Addition In Question was cured under application number 200506094645s.

Sincerely,

Ty Bash Home Owner

1110 Ashbury

| Bara na an tao amin' ao amin' | | an di sanan di Dabiya (n. 19 |
|--|---|---|
| Q SANF | RANCISCO Exhibit A | |
| E í | DEGEOVEN DEGEOVEN | |
| N | CENTRAL PERMIT BUREAU F435 Write in Ink-File Two Copies | |
| ŕ 🤇 | A CONTRACT OF CAN EPANOISCO | |
| O BUILDIN | CITY AND COUNTY OF SAN FRANCISCO CITY AND COUNTY OF SAN FRANCISCO CENTRAL PERMANANHEATOO | |
| P | BLDG. FORM APPLICATION FOR BUILDING PERMIT | |
| | 3 ADDITIONS, ALTERATIONS OR REPAIRS | |
| | The second | |
| | build in accordance with the plans set forthe | |
| | (1) Location 11.10 Achbury Street | |
| | (1) Location 770 (4) Basement 770 (2) Total Cost \$ 2000 (3) No. of stories (4) Basement 780 Yes or No | |
| a start | (2) Total Cost \$ 2000 (3) No. of stories (4) Describence Yes or No (5) Present use of building Reaction (6) No. of families (| |
| | (5) Present use of building Charles (8) No. of families (8) No. of families | |
| | (7) Proposed use of building. (There denotes (10) | |
| | (9) Type of construction <u>5</u> (10) <u>1.8</u> <u>1.2,3,4,or5</u> Building Code Occupancy Classification | |
| and the second second | (11) Any other building on lot. 24 (Must be shown on plot plan if answer is Yes.) Yes or No | |
| N. | (12) Does this alteration create an additional floor of occupancy Yes or No | |
| | (13) Does this alteration create an additional story to the building. Yes or No | |
| 닅 | (14) Electrical work to be performed. | |
| e, it i original | (15) Ground floor area of building | |
| e o | (17) Detailed description of work to be done Build an allilici | |
| notice, the or | 14' x 16' as par plen | |
| រដ្ឋ | | |
| | | |
| | | |
| sharp the | | |
| | | a de la companya de l |
| due | | |
| | | |
| | | |
| | | |
| | (18) No portion of building or structure or scaffolding used during construction, to be closer than 6'0" to any wire containing more than 750 volts. See Sec. 385, California Penal Code. | |
| | (19) Supervision of construction by Marse Sec. 300, Cambridge Address 3.6.1 Farmer and | |
| | (19) Supervision of construction by House California License No. 62527 | |
| | (20) General contractor <u>Services produce</u> Cantonna Internet Address <u>361 Jeanna Une Son Francess</u> . Cel. | |
| | | |
| | (21) Architect | |
| | Address | |
| | (22) Engineer | |
| | Address | |
| | (23) I hereby certify and agree that if a permit is issued for the construction described in this applica- tion, all the provisions of the permit and all laws and ordinances applicable thereto will be complied with I further agree to save San Francisco and its officials and employees harmless from all costs and I further agree to save San Francisco and its officials and employees harmless from all costs and | |
| | amages which may accrue from use or occupancy of the sidewalk, street or subsidewalk space or from anything else in connection with the work included in the permit. The foregoing covenant shall be bind- | |
| | ing upon the owner of said property, the applicant, their heirs, successors and assignees. | |
| | (24) Owner 2 24. J. Hurtbert (Phone Los 6 - 91 - 2) (For Contact by Bureau) | |
| | Address 110 albury Street | , 1 |
| | By alone / Lane Address 361 Faces and | . Persai |
| | Owner's Authorized Agent to be Owner's Authorized Architect, Engineer or General Contractor. PERMIT OF OCCUPANCY MUST BE OBTAINED ON COMPLETION OF HOTEL OR APARTMENT HOUSE PURSUANT TO SEC. 808 SAN FRANCISCO BUILDING CODE. | |
| | AFARTMENT HOUSE FURSUANT TO SEC. 600 SAN FRANCISCO BUILDING CODIL | |
| | | |
| | | |
| | | www.marenaria.com.com.com.com.com.com.com.com.com.com |

| <form></form> | IDN APPLICATION FOR BUILDING PERMITMENT OF BUILDING ACTER PARTY APPLICATION FOR BUILDING PERMITMENT OF DEPARTMENT ADDITIONS, ALTERATIONS OR REPAIRS FORM 3 OTHER ACENCIES REVIEW RECUIRED PORM 8 DOVER THE-COUNTER ISSUANCE MUMBER OF PLAN SETS DOD TO DEPARTMENT ACCORDING TO TO DEPARTMENT PURPOSE HEREINAR PURPOSE HEREINAR SIZES DOT HERE ACCOUNTER ISSUANCE MUMBER OF PLAN SETS DOD TO DEPARTMENT ACCORDING TO TO DE PURPOSE HEREINAR PURPOSE HEREINAR SIZES DOT BUILDING TO TO DE MUMBER OF PLAN SETS DOD TO DE SIZES DOT HERE ACCOUNTER ISSUANCE MUMBER OF PLAN SETS DOD TO DE SIZES DOT HERE ACCOUNTER ISSUANCE MUMBER OF PLAN SETS DOD TO DE MUMBER OF PLAN SETS DOT TO DE | LO STONE SAN FRANCISCO NT OF BUILDING INSERTION ALEXANDED DEPARTMENT OF TOTEL OF SOM EBANJISCO FOR LILD AN ACCORDANCE WITH THE CATIONS SUBMITTED HEREWITH AND FILE DESCRIPTION AND FOR THE FILE SET FORTH. SATE LILD AN ACCORDANCE WITH THE SATE LILD AN ACCORDANCE WITH AND SATE LILD AN ACCORDANCE WITH THE SATE LILD AN ACCORDANCE WITH THE SATE SATE LILD AN ACCORDANCE WITH THE SAT | |
|---|---|--|---|
| Control of the c | ION ION ION INPROVED APPLICATION FOR BUILDING PERMITMENT of the BUILDING ATTERNORM ADDITIONS, ALTERATIONS OR REPAIRS ADDITIONS, ALTERATIONS OR REPAIRS FORM 3 OTHER AGENCIES REVIEW RECUIRED FORM 3 OTHER AGENCIES REVIEW RECUIRED FORM 3 OTHER AGENCIES REVIEW RECUIRED FORM 8 OVER-THE-COUNTER ISSUANCE MUMBER OF PLAN SETS V DONT WITT ABOVE THE AGENCIES REVIEW MUMBER OF PLAN SETS V DONT WITT ABOVE THE AGENCY THE AGE | LO STONE SAN FRANCISCO NT OF BUILDING INSERTION ALEXANDED DEPARTMENT OF TOTEL OF SOM EBANJISCO FOR LILD AN ACCORDANCE WITH THE CATIONS SUBMITTED HEREWITH AND FILE DESCRIPTION AND FOR THE FILE SET FORTH. SATE LILD AN ACCORDANCE WITH THE SATE LILD AN ACCORDANCE WITH AND SATE LILD AN ACCORDANCE WITH THE SATE LILD AN ACCORDANCE WITH THE SATE SATE LILD AN ACCORDANCE WITH THE SAT | |
| Control of the c | ICIN ICIN ICIN | LO STONE SAN FRANCISCO NT OF BUILDING INSERTION ALEXANDED DEPARTMENT OF TOTEL OF SOM EBANJISCO FOR LILD AN ACCORDANCE WITH THE CATIONS SUBMITTED HEREWITH AND FILE DESCRIPTION AND FOR THE FILE SET FORTH. SATE LILD AN ACCORDANCE WITH THE SATE LILD AN ACCORDANCE WITH AND SATE LILD AN ACCORDANCE WITH THE SATE LILD AN ACCORDANCE WITH THE SATE SATE LILD AN ACCORDANCE WITH THE SAT | |
| MPT ± B | MAR 25 1997 MAR 25 1997 MAR 25 1997 MAR 25 1997 MAR 25 1997 APPLICATION FOR BUILDING PERIMIT NEED ADDITIONS, ALTERATIONS OR REPAIRS FORM 3 OTHER AGENCIES REVIEW REQUIRED FORM 8 OTHER AGENCIES REVIEW REQUIRED PORM 8 OTHER AGENCIES REVIEW REQUIRED MUMBER OF PLAN SETS OF 2000 MODE THIS UNE TO PLANSMOT TO E PLANSMOT TO E PLAN | LO STONE SAN FRANCISCO NT OF BUILDING INSERTION ALEXANDED DEPARTMENT OF TOTEL OF SOM EBANJISCO FOR LILD AN ACCORDANCE WITH THE CATIONS SUBMITTED HEREWITH AND FILE DESCRIPTION AND FOR THE FILE SET FORTH. SATE LILD AN ACCORDANCE WITH THE SATE LILD AN ACCORDANCE WITH AND SATE LILD AN ACCORDANCE WITH THE SATE LILD AN ACCORDANCE WITH THE SATE SATE LILD AN ACCORDANCE WITH THE SAT | |
| MPT & B Image: State Processing of the State Pro | APPLICATION FOR BUILDING PERMITTATECTOR ADDITIONS, ALTERATIONS OR REPAIRS FORM 3 OTHER AGENCIES REVIEW REQUIRED FORM 8 OVER THE-COUNTER ISSUANCE MUMBER OF PLAN SETS OF 000 THE AGENT OF 000 MUMBER OF PLAN SETS OF 000 THE AGENT OF 000 3/2/97 OVER THE-COUNTER ISSUANCE MUMBER OF PLAN SETS OF 000 THE AGENT OF 000 3/2/97 OVER THE OF PLAN SETS OF 000 THE AGENT OF 000 3/2/97 OVER THE OF PLAN SETS OF 000 THE AGENT OF 000 3/2/97 OVER THE OF PLAN SETS OF 000 THE AGENT OF 000 3/2/97 OVER THE OF PLAN SETS OF 000 THE OF 000 MUMBER OF PLAN SETS OF 000 THE AGENT OF 000 MUMBER OF PLAN SETS OF 000 THE AGENT OF 000 MUMBER OF PLAN SETS OF 000 THE AGENT OF 000 MUMBER OF PLAN SETS OF 000 THE AGENT OF 000 MUMBER OF PLAN SETS OF 000 THE AGENT OF 000 MUMBER OF PLAN SETS OF 000 THE AGENT OF 000 MUMBER OF PLAN SETS OF 000 THE AGENT OF 000 MUMBER OF PLAN SETS OF 000 MUMBER OF 000 MUMBER OF PLAN SETS OF 000 MUMBER OF 000 MUMBER OF PLAN SETS OF 000 MUMBER OF 000 MUMBER OF 000 MUMBER OF 000 MUMBER OF 000 MUMBER OF PLAN SETS OF 000 MUMBER OF PLAN SETS O | LO STONE SAN FRANCISCO NT OF BUILDING INSERTION ALEXANDED DEPARTMENT OF TOTEL OF SOM EBANJISCO FOR LILD AN ACCORDANCE WITH THE CATIONS SUBMITTED HEREWITH AND FILE DESCRIPTION AND FOR THE FILE SET FORTH. SATE LILD AN ACCORDANCE WITH THE SATE LILD AN ACCORDANCE WITH AND SATE LILD AN ACCORDANCE WITH THE SATE LILD AN ACCORDANCE WITH THE SATE SATE LILD AN ACCORDANCE WITH THE SAT | |
| APPLICATION FOR BUILDING PERMITTY ADDITIONS, ALTERATIONS OR REPAIRS FORMAGE OF HAR ACENCES REVIEW REQUIRED FORMAGE OF PLAN SETS MARDET ONS, ALTERATIONS OR REPAIRS MARDET ONS | APPLICATION FOR BUILDING PERMITTING OF THE OTHER OF THE ADDITIONS, ALTERATIONS OR REPAIRS ADDITIONS, ALTERATIONS OR REPAIRS FORM 3 OTHER AGENCIES REVIEW REQUIRED FORM 3 OTHER AGENCIES REVIEW REQUIRED FORM 8 OVER THE COUNTER ISSUANCE NUMBER OF PLAN SETS OF THE AGONT TO B PLANCARD STECRE MUMBER OF PLAN SETS OF THE AGONT AND STECHARD ACCORDING TO TO PURPOSE HEREINAF ON STRUCTURE OF THE AGONT AND STECHARD STATE AGONT STELLAR STATE AGONT AND STELLAR STATE AGONT AND STELLAR STATE AGONT AND STELLAR ACCORDING TO TO PURPOSE HEREINAF ON STRUCTURE OF THE AGONT AND STELLAR STATE AGON | LO STONE SAN FRANCISCO NT OF BUILDING INSERTION ALEXANDED DEPARTMENT OF TOTEL OF SOM EBANJISCO FOR LILD AN ACCORDANCE WITH THE CATIONS SUBMITTED HEREWITH AND FILE DESCRIPTION AND FOR THE FILE SET FORTH. SATE LILD AN ACCORDANCE WITH THE SATE LILD AN ACCORDANCE WITH AND SATE LILD AN ACCORDANCE WITH THE SATE LILD AN ACCORDANCE WITH THE SATE SATE LILD AN ACCORDANCE WITH THE SAT | |
| AUDITIONS, ALLERATIONS OF REPAIRS PORMAGE OPERATIONS OF REPAIRS | AUDITIONS, ALTERATIONS OF REPAIRS PORM 3 OTHER AGENCIES REVIEW REQUIRED FORM 8 OVER THE COUNTER ISSUANCE NUMBER OF PLAN SETS OF SOME THE AGENT STORE NUMBER OF PLAN SETS OF SOME THE AGENT STORE NO SOME TO SOME THE AGENT STORE NO SOME THE AGENT STORE | ALEPHANAGE OF POLYATIMENT OF TOLE OF STON EBANAMISCO FOR BUILD AN ACCORDANCE WITH THE CATIONS SUBMITTED HEREWITH AND THE DESCRIPTION AND FOR THE FTER SET FORTH. LICOTALION S/F 2629-21 MICONAL MICON | |
| PORMAG | APPENDENT OF PERMISSION OF OUR PERMISSION TO PERMISSION T | ALL APPLICANTS ULL APPLICANTS | |
| PORM 8 COURT THE COUNTER ISSUMCE PARAMETER SET PORTH. PORT THE PORT THE PORT THE PORT THE PORT TO PORT TO PORT THE PORT TO | PORM 8. POVER-THE-COUNTER ISSUANCE NUMBER OF PLAN SETS H STATE ABOVE THIS LINE & NUMBER OF PLAN SETS H STATE ABOVE THIS LINE & NUMBER OF PLAN SETS H STATE ABOVE THIS LINE & NUMBER OF PLAN SETS H STATE ABOVE THIS LINE & NUMBER OF PLAN SETS H STATE ABOVE THIS LINE & NUMBER OF PLAN SETS H STATE ABOVE THIS LINE & NUMBER OF PLAN SETS H STATE ABOVE THIS LINE & NUMBER OF PLAN SETS H STATE ABOVE THIS LINE & NUMBER OF PLAN SETS H STATE ABOVE THIS LINE & NUMBER OF PLAN SETS H STATE ABOVE THIS LINE & NUMPORE THIS LINE & NUMBER OF PLAN SETS H STATE ABOVE THIS LINE & NUMPORE THIS LINE & NU | CATIONS SUBMITTED HEHEWITH AND SCORE THE DESCRIPTION AND FOR THE FTER SET FORTH. SCORE UNIT SCORE | |
| PATTY PATTY <td< td=""><td>UNIMBER OF PLAN SETS UNDER HERE ABOVE THIS LINE W WEIGHT ABOVE THIS LINE W WITH ABOVE THIS LINE</td><td>DATE S DATE S LLL APPLICANTS S LUL APPLICANTS S LIL APPLICANTS S VES MIRE TO A S VES MIRE TO A NO C Prove To Application NO C State To Application NO C Prove To Applicatio</td><td></td></td<> | UNIMBER OF PLAN SETS UNDER HERE ABOVE THIS LINE W WEIGHT ABOVE THIS LINE W WITH ABOVE THIS LINE | DATE S DATE S LLL APPLICANTS S LUL APPLICANTS S LIL APPLICANTS S VES MIRE TO A S VES MIRE TO A NO C Prove To Application NO C State To Application NO C Prove To Applicatio | |
| PATTY PATTY <td< td=""><td>1110 - Ashbury Pender 8/7923 3-25-97 8.000 2 m INFORMATION TO BE FURNISHED BY AN LEGAL DESCRIPTION OF EXISTING BU WITHER OF THE DESCRIPTION OF BUILDING AFTER PROPOSE WITHER OF</td><td>DATE S DATE S LLL APPLICANTS S LUL APPLICANTS S LIL APPLICANTS S VES MIRE TO A S VES MIRE TO A NO C Prove To Application NO C State To Application NO C Prove To Applicatio</td><td></td></td<> | 1110 - Ashbury Pender 8/7923 3-25-97 8.000 2 m INFORMATION TO BE FURNISHED BY AN LEGAL DESCRIPTION OF EXISTING BU WITHER OF THE DESCRIPTION OF BUILDING AFTER PROPOSE WITHER OF | DATE S DATE S LLL APPLICANTS S LUL APPLICANTS S LIL APPLICANTS S VES MIRE TO A S VES MIRE TO A NO C Prove To Application NO C State To Application NO C Prove To Applicatio | |
| March Program March Program March Program March Program INFORMATION TO BE FURNISHED BY ALL APPLICANTS Integram March Program INFORMATION TO BE FURNISHED BY ALL APPLICANTS Integram March Program INFORMATION TO BE FURNISHED BY ALL APPLICANTS Integram March Program INFORMATION TO BE FURNISHED BY ALL APPLICANTS Integram March Program INFORMATION TO BE FURNISHED BY ALL APPLICANTS Integram March Program INFORMATION TO BE FURNISHED BY ALL APPLICANTS Integram March Program INFORMATION TO BE FURNISHED BY ALL APPLICANTS Integram March Program INFORMATION TO BE FURNISHED BY ALL APPLICANTS Integram March Program INFORMATION TO BE FURNISHED TO ALL APPLICANTS Integram March Program INFORMATION TO BE FURNISHED TO ALL APPLICANTS Integram March Program INFORMATION TO BE FURNISHED TO ALL APPLICANTS Integram March Program INFORMATION TO BE FURNISHED TO ALL APPLICANTS Integram March Program INFORMATION TO BE FURNISHED TO APPLICANT Integram March Program March Program INFORMATION TO TO BE FURNISHED TO APPLICANT Integram March Program March Program </td <td>B17923 3-26-97 B. DODE INFORMATION TO BE FURNISHED BY A LEGAL DESCRIPTION OF EXISTING B CONTRACTOR / BUDGLINE / CAMPBED DESCRIPTION OF BUDDLINE / CONTRACTOR CONTRACTOR NO DE CONTRACTOR NO DE</td> <td>LUL APPLICANTS</td> <td></td> | B17923 3-26-97 B. DODE INFORMATION TO BE FURNISHED BY A LEGAL DESCRIPTION OF EXISTING B CONTRACTOR / BUDGLINE / CAMPBED DESCRIPTION OF BUDDLINE / CONTRACTOR CONTRACTOR NO DE CONTRACTOR NO DE | LUL APPLICANTS | |
| LEGAL DESCRIPTION OF DESTING BUILDING Interaction of the second of | LEGAL DESCRIPTION OF EDISTING B THE THE OF DESCRIPTION OF EDISTING B THE OWER OF THE OWER OF | HULDONG HALOCCOR CLASS BALICOR ED ALTERATION VES MICH SCORE NO CLASS PROMA PROM | |
| Image: Answer () Image: Answer () <th< td=""><td>WITTING OF CHARTER DIAL OF AND OF DESCRIPTION OF BUILDING AFTER PROPOSE WITTING OF CHARTER DIAL OF DESCRIPTION OF BUILDING AFTER PROPOSE WITTING OF CHARTER DIAL OF DESCRIPTION OF BUILDING AFTER PROPOSE WITTING OF CHARTER DIAL OF DESCRIPTION OF BUILDING AFTER PROPOSE WITTING OF CHARTER DIAL OF DESCRIPTION OF BUILDING AFTER PROPOSE WITTING OF CHARTER DIAL OF DESCRIPTION OF BUILDING AFTER PROPOSE WITTING OF CHARTER DIAL OF DESCRIPTION OF BUILDING AFTER PROPOSE WITTING OF CHARTER DIAL OF DESCRIPTION OF BUILDING AFTER PROPOSE WITTING OF CHARTER DIAL OF DESCRIPTION OF BUILDING AFTER PROPOSE WITTING OF CHARTER DIAL OF DESCRIPTION OF BUILDING AFTER PROPOSE WITTING OF CHARTER DIAL OF DESCRIPTION OF BUILDING AFTER PROPOSE WITTING OF CHARTER DIAL OF DESCRIPTION OF BUILDING AFTER PROPOSE WITTING OF CHARTER DIAL OF DESCRIPTION OF BUILDING AFTER PROPOSE WITTING OF CHARTER DIAL OF DESCRIPTION OF BUILDING AFTER PROPOSE WITTING OF CHARTER DIAL OF DESCRIPTION OF BUILDING AFTER PROPOSE WITTING OF CHARTER DIAL OF DESCRIPTION OF BUILDING AFTER PROPOSE WITTING OF CHARTER DIAL OF DESCRIPTION OF BUILDING AFTER PROPOSE WITTING OF CHARTER DIAL OF DESCRIPTION OF BUILDING AFTER PROPOSE WITTING OF CHARTER DIAL OF DESCRIPTION OF BUILDING AFTER PROPOSE WITTING OF CHARTER DIAL OF DESCRIPTION OF BUILDING AFTER PROPOSE WITTING OF CHARTER DIAL OF DESCRIPTION OF BUILDING AFTER PROPOSE WITTING OF CHARTER DIAL OF DESCRIPTION OF BUILDING AFTER PROPOSE WITTING OF CHARTER DIAL OF DESCRIPTION OF BUILDING AFTER PROPOSE WITTING OF CHARTER DIAL OF DESCRIPTION OF</td><td>ED ALTERATION</td><td></td></th<> | WITTING OF CHARTER DIAL OF AND OF DESCRIPTION OF BUILDING AFTER PROPOSE WITTING OF CHARTER DIAL OF DESCRIPTION OF BUILDING AFTER PROPOSE WITTING OF CHARTER DIAL OF DESCRIPTION OF BUILDING AFTER PROPOSE WITTING OF CHARTER DIAL OF DESCRIPTION OF BUILDING AFTER PROPOSE WITTING OF CHARTER DIAL OF DESCRIPTION OF BUILDING AFTER PROPOSE WITTING OF CHARTER DIAL OF DESCRIPTION OF BUILDING AFTER PROPOSE WITTING OF CHARTER DIAL OF DESCRIPTION OF BUILDING AFTER PROPOSE WITTING OF CHARTER DIAL OF DESCRIPTION OF BUILDING AFTER PROPOSE WITTING OF CHARTER DIAL OF DESCRIPTION OF BUILDING AFTER PROPOSE WITTING OF CHARTER DIAL OF DESCRIPTION OF BUILDING AFTER PROPOSE WITTING OF CHARTER DIAL OF DESCRIPTION OF BUILDING AFTER PROPOSE WITTING OF CHARTER DIAL OF DESCRIPTION OF BUILDING AFTER PROPOSE WITTING OF CHARTER DIAL OF DESCRIPTION OF BUILDING AFTER PROPOSE WITTING OF CHARTER DIAL OF DESCRIPTION OF BUILDING AFTER PROPOSE WITTING OF CHARTER DIAL OF DESCRIPTION OF BUILDING AFTER PROPOSE WITTING OF CHARTER DIAL OF DESCRIPTION OF BUILDING AFTER PROPOSE WITTING OF CHARTER DIAL OF DESCRIPTION OF BUILDING AFTER PROPOSE WITTING OF CHARTER DIAL OF DESCRIPTION OF BUILDING AFTER PROPOSE WITTING OF CHARTER DIAL OF DESCRIPTION OF BUILDING AFTER PROPOSE WITTING OF CHARTER DIAL OF DESCRIPTION OF BUILDING AFTER PROPOSE WITTING OF CHARTER DIAL OF DESCRIPTION OF BUILDING AFTER PROPOSE WITTING OF CHARTER DIAL OF DESCRIPTION OF BUILDING AFTER PROPOSE WITTING OF CHARTER DIAL OF DESCRIPTION OF BUILDING AFTER PROPOSE WITTING OF CHARTER DIAL OF DESCRIPTION OF | ED ALTERATION | |
| Image: Addition of the second of the seco | ATTIME OR DESTINGTION THE DESTINGTION AND COLLARS / OTTOCOMPLIANCE ADDRESS CONTRACTOR OF THE DESTINGTION OF THE DESTINGTION ON EXAMPLESSION OF THE DESTINGTION OF THE DESTINGTION ON ATTOC OF THE DESTINGTION OF THE DESTINGTION OF THE DESTINGTOON OF THE DESTINGTOON OF THE DESTINGTOON OF THE DESTINGTO | 40000 €248 (000.00 (0 | |
| Image: Description in the product of the product o | CONTRACTOR AND A CONTRACT AND A CONT | YES μοτοκί το κ YES μοτοκί το κ YES μοτοκ μοτοκ< | |
| Instrumental properties Instrumental for the second and the second | HATCO Remodeling & Court. 150-To land St #3 SF | 94124 550-1975 427966 0 2898 | |
| Histogram | Bathlooy & Ketchen Romodol - Thum Permita | | |
| ADDITIONAL INFORMATION In Destination of the construction of the cons | Bathloory & Kitchen Romodol - Thum Permits | bin & thetical | 1 |
| ADDITIONAL INFORMATION Inf Deal we addition of the construction of the consthe construction of the construction of the constructi | I UNINI 19 | | |
| ADDITIONAL INFORMATION (17) DOLET NOTICES (18) CONTINUE OF DUCK (18) CONTINUE OF DUCK <td>KITCHEN : CAPINETS / COUNTEL</td> <td></td> <td></td> | KITCHEN : CAPINETS / COUNTEL | | |
| Interpretendence YES Interpretendence | BATHINDOM: MN M/ SINK/ TOILET | · · · · · · · · · · · · · · · · · · · | |
| Instrume To Recovery NO Control of the Marked Structure | | TOTAL FIRST FIRST FIRST | |
| The Section of the section denotes the section of the construction of the constructio | DR STORY TO BULLONGT NO DI CONTENUIS OF PROXT ST EXTENSION TO I | STRUE (0) | |
| IMPORTANT NOTICES No portion of building on the character of the occupancy or use without fine doubling a Building Code. NOTICE TO APPLICANT No portion of building on the character of the occupancy or use without fine doubling a Building Code. No portion of building on the character of the occupancy or use without fine doubling a Building Code. No portion of building code and Guing construction, to be does rite of Code of the Code and Son Francisco IT to Building Code. No portion of building Code, the building Bould Code. Answer to Son Francisco Building Code, the building Bould Book Son Francisco IT and Son Fran | | CULIF, CONTINE LATE INC. | |
| No change shall be made in the change. See San Francisco Y use whord find oblining a Building Code. NOLD HARDLESS CLAUSE: The paintifield() by accordance of the pamel, agrine() by accordance of the sock is a suborn and the pamel, agrine() by accordance of the sock is a suborn and the pamel, agrine() by accordance of the sock is a suborn and the pamel, agrine() by accordance of the sock is a suborn and the pamel, agrine() by accordance of the sock is a suborn and the pamel, agrine() by accordance of the sock is a suborn and the pamel, agrine() by accordance of the sock is a suborn and the pamel, agrine() by accordance of the sock is a suborn and the pamel, agrine() by accordance of the sock is a suborn and the pamel, agrine() by accordance of the sock is and the pamel, agrine() by accordance of the sock is | אין כלאדוערדומיו (איראי איראי איר איראיזאייגא איראיזא איראיזאייגא איראיזאייג | ADDREAS | |
| No portion of building core structure or certifying construction, to be cover than 60° to 2000 (Stan Francisco), and to building cover and structure or the soft of the soft the soft the soft of the soft of the soft of the soft | IMPORTANT NOTICES No change shall be made in the character of the occupancy or use without first obtaining a Building with character of the occupancy or use without first obtaining a Building so that the state of bui | NOTICE TO APPLICANT ISS CLAUSE: The parmitise(s) by acceptance of the permit, agree(s) to indemnity the City and County of San Francisco from and against any and all claims. | |
| And adding to be in the set of the | No portion of building or structure or scattoking used during construction, to be closer than 50° to any wire containing more than 750 yoks. See Sec. 385, California Penal Code. | rancisco against all such claims, demends or actions. | |
| etcal prode fines an out the same as about include proving convertigends them to be approximated to the department for approximation walk and walk bodings required must be applied to the department for approximation of the labor code, for the performance of the user's term with the permit is accord, the user's code, for the performance of the user's code, for the performance of the user's term with the permit is accord, the user's code, for the performance of the user's term with the permit is accord, the user's term with the permit is accord, the user's code, for the performance of the user's term with the permit is accord, the user's code, for the performance of the user's term with the permit is accord, the user's code, for the performance of the user's term with the permit is accord, the user's code, for the performance of the user's term with the permit is accord, the user's code, for the user's term with the permit is accord, the user's code, for the performance of the user's term with the permit is accord, the user's code, baser's term with the permit is accord, the user's term with the permit is accord, the user's term work for which this permit is accord, the user's term with the permit is accord, the user's term with | Pursuant to san Handeo building Coo, the building permit shall be posted on the job. The applicant shall he owner is responsible for approved plans and application being kept at building site. | uve coverage under (I), or (II) designated below or shall indicate item (III), or (IV), it is applicable, if however item (V) is checked item (IV) must be checked as well. | |
| ANT STIDULATION DEGRED REPORTING TO F FAULD DE MAY BE APPOLLU. BULLDING ON PERMIT OF DECOLUPANCY GRANTED. WEN RECLARATED IN IS POSTED ON THE BULLDING OR PERMIT OF OCCUPANCY GRANTED. WEN RECLARATED NETRO THE BULLDING ON PERMIT OF OCCUPANCY GRANTED. WEN RECLARATE AN APPOLAL FOR THE BULLDING ON PERMIT OF OCCUPANCY GRANTED. WEN RECLARATE PART FOR THE BULLDING ON PERMIT OF OCCUPANCY GRANTED. WEN RECLARATE PART FOR THE BULLDING ON PERMIT OF OCCUPANCY GRANTED. WEN RECLARATE PART FOR THE BULLDING ON PERMIT. NO WORK SHALL BE STATED UNTIL A BUILDING PERMIT IS ISSUED. THS IS NOT A SULDING PERMIT. NO WORK SHALL BE STATED UNTIL A BUILDING DEGRET DI ARCHITECT DECOMPRET. The occid the work to be done is S100 or ima. I dividing a tradexis must have a clearance of not less than two inches tron at electical wires or equipment. The occid the work to be done is S100 or ima. I MERCHAPPORTATE BOX DOWNER ARCHITECT DEDSSEE ARCHITECT DEDSSEE I SUBSKE I ARCHITECT DEDSSEE ARCHITECT DEDSSEE I MERCHAPPORTATE BOX DOWNERE ARCHITECT DEDSSEE ARCHITECT DEDSSEE I MERCHAPPORTIS CERTIFICATION INFERSENCERTIFY MOD AGREE THAT IF A PERMIT IS ISSUED FOR THE PERMIT AND ALL LAWS AND ORDINANCES THERETO WILL BE COMPLED WITH. SUBJECT STATE AGAY | echall grade lines are not the same as shown revised denvings showing correct grade lines cuts and this together with complete details of returning walks and walk hotings required must be submitted to this department for approvel. () I. I the | nder pensity of perjuny one of the following declarations; are and will maintain a certificate of consent to set-insure for workers" | |
| APPROVAL OF THS APPLICATION DOES NOT CONSTRUCT AN APPROVAL FOR THE EXECUTION UNRING OF PLUMENSA INSTANTORS, A SPRANTE PERMITS ARE REQUIRED IF WRING AND PLUMENSA INST EC OFFANCE OSERANTE PERMITS ARE REQUIRED IF WRING AND PLUMENSA INST EC OFFANCE SERANTE PERMITS ARE REQUIRED IF PRIMIT IS ISSUED. In dwalings at instating materials must have a clearance of not less than two inches from at electrical wins or equipment. Implement is issued if the permit is assued, i tell not electrical wins or equipment. In dwalings at instating materials must have a clearance of not less than two inches from at electrical wins or equipment. Implement is issued in the electrical permit is assued, i tell not electrical wins or equipment. CHECK APPROPRIATE BOX DOWNER In ACHITECT DARCHITECT DESSEE Implement is issued in the electrical permit is issued in the control form with the control worked in the permit is issued in the original activity a control of the control is complement of enviore worker in this application, kut is the provisions of The PERMIT AND ALL LAWS AND ORDINANCES THERETO WILL BE COMPLED WITH. | ANY STIDULATION RECORDED VIRTIE CODE MAY BE APPOLED. | work for which this permit is issued. ave and will maintain workers' compensation insurance, as required by Section | |
| THES IS NOT A BUILDING PERMIT. NO WORK SHALL BE STARTED UNTIL A BUILDING PULL OF DECOMPLEY OF THE ADDRESS OF THE STARTED UNTIL A BUILDING PERMIT IS ISSUED. III. The cost of the work to be done is \$100 or line. III. The cost of the work to be done is \$100 or line. III. The cost of the work to be done is \$100 or line. III. The cost of the work to be done is \$100 or line. III. The cost of the work to be done is \$100 or line. III. The cost of the work to be done is \$100 or line. IIII. The cost of the work to be done is \$100 or line. III. The cost of the work to be done is \$100 or line. IIII. The cost of the work to be done is \$100 or line. III. Check appRopriate. IIII. The cost of the work to be done is \$100 or line. IIII. Check appRopriate. IIIII. The cost of the work to be done is \$100 or line. IIII. Check appRopriate Box IIIII. The cost of the work to be done is \$100 or line. IIII. Check appRopriate Box IIIIIIIIIIIIIIIIIIIIIIIIIIIIIIIIIIII | APPROVAL OF THIS APPLICATION DOES NOT CONSTITUTE AN APPROVAL FOR THE LECTRICAL WIRKING OR PLUMEING INSTALLATIONS. A SEPARATE PERMIT FOR THE WIRKING AND PLUMEING INSTALL CARACTER PERMIT FOR THE CARACTER PERMIT FOR THE CARACTER PERMIT FOR THE PLUMEINES DE PLUMEINS DE PLUMEINS DE PLUMEINES DE PLUMEINS DE PLUMEINS DE PL | ad, My workans' comparisation insurance contex and policy number are: | |
| Section where a equivariat. CHECK APPROPRIATE BOX DOWNER DIARCHTECT DOWNER DIARCHTECT DESSEE DAGENT CT CONTRACTOR DENSIONS OF THE PERMIT AND ALL LAWS AND ORDINANCES THERETO WILL BE COMPLED WITH. CONTRACTOR DENSIONS OF THE PERMIT AND ALL LAWS CHECK APPROVALUES CHECK APPROPRIATE BOX CONTRACTOR DENSIONS OF THE PERMIT AND ALL LAWS CHECK APPROVALUES CHECK APPROPRIATE SO AS TO BECOMPLED WITH. CONTRACTOR DENSIONS OF THE PERMIT AND ALL LAWS CHECK APPROVALUES CHECK APPROPRIATE SO AS TO BECOMPLED WITH. CONTRACTOR DENSIONS OF THE PERMIT AND ALL LAWS CHECK APPROVALUES CHECK APPROPRIATE SO AS TO BECOMPLED WITH. CONTRACTOR DENSIONS OF THE PERMIT AND ALL LAWS CHECK APPROVALUES CHECK APPROVALUES CHECK APPROPRIATE SO AS TO BECOMPLED WITH. CONTRACTOR DENSIONS OF THE PERMIT AND ALL LAWS CHECK APPROVALUES CHECK APPROVALUES CHECK APPROPRIATE SO AS TO BECOMPLED WITH. CHECK APPROPRIATE SO AS TO BECOMPLETE OF THE PERMIT AND ALL LAWS CHECK APPROPRIATE SO AS TO BECOMPLETE OF THE PERMIT AND ALL LAWS CHECK APPROPRIATE SO AS TO BECOMPLETED WITH. CHECK APPROPRIATE SO AS TO BECOMPLETE OF THE PERMIT AND ALL LAWS CHECK APPROPRIATE SO AS TO BECOMPLETE OF THE PERMIT AND ALL LAWS CHECK APPROPRIATE SO AS TO BECOMPLETE OF THE PERMIT AND ALL LAWS CHECK APPROPRIATE SO AS TO BECOMPLETE OF THE PERMIT AND ALL LAWS CHECK APPROPRIATE SO AS TO BECOMPLETE OF THE PERMIT AND ALL LAWS CHECK APPROPRIATE SO AS TO BECOMPLETE OF THE PERMIT AND ALL LAWS CHECK APPROPRIATE SO AS TO BECOMPLETE OF THE PERMIT AND ALL LAWS CHECK APPROPRIATE SO AS TO BECOMPLETE OF THE PERMIT AND ALL LAWS CHECK APPROPRIATE APPROPRITE APPROPRIATE APPROPRIATE APPROPRI | ANSWER IS "YES" TO ANY OF ABOVE QUESTIONS (10) (11) (12) (13) (22) OR (24). THIS IS NOT A SULDING PERMIT. NO WORK SHALL BE STARTED UNTIL A BUILDING PERMIT IS ISSUED. () 411. Tha | a cost of the work to be done is \$100 or insa. | |
| DUCKEE DAGENT DUCKEE DAGENT DUCKEE DAGENT DUCKEE DAGENT DUCKEE DAGENT DUCKEE DAGENT DUCKEE DAGENT DUCKEE DAGENT DUCKEE DAGENT DUCKEE DAGENT DUCKEE DUCKEEE | electrical wires or equipment. | ploy any person in any manner so as to become subject to the workers' | |
| APPLICATIN'S CERTIFY AND ARREE THAT IF A PERMIT IS ISSUED FOR THE CONSTRUCTION DESCRIBED IN THIS APPLICATION, ALL THE PROVISIONS OF THE PERMIT AND ALL LAWS AND CROINANCES THERETO WILL BE COMPLED WITH. | | ID of the Labor Code, that the permit herein applied for shall be deemed revoked. | |
| DESCRIBED IN THIS APPLICATION, ALL THE PROVISIONS OF THE PERMIT AND ALL LAWS AND ORDINANCES THERETO WILL BE COMPLED WITH. 3-28-97 | APPLICANT'S CERTIFICATION work | which this permit is issued. I will employ a contractor who complete with the tent compensation laws of California and who, prior to the commencement of any rix, will ble a completed copy of this form with the Central Permit Bureau. | |
| Signalante of Appligant or Agent Date | DESCRIBED IN THIS APPLICATION, ALL THE PROVISIONS OF THE PERMIT AND ALL LAWS AND ORDINANCES THERETO WILL BE COMPLIED WITH, | | |
| | Signalume of A | opugant or regent Date | |

•

| | Exhibit C | | · |
|--|--|--|--|
| PERMIT COL PERMIT | E P P P P D D P CRT_PC PAD-PC PAD-PC D D P CRT_PC PAD-PC PAD-PC PAD-PC U CRT_PC PAD-PC PAD-PC | | MAR 01, 986-960352 |
| APPLICATION FOR BUILDING PER ADDITIONS, ALTERATIONS OR REF FORM 3 OTHER AGENCIES REVIEW REC FORM 8 V OVER-THE-COUNTER ISSUANCE | AIRS APPLICATION IS HEREB BUILING INSPECTION PERMISSION TO BUILING INSPECTION PERMISSION TO BUILING INSPECTION | OF BUILDING INSPECTION WADE TO THE DEPARTMENT OF N OF SAN EPANCISCO FOR OT TO ACCORDINGE WITH THE TO SUMMETED EREWITH AND COSCILIENTIAL OF FOR THE | APPROV |
| Z NUMBER OF PLAN SETS M. MITE RED 3/1/96 TRUNKTRG TUSKITSC 2015 1/200 1/ | | 67. 2629/21 | OSHA APPROVAL RECOD |
| HAU TITLE OF DOMESTIN. (SIN HOL OF STORMES OF V-N OCUMANCE: / BASEDUCTINA OCUMANCE: / BASEDUCTINA OCUMANCE: / BASEDUCTINA (N) THE OF CONSTIN. (S) THE | | | → / → → → → → → → → → → → → → → → → → → |
| (NE a ALTA BANKAY, Det CONTINUED YES CI VES CI CONTINUED (NO ACTION CONTINUED NO ACTION NO ACTION ADD (NO ACTION CONTINUED NO ACTION CONTINUED ADD (NO ACTION CONTINUED ALTON CONTINUED ADD (NO ACTION CONTINUED ALTON CONTINUED ADD (NO ACTION CONTINUED ALTON CONTINUED ALTON CONTINUED ADD (NO ACTION CONTINUED ALTON | NO 3 | INO 28 EPERATO | NO 28 NONTE CONTINUE AT DEPT3 2. 3. 3. |
| 117 DESTING AT STATISTIC STORT OF BUSINESS STORT | TATZ IN DOES TICS ALTERA OPEATEOREC ON P ENDAN PT. ENTENDION TO BUIL MONT PES CI. CON LOTTI IN TER 3 | LONGI NU ZU CALENATION NG RUSO. YES C CONSTITUTE A CHANNEL NOM NO 2 CONSTITUTE A CHANNEL | <u>уеле</u> Yes с Мож 9633 |
| Important control Labert Istudies and approximation of the company of the important of the importan | ton, to be closer than 50° to at Code. It be posted on the job. The building site. It southers transformed inter- ting contract site inter- site contract site contract site inter- site contract site contract site inter- site contract site site contract site site site site site site site sit | NOTICE TO APPLICANT CAUSE: The permitted() by acceptance of the permit the City and Coulty of San Francisco from operation the City and Coulty of San Francisco from operation the permitting of San Francisco and to assume the di- fice of Santa and Santa Santa Santa Santa Santa a coverage under (1), or (1) designated before or shall for a provision of Santa Santa Santa Santa Santa Santa a provision of Santa Santa Santa Santa Santa Santa a provision of Santa Santa Santa Santa Santa a provision of Santa Santa Santa Santa Santa a provision of Santa Santa Santa Santa Santa Santa a provision of Santa Santa Santa Santa Santa a provision of Santa Santa Santa Santa Santa Santa (1) or pertury one of the following declarations: a part with mention a certificate of consent to set ansatsion, as provided by Saction 3700 of the Labor Code, of for which This Santa | etense of the City al State of California, ti Scate item (31), or (1 p) be checked as wi sit-insure for workd for the performance |
| BULDING NOT TO BE OCCUPRED UNTL CERTIFICATE OF STWA ON THE BUILDING OR PERMIT OF OCCUPRINCY GRANTED, WE APPROVAL OF THIS APPLICATION ODES NOT CONSTITUTE EXECTIVICAL WIRING OR FLUMBING INSTALLATERS. A WIRING AND FLUMBING MUST BE OBTIMISED WIRING AND FLUMBING MUST BE OBTIMISED THIS IS YEST TO BUILDING PERMIT. NO WORK SHALL BE ST PERMIT IS ISSUED. In dynamic and induction permit. Now ORE SHALL BE ST PERMIT IS ISSUED. In dynamic and induction permit. Now ORE SHALL BE ST PERMIT IS ISSUED. CHECK APPROPRIATE BOX DOWNER DARCHITECT XENGINEER | L COMPLETION IS POSTED () II. I have SIN REGUIRED. STO AN APPROVAL FOR THE STO ADATE PERMIT FOR THE REGUIRED IF (13) IZ2 OR (24). Policy ARTED UNTIL A BUILDING () III. The C least than two inches from all () IV. I certion ample Least than two inches from all () IV. I certion STO IV. I certion IV. I certion | and well maintain worker's compensation insurance, at the work is dire Labor Coce, for the performance of the work is d. My workern' compensation insurance carrier and policy Mumber | number are: mit is issued, I shak ubject to the work understand that in sation provisions of Sec to be deemed involve |
| LESSEE A AGENT WITH POWER OF ATTORN D CONTRACTOR D ATTORNEY IN FACT APPLICANT'S CERTIFICAT LHEREBY CERTIFY AND AGREE THAT IF A PERMIT IS ISSUED DESCRIBED IN THIS APPLICATION, ALL THE PROVISIONS OF T AND ORDINALSS THERETO WILL BE COMPLED WITH. 9000-03 (REV. 295) | | by as the owner (or the segment for the owner) that in the method that permit a second i will employ a contractor when the permanent is seen of Calibratic and who, prior to the will be permanent copy of this form with the Central Per with the permanent of the central Per permanent of the permanent of the p | who complies with a commencement of armit Bursau. 3 /1 /9/ |

•

. .--

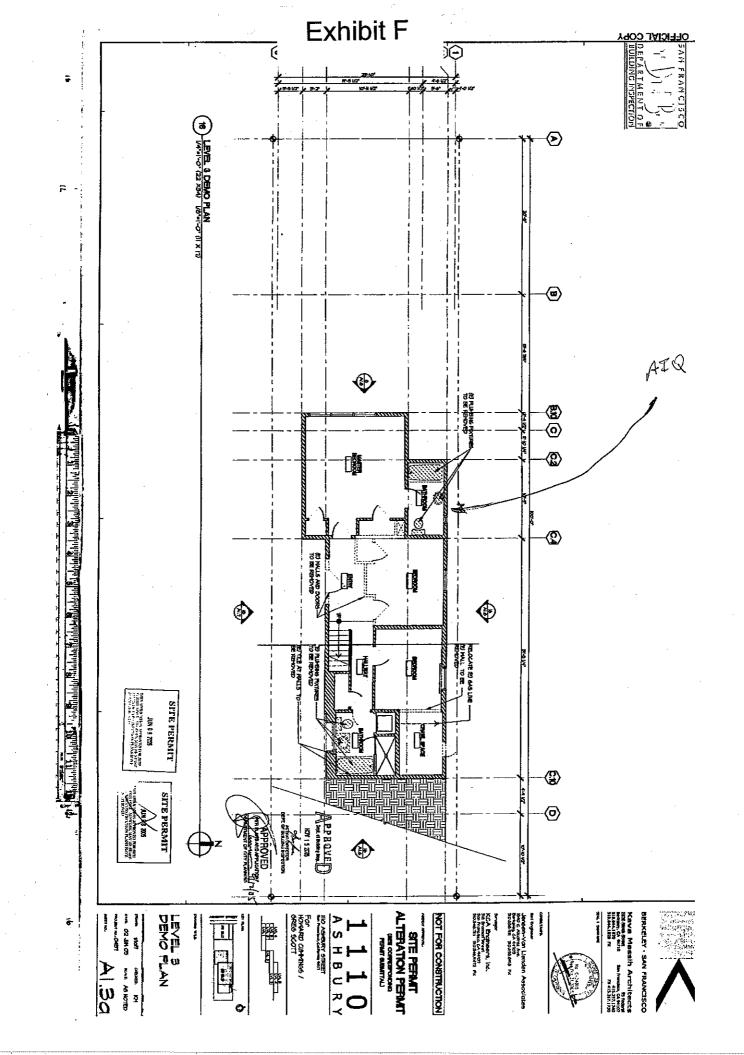
.

ľ, (E) 2755 TUP 82 2-#4 25-01 (L) REAR FROTING CAPPING 4-8 _ Prop. Topp Stores E wight but be the first of the contained in the contained in the contained in the contained of the contained (D) COTE. FTG (ONE STOPT) 2 Ter It <u>k</u> 1 1. CONCRETE: fc-2500[5] 2. FEBORS TO HE ASTM-4-615 #4 fy-40000 ps] NOTES (Two Stoples) 30--01 enteries Enteries 0-10 00-0 P AZ り い い COHE STOPTO 12-0 HIN DI (EXERSTUP 1-0.5 ð ATQ e 9 5 2000 -5/8" 4 -0 - 12" months 84-0 - 12" 12" - 10-14 84-0 - 12" 12" -(N-Prid # a @ o.c. Ę PROVIDE SMOKE DETECTOR(S) PER SPBC SEC. 1210 (a) inaciela Búi RECEIVED . ۲ ALC ALCOLUTION MAR 0 1 1995 start of work ca ing cell 558 || 558-8030. ASIBULT ST. 600 NO. FIG PERILS DESIGN & ENVINEER PLOCK=2629 LOT=2 POJECT TITLE 0 JOCATION : (415) 495-513 Foor Inca nhales 5.0 1.0 app proper ~ 아이가 아이는 아이 クヨコマ 96004 ç Z

1.127

Exhibit D

| H SAN FR | ANCISCO F | Exhibit E | SITE PERMIT | App |
|----------|--|--|---|--|
| | | PROVED | JUN 0 0 2005 | MOV 0 8 2005 MOV 0 8 2005 MAR 1 8 20 |
| | J INSPECTION | IOV 1 5 2005 | THIS APPLICATION APPROVED FOR SITE PERMIT ONLY. NO WORK MAY BE START ED UNTIL CONSTRUCTION PLANS HAVE BEEN APPROVED. | |
| | | GENCIES REVIEW REQUIRED | APPLICATION IS HEREBY MADE TO THE DE BUILDING INSPECTION OF SAN FRANCISC PERMISSION TO BUILD IN ACCORDANCES AND SPECIFICATIONS SUBMITTED HEREW | ANCISCO SPECTION PARTMENT OF Q FOR UTDITHE PLANS |
| | | ОГ PLANSETS | ACCORDING TO THE DESCRIPTION AND PEREINAFTER SET FORTH. TE ABOVE THIS LINE ▼ BLOCK & LOT BLOCK & LOT BLO | 9 + LOTZI |
| | 1072442 11 | 115/05 \$50- | | |
| | (44) TYPE OF CONSTR. (5A) NO. DF STORES OF STORES OF (4) TYPE OF CONSTR. (5) NO. OF (4) TYPE OF CONSTR. (5) NO. OF (4) TYPE OF CONSTR. (5) NO. OF (4) STORES OF OCOUPANCY: (10) IS AUTO RUNNAY 0 BE CONSTRUCTED OR ALTERED? (14) GBEERAL CONTRACTOR (15) OWNER-LECTRACTOR TO SECONSTRUCTED (15) OWNER-LECTRACTOR C.U.M. A (16) WRITE IN DESCRIPTION OF ALL WORK T (16) WRITE IN DESCRIPTION OF ALL WORK T | LEGAL DESCR (GA) NO. OF BASEMENTS AND CELLARS: C SINGC | IPTION OF EXISTING BUILDING | CCUP CLASS CCUP CLASS CUP CLASS CUP CLASS CUP CLASS COVECLING CUP CLASS COVECLING |
| | ROUTE TO REAL ADDITIONAL HEIGHT OR STORY TO BULLDING? 21) WILL SDEWALK SPACE BE REPARED OR ALTERED? | BATHROOM : REL AT REAM I SI D'G AT STR. MAJDR. MAJDR. MAJDR. ADDIT VES 0 (16) F (17 8 YES, STATE ADDIT VES 0 (16) F (17 8 YES, STATE ADDIT VES 0 (22) WILL BUILDING EXTEND REPORT NO PROFERING LINE? | OCATED OF LITCHE DE. (N) FRNT DOG SET. REMOVED OF T SET. REMOVED OF T INFORMATION (19) DOES THIS ALTERATION CREATE DECK OR HORZ FT. CREATE DECK OR HORZ FT. CREATE DECK OR HORZ DELITIFY FTS, SHOW YES D | ILE ALEADINA FIREDIALE SUBMITTAL. 0) IF (19) IS YES, STATE REV GROUND FLOGRAREA 9) DOES THIS AL TERATION CONSTITUTE A CHARGE YES |
| | TO N) But 20072 To 20170 DOES THIS ALTERATION CEREADDRIVEL HEIGHT ON 20180 SUB-SCIENCER (DESIGN pr 20190 SUB-SCIENCER (DESIGN pr 20190 ARCHTEUT ON ELEMENT CONCERCISION pr 201910 ARCHTEUT ON ELEMENT CONCERCISION pr 201910 ARCHTEUT ON ELEMENT CONCERCISION pr 201910 ARCHTEUT ON ELEMENT CONCERCISION PR 201910 | BATTHE OOM : BEL AT RETACT 1 5 1 D'G AT STR. MA JDR MA JDR MA JDR MA JDR MA JDR ADDIT (16) F (17 S YES, STATE NO B CENTER ILLS OF FROM CONSTRUCTION (1) CONSTRUCTION (1) CONSTRUCT | OCA TIDO FRANT Des D.E. (N) FRANT Des IDNAL INFORMATION (19) DOES THIS ALTERATION YES C (19) DOES THIS ALTERATION (20) ANY DTHER EDSTING BLDC YES C VES (21) ANY DTHER EDSTING BLDC YES C C VES (22) ANY DTHER EDSTING BLDC YES C C VES (21) ANY DTHER EDSTING BLDC YES C C VES (22) ANY DTHER EDSTING BLDC YES C C ADDRESS (23) ANY DTHER EDSTING BLDC YES C C ADDRESS (24) ANT ANY DTHER EDSTING BLDC YES C C ADDRESS (25) ANY DTHER EDSTING BLDC YES C C ADDRESS (| Image: State Stat |



DR Requestor Submittals

SAN FRANCISCO PLANNING DEPARTMENT Discretionary Review - Full Analysis **Case Number 2013.0314D** 1110 Ashbury Street



MARY GALLAGHER URBAN PLANNING MG@MGAPLANNING.COM

415-845-3248 Mgaplanning.com

March 14, 2014

San Francisco Planning Commission c/o San Francisco Planning Department 1650 Mission Street, Suite 400 San Francisco, CA 94013

RE: 1110 Ashbury Street, Permit Application 201304053911 for a large front addition 2013.0314D, for hearing on March 27, 2014 Zoning: RH-2 DR Filer: Michelle Meyer

President Wu and Commissioners,

Summary and Requested Action

The existing building is a small legal non-complying cottage near the rear of its lot, with an illegally constructed bathroom near my client's (the DR requestor's) property line. The proposal seeks to take advantage of the footprint of both the legal and illegal rooms and then add to it in 100% of the buildable area. The resulting home is 4 stories and covers 80% of its lot. Because the project sponsor refused requests to consider any changes to the project, we developed an alternative that provides him with a very large home, but pulled back on the side above an existing property line wall, reduced by one floor in the front, providing for horizontal windows above eye level on the north side and removing the hip roof on the cottage. We ask that you take DR and approve the project with the changes shown in the alternative drawings. (See Attachment 1 for existing and proposed site plans and Attachments 2 and 3 for existing, proposed and alternative views.)

How Can a Home Cover 80% of Its Lot in a Residential District Without a Variance?

The quantitative standards in the Code only address what can be developed in the buildable area and make no distinction between lots that are currently *vacant* in the rear yard and lots that are *developed* in the rear yard. So any lot in an RH-2 district can be developed in the front 55% of the lot, whether it is vacant in the rear or has a cottage in the rear. Prior to 1988, residential builders often went out of their way to purchase lots with cottages in the rear so they could exploit this shortcoming in the Code, fully develop the front of the lot, and end up with a structure that covered 100% of its lot. This type of

project was one of the lesser known versions of the so-called "Richmond Specials" that resulted in the development of the Residential Design Guidelines in 1988.

A combination of the Design Guidelines and a Zoning Administrator interpretation originally written at the same time (1988) for this specific instance were together intended to prevent lots with existing noncomplying cottages from being developed with 80%, 90% and 100% lot coverage. Whether through a loss of institutional memory with staff attrition or a shifting focus toward modernism absent a respect for the character-defining nature of the City's varied older building types, we now find ourselves right back in the same pre-1988 situation: developers are actively seeking out properties with small rear cottages so they can develop 80-100% of the lot.

If we don't enforce the policies as they were originally intended, we will be actively promoting the disappearance of the rear cottage from San Francisco. These structures, affordable by size and design, are also often quaint and rich in character, and offer a garden-like setting at street frontage. They are one of many varied building types and lot development types that make San Francisco unique. *Consequently, this is an issue and a case with long-term, citywide ramifications.*

The current Zoning Administrator's interpretation on this topic, available in the published interpretations online, and below, is ironically even more strongly worded than its 1988 version, and yet it is not being applied as it was intended:

Code Section: 134, 135

Subject: Rear Yard Requirement where there is a noncomplying structure in the Rear Yard Effective Date: 3/10

Interpretation:

The existence of a building within the rear yard could allow for expansion within the buildable area that would result in excessive overall lot coverage, up to 100 percent. **This is contrary to the General Plan and the principles of the Planning Code with respect to lot coverage.** In such cases, the Zoning Administrator shall require open space to be provided elsewhere on the site. **The requirement would be based on established patterns of adjacent development** and would be equivalent to the area that would otherwise be provided by a rear yard equal to 25% of lot depth or 15 feet times rear lot width, whichever is greater. In order to count towards the standard, the space would have to meet the minimum dimension requirements for open space of Section 135(f). The Zoning Administrator shall consider lot coverage which does not meet these requirements on a case by case basis and may approve them administratively, or require a variance. (Emphasis added.)

The following provisions in the Residential Design Guidelines are intended to work in tandem with the interpretation:

1)"<u>Ensure that the building's scale is compatible with surrounding buildings</u>," p. 5. This is one of the six guiding design principals of the Residential Design Guidelines. Please look at Attachment 2: the proposed building dwarfs the scale of Michelle's building and is even overwhelming in scale compared to the three unit building on the other side of Michelle's house.

2) "<u>Maintain light to adjacent properties by providing adequate setbacks</u>," p.5. This is also one of the six guiding design principals. The proposed project entirely removes both direct and indirect afternoon light from Michelle's kitchen, dining room and bedroom lightwell windows in fall, winter and spring months. It removes direct afternoon sun from her back wall windows in winter. See Attachments 4 and 5 for shadow impacts. The sponsor's shadow study conveniently shows no shadow impact whatsoever.

3) "When considering the immediate context of a project, the concern is **how the proposed project**

<u>relates to the adjacent buildings</u>," p.6. Again, please look at Attachment 2: the proposed project relates to Michelle's home like a container ship relates to a rowboat. What is the point of having guidelines like these if they are not going to be implemented?

4)"<u>New buildings and additions to existing buildings cannot disregard or significantly alter the existing</u>

topography of a site," p. 11. The lot steps up steeply from the street. The proposed building ignores the topography entirely, creating a 4-floor height carried from front to back. The alternative creates a 3-story profile at front, consistent with both adjacent buildings at streetface, and allows the step-up at the existing cottage. Because the proposal seeks such extensive lot coverage it is reasonable to require the removal of the hip roof on the cottage. This is precisely what was recently approved for a project involving a rear cottage at 553 Elizabeth Street as a trade-off for development in the front part of the lot.

Exceptional and Extraordinary Circumstance

Rear structures in residential districts are unusual, though not rare. However, when combined with the following facts, the circumstances are certainly both exceptional and extraordinary:

1) The DR applicant's home is already nearly boxed in by the non-complying structures on both sides (see Attachment 2);

2) The steeply upsloping topography in the rear effectively creates a rear wall to the DR filer's property (see Attachment 2 and note also that the steep slope continues up throughout the length of the lots adjacent to the rear -- see planner's satellite view);

3) The proposed building footprint allows the project sponsor to make use of the outline of an illegally constructed room on the property line (See Attachment 1);

4) The project proposes to cover 80% of its lot in a residential district.

Requested Actions

We propose the following conditions of approval for this project:

1) The 4th floor of the proposed front addition be removed (note: partial roof deck set back from side property line and with open rail or transparent low parapet permitted);

2) The bathroom constructed without permit (which is in any case proposed for demolition of all but one wall now) be removed and the footprint of this room not be incorporated into the new structure above the height of the existing property line wall;

3) All new north-facing windows and an illegally installed existing north facing window on the existing cottage be horizontal and situated above eye level (note: all proposed bedrooms have east, south or west-facing windows that can be used for egress);

4) The hip roof of the existing cottage be removed in recognition of the extraordinary lot coverage allowed in this project.

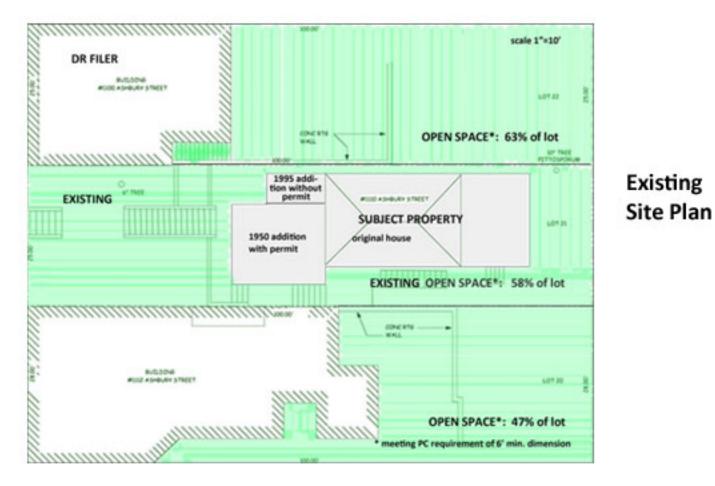
Sincerely,

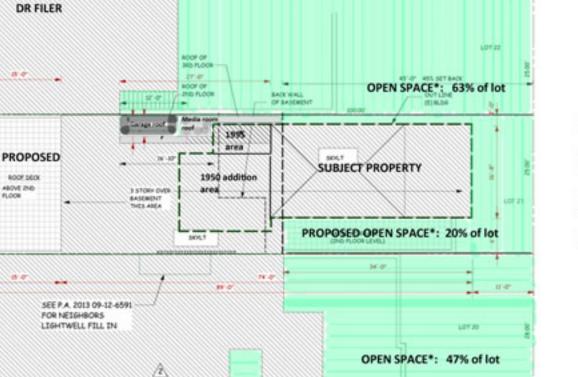
Maggels

Mary Gallagher on behalf of DR Applicant Michelle Meyer

Attachments

cc: Jessica Look Ty Bash Scott Sanchez Delvin Washington



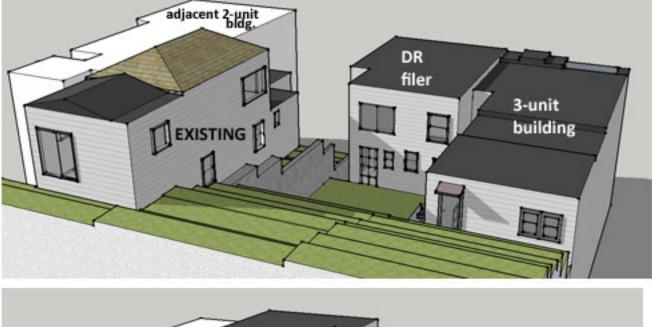


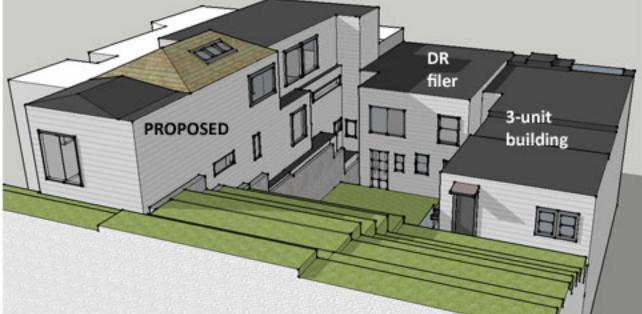
*meeting PC requirement of 6' min. dimension

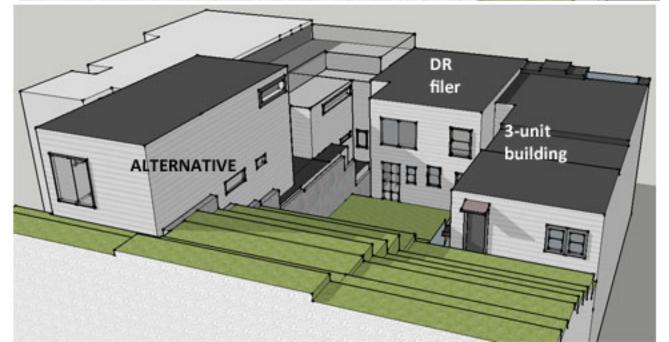
Proposed Site Plan 80% lot coverage

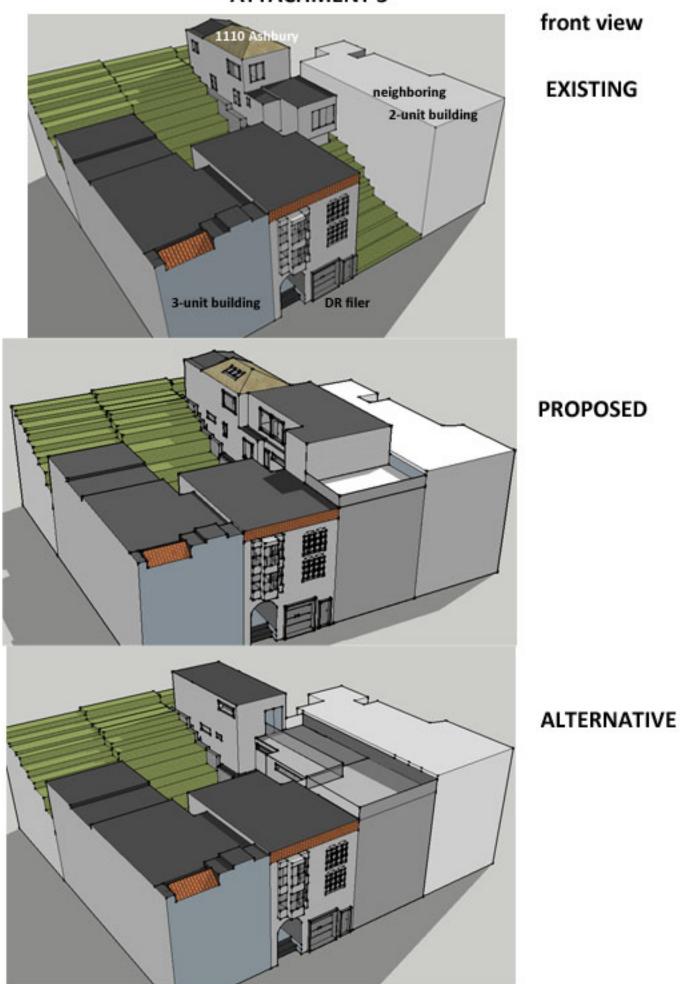
1110 ASHBURY: Rear View

Winter Solstice Noon







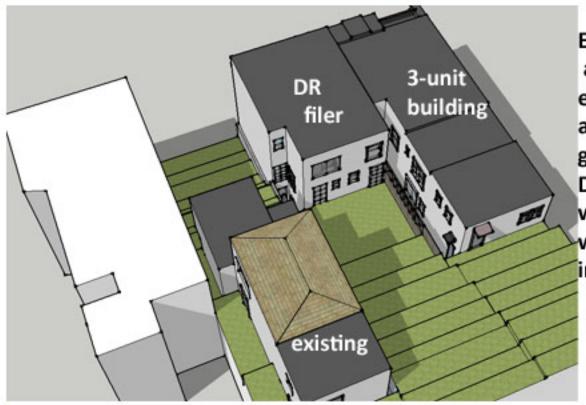




Existing circumstance: winter solstice noon (1 pm with daylight savings) when more than 50% of glazed area on back wall on the DR filer's house is in sun, as is all of the bedroom window in the lightwell.

Same day and time with project. Nearly all direct sun is blocked from DR filer's light well and rear building wall.





Existing condition at autumn equinox at noon. All glazed areas on DR filer's lightwell and back wall are bathed in full sunlight.

Same day and time with project. DR filer's kitchen, dining room and bedroom lightwell windows completely blocked. Rear wall glazed kitchen door and window blocked.

