

SAN FRANCISCO PLANNING DEPARTMENT

Executive Summary Conditional Use

HEARING DATE: SEPTEMBER 26, 2013

Date:	September 19, 2013
Case No.:	2013.0229C
Project Address:	1508 Taraval Street
Zoning:	Taraval Street Neighborhood Commercial District
	65-A Height and Bulk District
Block/Lot:	2354/009
Project Sponsor:	Adolfo Alano
	144 Princeton Street
	San Francisco, CA 94134
Staff Contact:	Casey Noel – (415) 575-9125
	<u>casey.noel@sfgov.org</u>
Recommendation:	Approval with Conditions

1650 Mission St. Suite 400 San Francisco, CA 94103-2479

Reception: 415.558.6378

Fax: 415.558.6409

Planning Information: 415.558.6377

PROJECT DESCRIPTION

The project sponsor proposes to establish a Limited-Restaurant (d.b.a Lou's Café) to replace an existing retail liquor store at 1508 Taraval Street, pursuant to Planning Code Sections 303, 741.43 and 781.2. Lou's Café is a family-owned and run sandwich shop with one existing location at 5017 Geary Boulevard. The cafe's anticipated hours of operation are 8 am to 7 pm Monday through Friday and 8 am to 4 pm Saturday and closed Sunday. The project includes interior tenant improvements and minor alterations to the existing storefront. The existing tenant space measures approximately 1,522 square feet, and the size would not change as part of the project or exceed the use size limitations. The business will be an independent neighborhood-serving use that is locally owned, which is encouraged throughout San Francisco.

SITE DESCRIPTION AND PRESENT USE

The project is located on the northeast side of Taraval Street between 25th and 26th Streets within the Taraval Street NCD (Neighborhood Commercial District) and a 65-A Height and Bulk District. The property is a developed two-story residential over commercial building. The tenant space at 1508 Taraval Street is currently vacant, but was previously occupied by a liquor store known as "Sevan Liquor & Deli."

SURROUNDING PROPERTIES AND NEIGHBORHOOD

The Taraval Street NCD is located in the Outer Sunset neighborhood and includes the commercial and mixed use properties fronting both sides of Taraval Street from 19th through 36th Avenues. The District provides a selection of convenience goods and services for the residents of the Outer Sunset District. There are a high concentration of restaurants, drawing customers from throughout the City and the

region. There are also a significant number of professional, realty, and business offices as well as financial institutions.

The Taraval Street NCD controls are designed to promote development that is consistent with its existing land use patterns and to maintain a harmony of uses that support the District's vitality. The building standards allow small-scale buildings and uses, protecting rear yards above the ground story and at residential levels. In new development, most commercial uses are permitted at the first two stories although certain limitations apply to uses at the second story. Special controls are necessary to preserve the equilibrium of neighborhood-serving convenience and comparison shopping businesses and to protect adjacent residential livability. These controls are designed to encourage the street's active retail frontage and local fabrication and production of goods.

Land uses located within the subject block include residential and mixed use buildings that contain a range of commercial uses on the ground floors including retail stores (E Classic Designs), eating and drinking establishments (King of Thai Noodle Cafe), personal services (123 Wash & Dry, J.L. Salon, Cindy Nail Salon, International Hair & Skin Care, Flora Permanent Beauty Center, Toptek Computer Repair, Pick School of Ballroom Dancing) and professional services (United Associates Real Estate Inv., O'Keeffe Law Offices). Several buildings within the block also contain multi-family dwelling units above the ground floor.

ENVIRONMENTAL REVIEW

The Project is exempt from the California Environmental Quality Act ("CEQA") as a Class 1 categorical exemption.

ТҮРЕ	REQUIRED PERIOD	REQUIRED NOTICE DATE	ACTUAL NOTICE DATE	ACTUAL PERIOD
Classified News Ad	20 days	September 6, 2013	September 4, 2013	22 days
Posted Notice	20 days	September 6, 2013	September 5, 2013	21 days
Mailed Notice	20 days	September 6, 2013	September 5, 2013	21 days

HEARING NOTIFICATION

The proposal requires a Section 312-neighborhood notification, which was conducted in conjunction with the conditional use authorization process.

PUBLIC COMMENT

• To date, the Department has not received communications in opposition to or in support of the project.

ISSUES AND OTHER CONSIDERATIONS

With regard to Conditional Use authorizations for eating and drinking uses [Planning Code Section 303(p)], the Commission is required to also consider the existing concentration of these uses in the area. Such concentration should not exceed 25% of the total commercial frontage as measured in linear feet within the immediate area of the Project, which is defined as all

properties located within 300' of the Subject Property and also located within the Taraval Street NCD. There are currently four eating and drinking uses within 300' of the Project (Immortals Restaurant, Ninki Sushi Bar & Restaurant, Marco Polo Italian Ice Cream and King of Thai Noodle Cafe) that occupy 21% of the total commercial frontage (or 180 linear feet of a total 855 linear feet) within the immediate area.

- There is currently one other vacant commercial properties within the subject block of the Project.
- The project will be subject to the standard Conditions of Approval for eating and drinking establishments including those pertaining to trash removal and general cleanliness.

REQUIRED COMMISSION ACTION

In order for the project to proceed, the Commission must grant conditional use authorization to allow the establishment of a limited-restaurant within the Taraval Street NCD, pursuant to Planning Code Sections 303, 741.43 and 781.2.

BASIS FOR RECOMMENDATION

- The existing concentration of eating and drinking uses in the area is 21%.
- The project is a locally-owned business that will convert the vacant storefront into a limited-restaurant that will contribute to the vitality of the neighborhood.
- The hours of operation, from 8 am to 7 pm Monday through Friday and 8 am to 4 pm Saturday and closed Sunday, are desirable for and compatible with the surrounding mixed use neighborhood.
- Although the Project will be a neighborhood-serving business, it is within close access to public transit including the L-Taraval Muni Metro line and should not adversely impact traffic.
- The business is not a Formula Retail Use and would serve the immediate neighborhood.
- The project meets all applicable requirements of the Planning Code.

RECOMMENDATION: Approval with Conditions

Attachments: Block Book Map Sanborn Map Zoning Map Aerial Photograph Site Photo Project Sponsor Submittal, including: - Reduced Plans Attachment Checklist

Executive Summ	nary	\square	Project sponsor submittal
Draft Motion			Drawings: Existing Conditions
Environmental I	Determination		Check for legibility
Zoning District	Мар		Drawings: Proposed Project
Height & Bulk N	Мар		Check for legibility
Parcel Map			3-D Renderings (new construction or significant addition)
Sanborn Map			Check for legibility
Aerial Photo			Wireless Telecommunications Materials
Context Photos			Health Dept. review of RF levels
Site Photos			RF Report
			Community Meeting Notice
			Housing Documents
			Inclusionary Affordable Housing Program: Affidavit for Compliance
			Residential Pipeline

Exhibits above marked with an "X" are included in this packet

Planner's Initials

CJN

KG: G:\Documents\CUs\1508 Taraval Street_2013.0229C\Reports\ExecutiveSummary_1508 Taraval Street.doc



SAN FRANCISCO PLANNING DEPARTMENT

Subject to: (Select only if applicable)

- $\hfill\square$ Affordable Housing (Sec. 415)
- □ Jobs Housing Linkage Program (Sec. 413)
- □ Downtown Park Fee (Sec. 412)
- □ First Source Hiring (Admin. Code)
- \Box Child Care Requirement (Sec. 414)
- Other

Planning Commission Draft Motion

HEARING DATE: SEPTEMBER 26, 2013

Date:	September 26, 2013
Case No.:	2013.0229C
Project Address:	1508 Taraval Street
Zoning:	Taraval Street Neighborhood Commercial District
	65-A Height and Bulk District
Block/Lot:	2354/009
Project Sponsor:	Adolfo Alano
	144 Princeton Street
	San Francisco, CA 94134
Staff Contact:	Casey Noel – (415) 575-9125
	<u>casey.noel@sfgov.org</u>
Recommendation:	Approval with Conditions

ADOPTING FINDINGS RELATING TO THE APPROVAL OF CONDITIONAL USE AUTHORIZATION PURSUANT TO SECTIONS 303, 741.43 and 781.2 OF THE PLANNING CODE TO ALLOW A LIMITED RESTAURANT (D.B.A. LOU'S CAFE) WITHIN THE TARAVAL STREET NCD (NEIGHBORHOOD COMMERCIAL DISTRICT) AND A 65-A HEIGHT AND BULK DISTRICT.

PREAMBLE

On March 1, 2013 Adolfo Alano (hereinafter "Project Sponsor") filed an application with the Planning Department (hereinafter "Department") for Conditional Use Authorization under Planning Code Section(s) 303, 741.43 and 781.2 to allow a Limited-Restaurant (d.b.a Lou's Café) within the Taraval Street Neighborhood Commercial District (hereinafter "Taraval Street NCD") and a 65-A Height and Bulk District, in general conformity with the plans filed with the Application and labeled Exhibit B (hereinafter "Project").

On September 26, 2013, the San Francisco Planning Commission (hereinafter "Commission") conducted a duly noticed public hearing at a regularly scheduled meeting on Conditional Use Application No. 2013.0229C.

1650 Mission St. Suite 400 San Francisco, CA 94103-2479

Reception: 415.558.6378

Fax: 415.558.6409

Planning Information: 415.558.6377 The Project is exempt from the California Environmental Quality Act ("CEQA") as a Class 1 categorical exemption under CEQA.

The Commission has heard and considered the testimony presented to it at the public hearing and has further considered written materials and oral testimony presented on behalf of the applicant, Department staff, and other interested parties.

MOVED, that the Commission hereby authorizes the Conditional Use requested in Application No. 2013.0229C, subject to the conditions contained in "EXHIBIT A" of this motion, based on the following findings:

FINDINGS

Having reviewed the materials identified in the preamble above, and having heard all testimony and arguments, this Commission finds, concludes, and determines as follows:

- 1. The above recitals are accurate and constitute findings of this Commission.
- 2. Site Description and Present Use. The project is located on the northeast side of Taraval Street between 25th and 26th Streets within the Taraval Street NCD (Neighborhood Commercial District) and a 65-A Height and Bulk District. The property is a developed two-story residential over commercial building. The tenant space at 1508 Taraval Street is currently vacant, but was previously occupied by a liquor store known as "Sevan Liquor & Deli."
- 3. **Surrounding Properties and Neighborhood.** The Taraval Street NCD is located in the Outer Sunset neighborhood and includes the commercial and mixed use properties fronting both sides of Taraval Street from 19th through 36th Avenues. The District provides a selection of convenience goods and services for the residents of the Outer Sunset District. There are a high concentration of restaurants, drawing customers from throughout the City and the region. There are also a significant number of professional, realty, and business offices as well as financial institutions.

The Taraval Street NCD controls are designed to promote development that is consistent with its existing land use patterns and to maintain a harmony of uses that support the District's vitality. The building standards allow small-scale buildings and uses, protecting rear yards above the ground story and at residential levels. In new development, most commercial uses are permitted at the first two stories although certain limitations apply to uses at the second story. Special controls are necessary to preserve the equilibrium of neighborhood-serving convenience and comparison shopping businesses and to protect adjacent residential livability. These controls are designed to encourage the street's active retail frontage and local fabrication and production of goods.

Land uses located within the subject block include residential and mixed use buildings that contain a range of commercial uses on the ground floors including retail stores (E Classic Designs), eating and drinking establishments (King of Thai Noodle Cafe), personal services (123

Wash & Dry, J.L. Salon, Cindy Nail Salon, International Hair & Skin Care, Flora Permanent Beauty Center, Toptek Computer Repair, Pick School of Ballroom Dancing) and professional services (United Associates Real Estate Inv., O'Keeffe Law Offices). Several buildings within the block also contain multi-family dwelling units above the ground floor..

- 4. **Project Description.** The project sponsor proposes to establish a Limited-Restaurant (d.b.a Lou's Café) to replace an existing retail liquor store at 1508 Taraval Street, pursuant to Planning Code Sections 303, 741.43 and 781.2. Lou's Café is a family-owned and run sandwich shop with one existing location at 5017 Geary Boulevard. The cafe's anticipated hours of operation are 8 am to 7 pm Monday through Friday and 8 am to 4 pm Saturday and closed Sunday. The project includes interior tenant improvements and minor alterations to the existing storefront. The existing tenant space measures approximately 1,522 square feet, and the size would not change as part of the project or exceed the use size limitations. The business will be an independent neighborhood-serving use that is locally owned, which is encouraged throughout San Francisco..
- 5. **Public Comment**. The Department has not received communications in opposition to or in support of the project.
- 6. **Planning Code Compliance:** The Commission finds that the Project is consistent with the relevant provisions of the Planning Code in the following manner:
 - A. Limited-Restaurant. Planning Code Section 741.43 specifies that a limited-restaurant as defined in Section 790.90 is a conditionally permitted use in the Taraval Street Neighborhood Commercial District.

The Sponsor seeks Conditional Use Authorization to establish a new limited-restaurant (d.b.a. Lou's Cafe) at the ground floor of the Subject Property, which is located within the Taraval Street NCD.

B. **Hours of Operation.** Planning Code Section 741.27 states that in the Taraval Street NCD, maintaining hours of operation from 6:00 a.m. to 2:00 a.m. is permitted by right, and hours of operation from 2:00 a.m. to 6:00 a.m. is conditionally permitted.

The hours of operation for the proposed limited-restaurant are from 8 am to 7 pm Monday through Friday and 8 am to 4 pm Saturday and closed Sunday, which is permitted by right.

C. Use Size. Planning Section 741.21 states that uses up to 3,999 sq. ft. are permitted by right and uses 4,000 sq. ft. and over require conditional use authorization in the Taraval Street NCD.

The Subject Property contains approximately 1,522 *square-feet of occupied floor area and is permitted by right.*

D. **Parking**. Planning Section 151 of the Planning Code requires off-street parking for every 200 square-feet of occupied floor area, where the occupied floor area exceeds 5,000 square-feet.

The Subject Property contains approximately 1,522 *square-feet of occupied floor area and thus does not require any off-street parking.*

E. Street Frontage in Neighborhood Commercial Districts. Section 145.1 of the Planning Code requires that within NC Districts space for active uses shall be provided within the first 25 feet of building depth on the ground floor and 15 feet on floors above from any facade facing a street at least 30 feet in width. In addition, the floors of street-fronting interior spaces housing non-residential active uses and lobbies shall be as close as possible to the level of the adjacent sidewalk at the principal entrance to these spaces. Frontages with active uses that must be fenestrated with transparent windows and doorways for no less than 60 percent of the street frontage at the ground level and allow visibility to the inside of the building. The use of dark or mirrored glass shall not count towards the required transparent area. Any decorative railings or grillwork, other than wire mesh, which is placed in front of or behind ground floor windows, shall be at least 75 percent open to perpendicular view. Rolling or sliding security gates shall consist of open grillwork rather than solid material, so as to provide visual interest to pedestrians when the gates are closed, and to permit light to pass through mostly unobstructed. Gates, when both open and folded or rolled as well as the gate mechanism, shall be recessed within, or laid flush with, the building facade.

The subject commercial space has approximately 25 feet of lineal frontage along Taraval Street with more than two-thirds of the total width of the street frontage devoted to the entrance of the commercial space and windows at eye level that are clear and un-tinted.

F. **Signage**. Any proposed signage will be subject to the review and approval of the Planning Department

Any proposed signage shall be subject to the review of the Planning Department and required to meet all provisions set forth in Article 6 of the Planning Code pending the approval of this application.

- 7. **Planning Code Section 303** establishes criteria for the Planning Commission to consider when reviewing applications for Conditional Use approval. On balance, the project does comply with said criteria in that:
 - A. The proposed new uses and building, at the size and intensity contemplated and at the proposed location, will provide a development that is necessary or desirable, and compatible with, the neighborhood or the community.

The size of the proposed use is in keeping with other storefronts on the block face. The Project will provide a use that is necessary and desirable for the neighborhood in that it will provide a neighborhood serving use that will activate an inactive portion of the street frontage and occupy a vacant storefront.

B. The proposed project will not be detrimental to the health, safety, convenience or general welfare of persons residing or working in the vicinity. There are no features of the project

that could be detrimental to the health, safety or convenience of those residing or working the area, in that:

i. Nature of proposed site, including its size and shape, and the proposed size, shape and arrangement of structures;

The height and bulk of the existing building will remain the same and will not alter the existing appearance or character of the project vicinity. The proposed work will not affect the building envelope. The project will be compatible with the nearby commercial, residential, and retail uses, and will not significantly alter the neighborhood character or context.

ii. The accessibility and traffic patterns for persons and vehicles, the type and volume of such traffic, and the adequacy of proposed off-street parking and loading;

Traffic conditions will remain substantially unaltered by this Project because the proposed use is a neighborhood-serving business that will be frequented by foot, bicycle or public transportation by residents of the surrounding neighborhoods. The Property is served by the L-Taraval streetcar line, and the Planning Code does not require off-street parking for the proposed Project.

iii. The safeguards afforded to prevent noxious or offensive emissions such as noise, glare, dust and odor;

The Project will be subject to the standard conditions of approval for an eating and drinking establishment as outlined in Exhibit A to ensure that noise and odors are contained within the premises so as not to be a nuisance to nearby residents or businesses. Conditions of Approval 8 and 9 specifically obligate the Project Sponsor to mitigate odor and noise generated by the limited-restaurant.

iv. Treatment given, as appropriate, to such aspects as landscaping, screening, open spaces, parking and loading areas, service areas, lighting and signs;

There are no proposed changes to the existing conditions as they relate to landscaping, screening, open spaces, service areas and lighting. Any proposed signage shall be subject to review by the Planning Department and required to comply with all the provisions set forth in Article 6 of the Planning Code upon approval of this application.

C. That the use as proposed will comply with the applicable provisions of the Planning Code and will not adversely affect the General Plan.

The Project complies with all relevant requirements and standards of the Planning Code and is consistent with objectives and policies of the General Plan as detailed below.

D. That the use as proposed would provide development that is in conformity with the purpose of the applicable Neighborhood Commercial District.

The proposed project is consistent with the stated purposed of NC Districts in that the intended use is located at the ground floor, will provide a compatible convenience service for the immediately surrounding neighborhoods during daytime hours.

E. That the existing concentration of eating and drinking uses in the area should not exceed 25% of the total commercial frontage as measured in linear feet within the immediate area of the subject site. For the purposes of Section 303(p) of the Code, the immediate area shall be defined as all properties located within 300' of the subject property and also located within the same zoning district.

The existing total commercial frontage within 300 feet of the Subject Property is 855 linear feet, and the existing concentration of eating and drinking uses within 300 feet is 180 linear feet, or 21%. The Project would increase the concentration of eating and drinking uses in the area to 205 linear feet which equals 23.9% and does not exceed the 25% threshold.

8. **General Plan Compliance.** The Project is, on balance, consistent with the following Objectives and Policies of the General Plan:

NEIGHBORHOOD COMMERCE

Objectives and Policies

OBJECTIVE 1:

MANAGE ECONOMIC GROWTH AND CHANGE TO ENSURE ENHANCEMENT OF THE TOTAL CITY LIVING AND WORKINIG ENVIRONMENT.

Policy 1.1:

Encourage development which provides substantial net benefits and minimizes undesirable consequences. Discourage development that has substantial undesirable consequences that cannot be mitigated.

Policy 1.2:

Assure that all commercial and industrial uses meet minimum, reasonable performance standards.

Policy 1.3:

Locate commercial and industrial activities according to a generalized commercial and industrial land use plan.

The proposed development will provide a desirable use to the neighborhood that is independent and locallyowned, and the Project is consistent with the uses in this neighborhood and with the commercial land use plan for the Taraval Street NCD. The addition of a limited-restaurant into a vacant commercial space at the ground story of the building will provide pedestrian traffic at an intensity that is suitable for the transition between the commercial activity of the Taraval Street NCD and the residential districts surrounding the site.

OBJECTIVE 2:

MAINTAIN AND ENHANCE A SOUND AND DIVERSE ECONOMIC BASE AND FISCAL STRUCTURE FOR THE CITY.

Policy 2.1:

Seek to retain existing commercial and industrial activity and to attract new such activity to the City.

The Project will retain an existing commercial activity and will enhance the diverse economic base of the City.

OBJECTIVE 3:

PROVIDE EXPANDED EMPLOYMENT OPPORTUNITIES FOR CITY RESIDENTS, PARTICULARLY THE UNEMPLOYED AND ECONOMICALLY DISADVANTAGED.

Policy 3.1:

Promote the attraction, retention and expansion of commercial and industrial firms which provide employment improvement opportunities for unskilled and semi-skilled workers.

Approving the Project will potentially create entry-level employment opportunities for local unskilled and semi-skilled workers.

OBJECTIVE 6:

MAINTAIN AND STRENGTHEN VIABLE NEIGHBORHOOD COMMERCIAL AREAS EASILY ACCESSIBLE TO CITY RESIDENTS.

Policy 6.1:

Ensure and encourage the retention and provision of neighborhood-serving goods and services in the city's neighborhood commercial districts, while recognizing and encouraging diversity among the districts.

No existing commercial tenant will be displaced by this Conditional Use Authorization, and the Project will not prevent the Taraval Street NCD from achieving optimal diversity in the types of goods and services available in the neighborhood because the resulting concentration of eating and drinking uses in the immediate area will only be 23.9% and is less than the 25% threshold.

Policy 6.2:

Promote economically vital neighborhood commercial districts which foster small business enterprises and entrepreneurship and which are responsive to the economic and technological innovation in the marketplace and society. The Applicant is an independent San Francisco entrepreneur that has recognized the desire for a neighborhood serving limited-restaurant that will activate a block that currently has vacant or underused properties.

- 9. **Planning Code Section 101.1(b)** establishes eight priority-planning policies and requires review of permits for consistency with said policies. On balance, the project does comply with said policies in that:
 - A. That existing neighborhood-serving retail uses be preserved and enhanced and future opportunities for resident employment in and ownership of such businesses be enhanced.

The granting of this Conditional Use Authorization will not adversely affect the existing neighborhood serving retail uses because the existing commercial space is vacant and the proposed limited-restaurant will increase foot traffic along the 1500 block of Taraval Street. Future opportunities for resident employment will potentially be increased by establishing a limited-restaurant where no business currently exists, and the proposed business is an independently owned and operated local business.

B. That existing housing and neighborhood character be conserved and protected in order to preserve the cultural and economic diversity of our neighborhoods.

The Project will preserve neighborhood character because no changes are proposed to the existing building envelope and no housing will be removed.

C. That the City's supply of affordable housing be preserved and enhanced,

No housing is removed for this Project. The proposed project will not impact existing or future affordable housing projects.

D. That commuter traffic not impede MUNI transit service or overburden our streets or neighborhood parking.

Traffic conditions will remain substantially unaltered by the Project because the use is a neighborhoodserving business that can easily be frequented by foot, bicycle or public transportation. The Project is served by public transit with the Muni L-Taraval streetcar line, will not impede Muni transit and will not overburden the City's streets or neighborhood parking.

E. That a diverse economic base be maintained by protecting our industrial and service sectors from displacement due to commercial office development, and that future opportunities for resident employment and ownership in these sectors be enhanced.

The Project will not displace any service or industry establishment. The project will not affect industrial or service sector uses or related employment opportunities. Ownership of industrial or service sector businesses will not be affected by this project.

F. That the City achieve the greatest possible preparedness to protect against injury and loss of life in an earthquake.

The Project is designed and will be constructed to conform to the structural and seismic safety requirements of the City Building Code. This proposal will not impact the property's ability to withstand an earthquake.

G. That landmarks and historic buildings be preserved.

A landmark or historic building does not occupy the Project site.

H. That our parks and open space and their access to sunlight and vistas be protected from development.

The project will have no negative impact on existing parks and open spaces. The Project does not have an impact on open spaces.

- 10. The Project is consistent with and would promote the general and specific purposes of the Code provided under Section 101.1(b) in that, as designed, the Project would contribute to the character and stability of the neighborhood and would constitute a beneficial development.
- 11. The Commission hereby finds that approval of the Conditional Use authorization would promote the health, safety and welfare of the City.

DECISION

That based upon the Record, the submissions by the Applicant, the staff of the Department and other interested parties, the oral testimony presented to this Commission at the public hearings, and all other written materials submitted by all parties, the Commission hereby **APPROVES Conditional Use Application No. 2013.0229C** subject to the following conditions attached hereto as "EXHIBIT A" in general conformance with plans on file, dated December 16, 2012, and stamped "EXHIBIT B", which is incorporated herein by reference as though fully set forth.

APPEAL AND EFFECTIVE DATE OF MOTION: Any aggrieved person may appeal this Conditional Use Authorization to the Board of Supervisors within thirty (30) days after the date of this Motion No. XXXXX. The effective date of this Motion shall be the date of this Motion if not appealed (After the 30-day period has expired) OR the date of the decision of the Board of Supervisors if appealed to the Board of Supervisors. For further information, please contact the Board of Supervisors at (415) 554-5184, City Hall, Room 244, 1 Dr. Carlton B. Goodlett Place, San Francisco, CA 94102.

I hereby certify that the Planning Commission ADOPTED the foregoing Motion on September 26, 2013.

Jonas P. Ionin Acting Commission Secretary

AYES:

NAYS:

ABSENT:

ADOPTED: September 26, 2013

EXHIBIT A

AUTHORIZATION

This authorization is for a conditional use to allow a Limited-Restaurant (d.b.a Lou's Café) located at 1508 Taraval Street, Block 2354 and Lot 009 pursuant to Planning Code Section(s) **303**, **741.43 and 781.2** within the **Taraval Street Neighborhood Commercial** District and a **65-A** Height and Bulk District; in general conformance with plans, dated **December 16**, **2012**, and stamped "EXHIBIT B" included in the docket for Case No. **2013.0229C** and subject to conditions of approval reviewed and approved by the Commission on **September 26**, **2013** under Motion No **XXXXXX**. This authorization and the conditions contained herein run with the property and not with a particular Project Sponsor, business, or operator.

RECORDATION OF CONDITIONS OF APPROVAL

Prior to the issuance of the building permit or commencement of use for the Project the Zoning Administrator shall approve and order the recordation of a Notice in the Official Records of the Recorder of the City and County of San Francisco for the subject property. This Notice shall state that the project is subject to the conditions of approval contained herein and reviewed and approved by the Planning Commission on **September 26, 2013** under Motion No **XXXXXX**.

PRINTING OF CONDITIONS OF APPROVAL ON PLANS

The conditions of approval under the 'Exhibit A' of this Planning Commission Motion No. **XXXXXX** shall be reproduced on the Index Sheet of construction plans submitted with the Site or Building permit application for the Project. The Index Sheet of the construction plans shall reference to the Conditional Use authorization and any subsequent amendments or modifications.

SEVERABILITY

The Project shall comply with all applicable City codes and requirements. If any clause, sentence, section or any part of these conditions of approval is for any reason held to be invalid, such invalidity shall not affect or impair other remaining clauses, sentences, or sections of these conditions. This decision conveys no right to construct, or to receive a building permit. "Project Sponsor" shall include any subsequent responsible party.

CHANGES AND MODIFICATIONS

Changes to the approved plans may be approved administratively by the Zoning Administrator. Significant changes and modifications of conditions shall require Planning Commission approval of a new Conditional Use authorization.

Conditions of Approval, Compliance, Monitoring, and Reporting

PERFORMANCE

1. Validity and Expiration. The authorization and right vested by virtue of this action is valid for three years from the effective date of the Motion. A building permit from the Department of Building Inspection to construct the project and/or commence the approved use must be issued as this Conditional Use authorization is only an approval of the proposed project and conveys no independent right to construct the project or to commence the approved use. The Planning Commission may, in a public hearing, consider the revocation of the approvals granted if a site or building permit has not been obtained within three (3) years of the date of the Motion approving the Project. Once a site or building permit has been issued, construction must commence within the timeframe required by the Department of Building Inspection and be continued diligently to completion. The Commission may also consider revoking the approvals if a permit for the Project has been issued but is allowed to expire and more than three (3) years have passed since the Motion was approved.

For information about compliance, contact Code Enforcement, Planning Department at 415-575-6863, <u>www.sf-planning.org</u>.

2. Extension. This authorization may be extended at the discretion of the Zoning Administrator only where failure to issue a permit by the Department of Building Inspection to perform said tenant improvements is caused by a delay by a local, State or Federal agency or by any appeal of the issuance of such permit(s).

For information about compliance, contact Code Enforcement, Planning Department at 415-575-6863, <u>www.sf-planning.org</u>.

DESIGN

3. **Signage.** Any signs on the property shall be made to comply with the requirements of Article 6 of the Planning Code.

MONITORING

- 4. Enforcement. Violation of any of the Planning Department conditions of approval contained in this Motion or of any other provisions of Planning Code applicable to this Project shall be subject to the enforcement procedures and administrative penalties set forth under Planning Code Section 176 or Section 176.1. The Planning Department may also refer the violation complaints to other city departments and agencies for appropriate enforcement action under their jurisdiction. *For information about compliance, contact Code Enforcement, Planning Department at 415-575-6863, www.sf-planning.org.*
- 5. **Revocation due to Violation of Conditions.** Should implementation of this Project result in complaints from interested property owners, residents, or commercial lessees which are not resolved by the Project Sponsor and found to be in violation of the Planning Code and/or the specific conditions of approval for the Project as set forth in Exhibit A of this Motion, the Zoning

Administrator shall refer such complaints to the Commission, after which it may hold a public hearing on the matter to consider revocation of this authorization.

For information about compliance, contact Code Enforcement, Planning Department at 415-575-6863, <u>www.sf-planning.org</u>

OPERATION

6. **Garbage, composting and recycling storage.** Space for the collection and storage of garbage, composting, and recycling shall be provided within enclosed areas on the property and clearly labeled and illustrated on the architectural addenda. Space for the collection and storage of recyclable and compostable materials that meets the size, location, accessibility and other standards specified by the San Francisco Recycling Program shall be provided at the ground level of the buildings.

For information about compliance, contact the Case Planner, Planning Department at 415-558-6378, <u>www.sf-planning.org</u>.

- 7. Sidewalk Maintenance. The Project Sponsor shall maintain the main entrance to the building and all sidewalks abutting the subject property in a clean and sanitary condition in compliance with the Department of Public Works Streets and Sidewalk Maintenance Standards. *For information about compliance, contact Bureau of Street Use and Mapping, Department of Public Works,* 415-695-2017,.<u>http://sfdpw.org/</u>
- 8. **Noise Control.** The premises shall be adequately soundproofed or insulated for noise and operated so that incidental noise shall not be audible beyond the premises or in other sections of the building and fixed-source equipment noise shall not exceed the decibel levels specified in the San Francisco Noise Control Ordinance.

For information about compliance with the fixed mechanical objects such as rooftop air conditioning, restaurant ventilation systems, and motors and compressors with acceptable noise levels, contact the Environmental Health Section, Department of Public Health at (415) 252-3800, www.sfdph.org

For information about compliance with the construction noise, contact the Department of Building Inspection, 415-558-6570, <u>www.sfdbi.org</u>

For information about compliance with the amplified sound including music and television contact the Police Department at 415-553-0123, *<u>www.sf-police.org</u>*

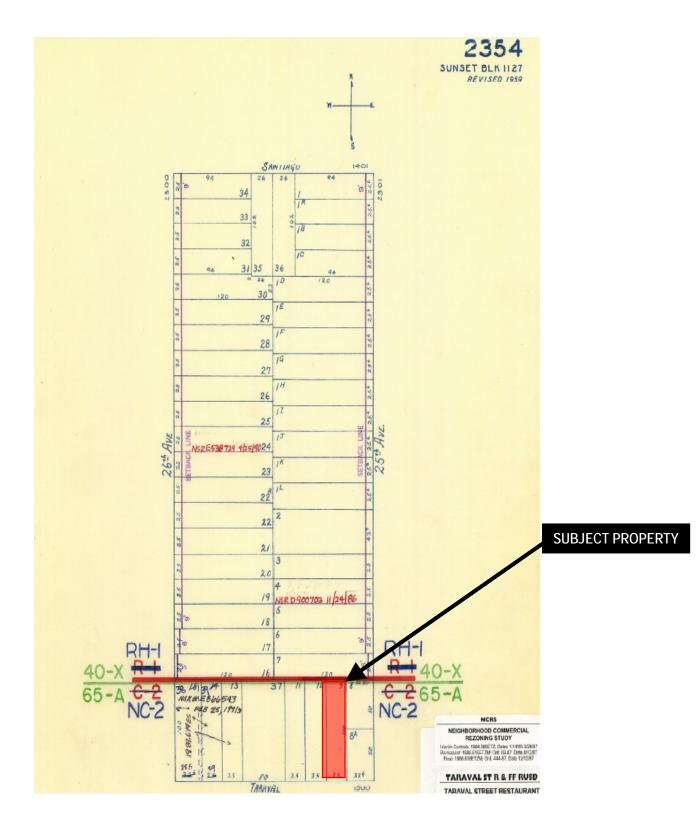
9. **Odor Control.** While it is inevitable that some low level of odor may be detectable to nearby residents and passersby, appropriate odor control equipment shall be installed to prevent any significant noxious or offensive odors from escaping the premises.

For information about compliance with odor or other chemical air pollutants standards, contact the Bay Area Air Quality Management District, (BAAQMD), 1-800-334-ODOR (6367), <u>www.baaqmd.gov</u> and Code Enforcement, Planning Department at 415-575-6863, <u>www.sf-planning.org</u>

 Hours of Operation. The subject establishment is limited to the following hours of operation: 6:00 a.m. to 2:00 a.m. daily. For information about compliance, contact Code Enforcement, Planning Department at 415-575-6863,

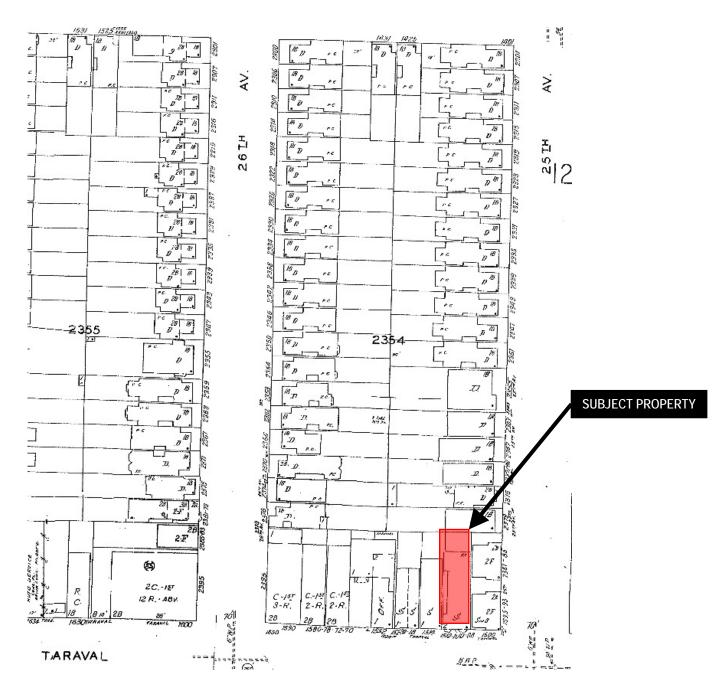
For information about compliance, contact Code Enforcement, Planning Department at 415-575-6863, <u>www.sf-planning.org</u>

Parcel Map





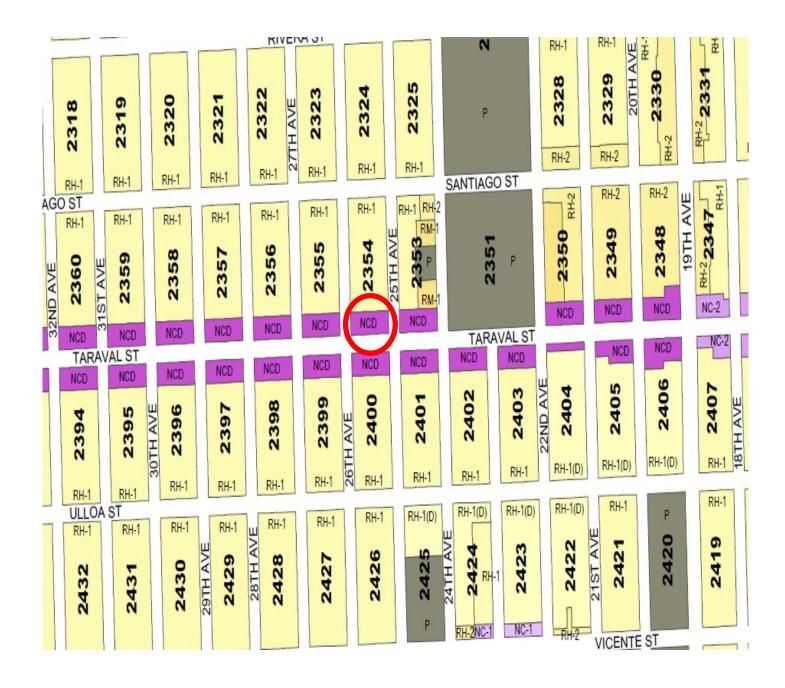
Sanborn Map*



*The Sanborn Maps in San Francisco have not been updated since 1998, and this map may not accurately reflect existing conditions.



Zoning Map






Aerial Photo

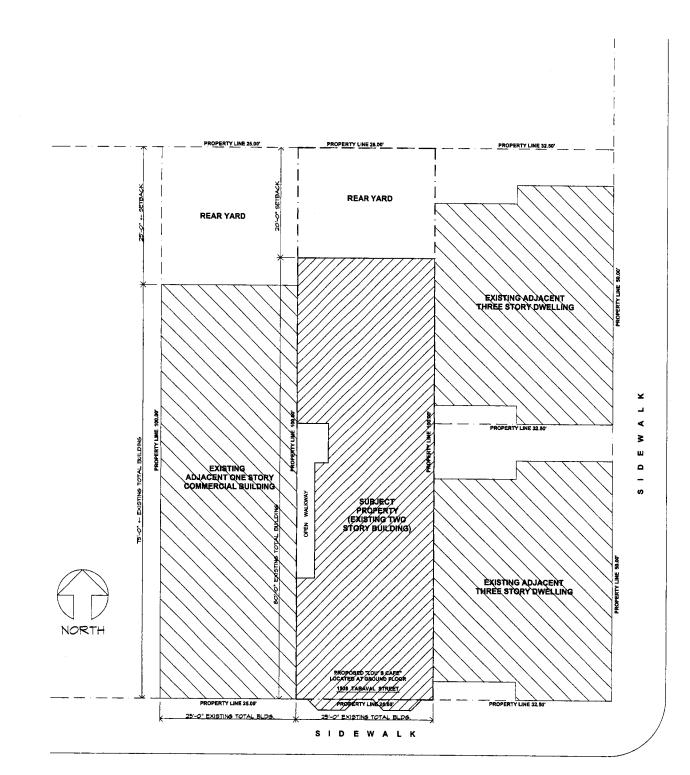


SUBJECT PROPERTY



Site Photo







PLOT PLAN

SCALE: 1/8" = 1'-0"

LOT AREA: 25' X 100' = 2,500 SQ. FT. (0.06 ACRES) ZONING: NCD - NEIGHBORHOOD COMMERCIAL DISTRICT SPECIAL USE DISTRICT: TARAVAL STREET RESTAURANT & FAST FOOD R APPLICABLE CODES:

LEGAL DESCRIPTION: LOT 009, BLOCK 2354

PROJECT DATA:

2010 CALIFORNIA BUILDING CODE 2010 CALIFORNIA ELECTRICAL CODE 2010 CALIFORNIA ENERGY CODE 2010 CALIFORNIA PLUMBING CODE 2010 CALIFORNIA MECHANICAL CODE

SCOPE OF WORK TO BE DONE:

ш

D

Z

ш

>

<

H

25

PROPOSED "LOU'S CAFE" TO BE LOCATED AT GROUND FLOOR AREA OF EXISTING TWO STORY BUILDING.

ADDRESS: 1508 TARAVAL STREET SA FRANCISCO, CA 94116

TOTAL FLOOR AREA OF IMPROVEMENT: 1,522 SQ. FT.

- * CONSTRUCT NEW 2 X 4 STUDS PARTITIONS WITH GYPSUM BOARD SIDING AS PER PLAN.
- * INSTALL NEW SUSPENDED CEILING WITH METAL FRAMES AND 24" X 24" CEILING BOARDS.
- * CONSTRUCT NEW UNISEX ACCESSIBLE TOILET INSTALL NEW PLUMBING TO CONNECT TO EXISTING PLUMBING AND SEWER LINES.
- * INSTALL NEW ELECTRICAL WALL OUTLETS AND LIGHTING, UPGRADE ELECTRICAL CIRCUITS AS REQUIRED.
- * INSTALL NEW HEATING/VENTILATING SYSTEM FOR "CAFE" AREA AND UNISEX TOILET.

		NO.	DATE	REVISIONS	
					B1
	SHEET INDEX				
C-1	PLOT PLAN, PROJECT I APPLICABLE CODES SCOPE OF WORK SHEET INDEX	DAT	A	ADOLFO O. ALANO ARCHITECT 144 PRINCETON STREET 54115 ACIEN 324 44134	FAX (415) 334 - 3445
A-1	EXISTING & PROPOSED GROUND FLOOR PLAN	•			
A-2	DETAILED PLAN OF "C	٩FE	-		16
A-3	LONGITUDINAL & CROS SECTIONS & DETAIL OF PARTITIONS			H L STREET	SCO, CA 94
A-4	ELECTRICAL POWER & LIGHTING PLAN PLUMBING, HEATING/ VENTILATING PLAN	i i		OWNER: MARK BRODETH PROJECT ADDRESS: 1508 TARAVAL STREET	SAN FRANCIS
A-5	TITLE 24 LIGHTING COMPLIANC REPORT	E		OWNER: M/ PROJECT ADDRESS:	
A-6	TITLE 24 MECHANICAL COMPLI, REPORT (HEATING & VENTILATING)	ANC	E		
A-7	TITLE 24 MECHANICAL COMPLIA REPORT (HEATING & VENTILATING)	NC	E	"LOU'S CAFE"	
	0229 C			Project: PROPOSED "LO	
	20. 27			PLOT PLAN, PROJECT DATA APPLICABLE CODES AND SCOPE OF WORK	
4	States of the second se	7	*	Date: 12-16-12 Scale: 1/8"=1"- Drawn: A0A File: BRO-PLC SHEET NO C-1	-0'

; •

