Executive Summary Conditional Use

HEARING DATE: MARCH 21, 2013

1650 Mission St. Suite 400 San Francisco, CA 94103-2479

Reception:

415.558.6378

Fax: 415.558.6409

Planning Information: 415.558.6377

Date: March 14, 2013 2012.1434 C Case No.:

Project Address: Zoning: RH-3 (Residential House, Three Family)

4416 18th Street

40-X Height and Bulk District

Block/Lot: 2650/017

Project Sponsor: Chris Williams

101 Montgomery Street #605

San Francisco, CA 94104

Staff Contact: Jessica Look – (415) 575-6812

jessica.look@sfgov.org

Recommendation: **Approval with Conditions**

PROJECT DESCRIPTION

The Project Sponsor proposes to convert his existing Limited-Restaurant (d.b.a Mama Ji's) into a Restaurant (also d.b.a Mama Ji's), which will allow on-site beer, wine, and/or liquor sales for drinking on the premises (with ABC license types 41, 47, 49, 59, or 75) provided that the business operates as a Bona Fide Eating Establishment as defined in Section 790.142. The project sponsor intends to serve on-site beer and wine only. The Project does not include any interior or exterior alterations. The business is independently-owned and not considered a Formula Retail Restaurant.

The project sponsor plans to employ 8-10 full-time employees to operate the proposed restaurant, an increase from the 4 employees that are currently there. The project sponsor has indicated that the proposed hours of operation would be from 8:00 AM to 10:00 PM, daily, which are permitted as of right for the subject property. Pursuant to Planning Code Section 186, the proposed limited commercial nonconforming use can be established through conditional use authorization because it is located within 1/4 mile of both the Castro Street Neighborhood Commercial District and the Upper Market Street Neighborhood Commercial District.

SITE DESCRIPTION AND PRESENT USE

The project site located at the ground floor and contains approximately 1,232 square-feet of floor area and is located on the north side of 18th Street between Douglass Street and Eureka Street in Block 2650, Lot 017. The property is within a ¼ mile of both the Castro Street and Upper Market Street Neighborhood Commercial District and is in RH-3 (Residential House – Three Family) Zoning District. The property is located within a lot that is approximately 75-feet deep and 25-feet wide and contains one commercial storefront on the first floor with two residential units on the second floor. The project site has a street frontage of 17 1/2 -feet.

SURROUNDING PROPERTIES AND NEIGHBORHOOD

The RH-3 District is characterized by a mixture of dwelling types including multi-unit dwelling structures that have separate entrances and nonresidential uses to provide for the needs of residents. Shopping facilities and transit lines are also often found within a short distance of these districts, including the Castro Street Neighborhood Commercial District, which is located three blocks east of the project site. The project site is also adjacent to two neighborhood serving commercial uses including Now Voyager, a travel agency and Adorabella's, a convenience store.

ENVIRONMENTAL REVIEW

The Project is exempt from the California Environmental Quality Act ("CEQA") as a Class 1 categorical exemption.

HEARING NOTIFICATION

| TYPE | REQUIRED PERIOD | REQUIRED NOTICE DATE | ACTUAL NOTICE DATE | ACTUAL PERIOD |
|--------------------|--------------------|-------------------------|-----------------------|------------------|
| Classified News Ad | 20 days | March 1, 2013 | February 27, 2013 | 22 days |
| Posted Notice | 20 days | March 1, 2013 | March 1, 2013 | 20 days |
| Mailed Notice | 10 days | March 11, 2013 | February 27, 2013 | 22 days |

The proposal requires a Section 312-neighborhood notification, which was conducted in conjunction with the conditional use authorization process.

PUBLIC COMMENT

To date, the Department is not aware of any public opposition regarding the Project.

ISSUES AND OTHER CONSIDERATION

- Pursuant to Planning Code Section 186, the proposed restaurant, which is a limited commercial nonconforming use can be established through conditional use authorization because it is located within ¼ mile of both the Castro Street and Upper Market Street Neighborhood Commercial Districts. Section 186 provides for the further continuance of nonconforming uses of a limited commercial character that are beneficial to residential areas in which they are located. These uses tend to be small in scale and cause a minimum of interference with nearby streets and properties. Limited commercial nonconforming uses are also only allowed to operate between 6:00 a.m. and 10:00 p.m.
- The proposed restaurant will seek Type 41 licenses from the Department of Alcoholic Beverage Control to allow the sale of only beer and wine.

SAN FRANCISCO
PLANNING DEPARTMENT

CASE NO. 2012.1434C 4416 18th Street

Executive Summary Hearing Date: March 21, 2013

- The existing cafe currently has the installed equipment needed to function as a restaurant including refrigerators, prep tables, sinks and display cases. Therefore, no additional tenant improvements will be required.
- The project will be subject to the standard Conditions of Approval for eating and drinking establishments including those pertaining to trash removal and general cleanliness. In addition, the project will also be required to comply with the conditions of operation for limited commercial nonconforming uses in RH Districts that address building maintenance, signage, hours of operation, truck loading and noise and odor control.

REQUIRED COMMISSION ACTION

In order for the project to proceed, the Commission must grant conditional use authorization to allow the establishment of a Restaurant to Planning Code Sections 186, 303, and 715.43, 721.4.

BASIS FOR RECOMMENDATION

- The project meets all applicable requirements of the Planning Code.
- The Project is necessary and desirable because it contributes to the economic vitality of the neighborhood.
- The Project will establish an independently owned and operated business that will create new job opportunities in the neighborhood.
- The Project will not displace an existing neighborhood-serving business.
- The project is a small, locally owned business that will occupy a currently vacant commercial storefront, which will contribute to the vitality of the neighborhood.
- The project will not displace an existing retail tenant providing convenience goods and services to the neighborhood.
- The hours of operation, from 8:00 a.m. to 10:00 p.m. daily, which comply with the LCU operating hour limitations and is compatible with the surrounding neighborhood.
- The project is within close access to public transit, specifically, the Muni metro line and several bus lines. Therefore, customers should not adversely affect traffic.
- The project will create up to 8-10 jobs for neighborhood residents.
- The project meets all applicable requirements of the Planning Code.
- The business is not a Formula Retail use and would serve the immediate neighborhood.

RECOMMENDATION: Approval with Conditions

Executive Summary CASE NO. 2012.1434C Hearing Date: March 21, 2013 4416 18th Street

Attachments:

Exhibit A

Parcel Map

Sanborn Map

Zoning Map

Aerial Map

Site Photos


Exhibit B

Reduced Floor Plans

Attachment Checklist

| | Executive Summary | | Project sponsor submittal |
|---|---|-------|---|
| | Draft Motion | | Drawings: Existing Conditions |
| | Environmental Determination | | Check for legibility |
| | Zoning District Map | | Drawings: <u>Proposed Project</u> |
| | Height & Bulk Map | | Check for legibility |
| | Parcel Map | | Health Dept. review of RF levels |
| | Sanborn Map | | RF Report |
| | Aerial Photo | | Community Meeting Notice |
| | Context Photos | | Inclusionary Affordable Housing Program: Affidavit for Compliance |
| | Site Photos | | • |
| | | | |
| | | | |
|] | Exhibits above marked with an "X" are inc | clude | d in this packetIL |
| | | | Planner's Initials |

G:\DOCUMENTS\CUS\4416 18TH STREET_2012.1434C\REPORTS\2012.1434C_EXEC SUM.DOC





SAN FRANCISCO PLANNING DEPARTMENT

| Subject to: (Select only if applicable) | |
|---|--|
| ☐ Affordable Housing (Sec. 415) | $\hfill\Box$ First Source Hiring (Admin. Code) |
| ☐ Jobs Housing Linkage Program (Sec. 413) | ☐ Child Care Requirement (Sec. 414) |
| □ Downtown Park Fee (Sec. 412) | ☐ Other |

1650 Mission St. Suite 400 San Francisco, CA 94103-2479

Reception: 415.558.6378

410.000.0070

Fax: 415.558.6409

Planning Information: 415.558.6377

Planning Commission Motion No. XXXX

HEARING DATE: MARCH 21, 2013

 Date:
 March 13, 2013

 Case No.:
 2012.1434 C

 Project Address:
 4416 18th Street

Zoning: RH-3 (Residential House, Three Family)

40-X Height and Bulk District

Block/Lot: 2650/017

Project Sponsor: Chris Williams

101 Montgomery Street #605 San Francisco, CA 94104

Staff Contact: Jessica Look – (415) 575-6812

jessica.look@sfgov.org

ADOPTING FINDINGS RELATING TO THE APPROVAL OF CONDITIONAL USE AUTHORIZATION PURSUANT TO SECTIONS 186, 303, 790.01 AND 721.44 OF THE PLANNING CODE FOR A CHANGE OF USE TO ESTABLISH A RESTAURANT (D.B.A. MAMA JI'S) WITHIN AN RH-3 (RESIDENTIAL HOUSE, THREE FAMILY) DISTRICT AND A 40-X HEIGHT AND BULK DISTRICT.

PREAMBLE

On November 11, 2012, Chris Williams (hereinafter "Project Sponsor") filed an application with the Planning Department (hereinafter "Department") for Conditional Use Authorization under Planning Code Section(s) 303, 790.01 and 721.44 for a change of use to establish a Restaurant (d.b.a. Mamma Ji's) within an RH-3 (Residential House, Three Family) District with a 40-X Height and Bulk District

On March 21, 2013, the San Francisco Planning Commission (hereinafter "Commission") conducted a duly noticed public hearing at a regularly scheduled meeting on Conditional Use Application No. 2012.1434C.

The Project is exempt from the California Environmental Quality Act ("CEQA") as a Class 1 categorical exemption under CEQA.

The Commission has heard and considered the testimony presented to it at the public hearing and has further considered written materials and oral testimony presented on behalf of the applicant, Department staff, and other interested parties.

MOVED, that the Commission hereby authorizes the Conditional Use requested in Application No. 2012.1434C, subject to the conditions contained in "EXHIBIT A" of this motion, based on the following findings:

FINDINGS

Having reviewed the materials identified in the preamble above, and having heard all testimony and arguments, this Commission finds, concludes, and determines as follows:

- 1. The above recitals are accurate and constitute findings of this Commission.
- 2. **Site Description and Present Use.** The project site at 4416 18th Street and is located on the north side of 18th Street between Douglass Street and Eureka Street in Block 2650, Lot 017. The property is located within a ¼ mile of both the Castro Street and Upper Market Street Neighborhood Commercial District and is in RH-3 (Residential House Three Family) Zoning District. The property is located within a lot that is approximately 75-feet deep and 25-feet wide and contains one commercial storefront on the first floor with two-floor that contain two residential units. The project site has a street frontage of 17 ½ -feet.

3. Surrounding Properties and Neighborhood.

The project site is located within an RH-3 District, which is characterized by a mixture of dwelling types including multi-unit dwelling structures that have separate entrances and nonresidential uses to provide for the needs of residents. Shopping facilities and transit lines are also often found within a short distance of these districts, including the Castro Street Neighborhood Commercial District, which is located three blocks east of the project site. The project site is also adjacent to two neighborhood serving commercial uses including Now Voyager, a travel agency and Adorabella's, a convenience store.

4. Project Description.

The Project Sponsor proposes to convert his existing Limited-Restaurant (d.b.a Mama Ji's) into a Restaurant (also d.b.a Mama Ji's), which will allow on-site beer, wine, and/or liquor sales for drinking on the premises (with ABC license types 41, 47, 49, 59, or 75) provided that the business operates as a Bona Fide Eating Establishment as defined in Section 790.142. The project sponsor intends to serve on-site beer and wine only. The Project does not include any interior or exterior alterations. The business is independently-owned and not considered a Formula Retail Restaurant. Pursuant to Planning Code Section 186, the proposed limited commercial nonconforming use can be established through conditional use authorization because it is located within ½ mile of both the Castro Street Neighborhood Commercial District and the Upper Market Street Neighborhood Commercial District

- 5. **Public Comment**. To date, the Department is not aware of any public opposition regarding the Project.
- 6. **Planning Code Compliance:** The Commission finds that the Project is consistent with the relevant provisions of the Planning Code in the following manner:
 - A. Limited Commercial Nonconforming Uses. Planning Code Section 186 states that any nonconforming use in an RH District which is located within ¼ mile from any Individual Area Neighborhood Commercial District and which complies with the most restrictive use limitations specified for the first story and below shall be exempt from the termination provisions of Section 185.

The project sponsor proposes a change of use for the previously Limited-Restaurant to a Restaurant which requires Conditional Use Authorization within both the Castro Street Neighborhood Commercial District and the Upper Market Street Neighborhood Commercial District, which are located within ¼ mile of the subject property. The Project is also required to comply with the conditions of operation pursuant to Planning Code Section 186(b) for limited commercial nonconforming uses.

B. **Hours of Operation.** Planning Code Section 186 states that the hours of operation for limited commercial nonconforming uses in an RM District shall be limited to the period between 6:00 a.m. and 10:00 p.m.

The Project's proposed hours of operation will be 8:00 a.m. to 10:00 p.m daily.

C. **Formula Retail Uses.** Planning Code Section 186 states that all uses meeting the definition of "formula retail" use shall not be permitted except by Conditional Use through the procedures of Planning Code Section 303.

The Project is not a "formula retail" use.

D. Street Frontage. Planning Code Section 186 states that the requirements of Section 145.1(c)(6) and (7) shall apply for limited commercial nonconforming uses. Planning Code Section 145.1(c)(6) require frontages with active uses that are not residential or PDR be fenestrated with transparent windows and doorways for no less than 60 percent of the street frontage at the ground level and allow visibility to the inside of the building. The use of dark or mirrored glass shall not count towards the required transparent area. Buildings located inside of, or within an unobstructed line of less than 300 feet of an Urban Bird Refuge, as defined in Section 139(c)(1), shall follow glazing requirements within Section 139(c) of the Code. Planning Code Section 145.1(c)(7) requires that any decorative railings or grillwork, other than wire mesh, which is placed in front of or behind ground floor windows, shall be at least 75 percent open to perpendicular view. Rolling or sliding security gates shall consist of open grillwork rather than solid material, so as to provide visual interest to pedestrians when the gates are closed, and to permit light to pass through mostly unobstructed. Gates, when

4

both open and folded or rolled as well as the gate mechanism, shall be recessed within, or laid flush with, the building facade.

The portion of the project site with active uses and is not residential has approximately 17 feet of lineal street frontage along 18th Street, which is devoted to either transparent windows or doorways, which amounts to 68 percent of the total street frontage.

E. **Parking**. Planning Section 151 of the Planning Code requires off-street parking for every 200 square-feet of occupied floor area, where the occupied floor area exceeds 5,000 square-feet.

The project site contains approximately 1,232 square-feet of occupied floor area and thus does not require any off-street parking.

F. **Signage**. Planning Code Section 186 states that any signs on the property shall be made to comply with the requirements of Article 6 of the Code applying to nonconforming uses. Any proposed signage will be subject to the review and approval of the Planning Department.

The project site currently has window signage that advertises the name of the business. Window signs are permitted, subject to the standards for an NC-1 District in Section 136.1(a) of the Planning Code and any new proposed signage shall be subject to the review of the Planning Department.

G. **Restaurant.** Planning Code Section 790.91 defines a restaurant as a retail eating or eating and drinking use which serves prepared, ready-to-eat cooked foods to customers for consumption on or off the premises and which has seating. It may have a Take-Out Food use as a minor and incidental use. It may provide on-site beer, wine, and/or liquor sales for drinking on the premises; however, if it does so it shall be required to operate as a Bona Fide Eating Place. It is distinct and separate from a Limited-Restaurant.

The Project meets the definition of a restaurant pursuant to Section 790.91 of the Planning Code.

- 7. **Planning Code Section 303** establishes criteria for the Planning Commission to consider when reviewing applications for Conditional Use approval. On balance, the project does comply with said criteria in that:
 - A. The proposed new uses and building, at the size and intensity contemplated and at the proposed location, will provide a development that is necessary or desirable, and compatible with, the neighborhood or the community.

The proposed use will not increase the size or intensity of the existing commercial space, which was previously used as a limited-restaurant. The project will fill the storefront with a desirable, locally owned neighborhood-serving use that will strengthen the diversity of goods offered within the area and contribute to the economic vitality of the neighborhood. Additionally, the Project would also provide entry-level job opportunities for local community.

- B. The proposed project will not be detrimental to the health, safety, convenience or general welfare of persons residing or working in the vicinity. There are no features of the project that could be detrimental to the health, safety or convenience of those residing or working the area, in that:
 - i. Nature of proposed site, including its size and shape, and the proposed size, shape and arrangement of structures;
 - The limited size and shape of the proposed small restaurant is compatible with the pattern of development in the area, and the Project does not include any alterations that will expand the building's envelope.
 - ii. The accessibility and traffic patterns for persons and vehicles, the type and volume of such traffic, and the adequacy of proposed off-street parking and loading;
 - The Planning Code does not require parking or loading for a 1,232 square-foot restaurant. The proposed use is designed to meet the needs of the immediate neighborhood and should not generate significant amounts of vehicular trips from the immediate neighborhood or citywide. Traffic patterns will remain substantially unaltered by the Project because patrons will have ample walking, bicycling, taxi and public transit options.
- iii. The safeguards afforded to prevent noxious or offensive emissions such as noise, glare, dust and odor;
 - The Project will not create substantial emissions and Conditions of Approval will require compliance with applicable City codes to control noise, dust and odor associated with the kitchen.
- iv. Treatment given, as appropriate, to such aspects as landscaping, screening, open spaces, parking and loading areas, service areas, lighting and signs;
 - The Project does not require any additional landscaping or screening, and any proposed signage shall be subject to review by the Planning Department and required to meet all applicable provisions set forth in Article 6.
- C. That the use as proposed will comply with the applicable provisions of the Planning Code and will not adversely affect the General Plan.
 - The Project complies with all relevant requirements and standards of the Planning Code and is consistent with objectives and policies of the General Plan as detailed below.
- 8. **General Plan Compliance.** The Project is, on balance, consistent with the following Objectives and Policies of the General Plan:

NEIGHBORHOOD COMMERCE

Objectives and Policies

OBJECTIVE 1:

MANAGE ECONOMIC GROWTH AND CHANGE TO ENSURE ENHANCEMENT OF THE TOTAL CITY LIVING AND WORKINIG ENVIRONMENT.

Policy 1.1:

Encourage development, which provides substantial net benefits and minimizes undesirable consequences. Discourage development that has substantial undesirable consequences that cannot be mitigated.

Policy 1.2:

Assure that all commercial and industrial uses meet minimum, reasonable performance standards.

The Project will utilize an existing commercial storefront to provide desirable goods and services to the neighborhood that is independently owned and operated and will provide resident employment opportunities to those in the community.

OBJECTIVE 2:

MAINTAIN AND ENHANCE A SOUND AND DIVERSE ECONOMIC BASE AND FISCAL STRUCTURE FOR THE CITY.

Policy 2.1:

Seek to retain existing commercial and industrial activity and to attract new such activity to the City.

The Project will establish a new Restaurant in the immediate neighborhood that could generate additional pedestrian activity to the area. This will contribute to the diverse economic base of the City.

OBJECTIVE 3:

PROVIDE EXPANDED EMPLOYMENT OPPORTUNITIES FOR CITY RESIDENTS, PARTICULARLY THE UNEMPLOYED AND ECONOMICALLY DISADVANTAGED.

Policy 3.1:

Promote the attraction, retention and expansion of commercial and industrial firms, which provide employment improvement opportunities for unskilled and semi-skilled workers.

The Project will create entry-level employment opportunities for local unskilled and semi-skilled workers.

TRANSPORTATION ELEMENT

Objectives and Policies

SAN FRANCISCO
PLANNING DEPARTMENT

OBJECTIVE 1:

MEET THE NEEDS OF ALL RESIDENTS AND VISITORS FOR SAFE, CONVENIENT AND INEXPENSIVE TRAVEL WITHIN SAN FRANCISCO AND BETWEEN THE CITY AND OTHER PARTS OF THE REGION WHILE MAINTAINING THE HIGH QUALITY LIVING ENVIRONMENT OF THE BAY AREA.

Policy 1.3:

Give priority to public transit and other alternatives to the private automobile as the means of meeting San Francisco's transportation needs, particularly those of commuters.

The Project is located in an area well served by public transit, minimizing the need for private automobiles. The availability of transit, combined with the small scale of the use, will mitigate impacts.

OBJECTIVE 11:

ESTABLISH PUBLIC TRANSIT AS THE PRIMARY MODE OF TRANSPORTATION IN SAN FRANCISCO AND AS A MEANS THROUGH WHICH TO GUIDE FUTRUE DEVELOPMENT AND IMPROVE REGIONAL MOBILITY AND AIR QUALITY.

Policy 11.3:

Encourage development that efficiently coordinates land use with transit service, requiring that developers address transit concerns as well as mitigate traffic problems.

The Project will not interfere with transit service operations. Approval of the Project should not significantly alter the existing levels of vehicle traffic.

- 9. **Planning Code Section 101.1(b)** establishes eight priority-planning policies and requires review of permits for consistency with said policies. On balance, the Project does comply with said policies in that:
 - A. That existing neighborhood-serving retail uses be preserved and enhanced and future opportunities for resident employment in and ownership of such businesses be enhanced.

The Project enhances the neighborhood by occupying an existing commercial space with a locally-owned restaurant that will provide new job opportunities for community residents.

B. That existing housing and neighborhood character be conserved and protected in order to preserve the cultural and economic diversity of our neighborhoods.

The Project will occupy an existing space for a nonconforming limited commercial use and will preserve the existing housing and neighborhood character.

C. That the City's supply of affordable housing be preserved and enhanced,

No housing will be removed for this Project.

D. That commuter traffic not impede MUNI transit service or overburden our streets or neighborhood parking.

The Project is replacing a commercial use in the same space and will not result in a significant increase in any type of traffic or parking associated with the use. Additionally, the subject site is well served by Muni transit service.

E. That a diverse economic base be maintained by protecting our industrial and service sectors from displacement due to commercial office development, and that future opportunities for resident employment and ownership in these sectors be enhanced.

The Project will not displace any service or industry establishment. The Project will not affect industrial or service sector uses or related employment opportunities. Ownership of industrial or service sector businesses will not be affected by this Project.

F. That the City achieves the greatest possible preparedness to protect against injury and loss of life in an earthquake.

The Project is designed and will be constructed to conform to the structural and seismic safety requirements of the City Building Code. This proposal will not affect the property's ability to withstand an earthquake.

G. That landmarks and historic buildings be preserved.

A landmark or historic building does not occupy the Project site.

H. That our parks and open space and their access to sunlight and vistas be protected from development.

The Project does not include any changes to the existing building envelope and will have no negative impact on existing parks and open spaces.

- 10. The Project is consistent with and would promote the general and specific purposes of the Code provided under Section 101.1(b) in that, as designed, the Project would contribute to the character and stability of the neighborhood and would constitute a beneficial development.
- 11. The Commission hereby finds that approval of the Conditional Use authorization would promote the health, safety and welfare of the City.

DECISION

That based upon the Record, the submissions by the Applicant, the staff of the Department and other interested parties, the oral testimony presented to this Commission at the public hearings, and all other written materials submitted by all parties, the Commission hereby **APPROVES Conditional Use Application No. 2012.1434C** subject to the following conditions attached hereto as "EXHIBIT A" in general conformance with plans on file, dated February 11, 2013 and stamped "EXHIBIT B", which is incorporated herein by reference as though fully set forth.

APPEAL AND EFFECTIVE DATE OF MOTION: Any aggrieved person may appeal this Conditional Use Authorization to the Board of Supervisors within thirty (30) days after the date of this Motion No. 18742. The effective date of this Motion shall be the date of this Motion if not appealed (After the 30-day period has expired) OR the date of the decision of the Board of Supervisors if appealed to the Board of Supervisors. For further information, please contact the Board of Supervisors at (415) 554-5184, City Hall, Room 244, 1 Dr. Carlton B. Goodlett Place, San Francisco, CA 94102.

I hereby certify that the Planning Commission ADOPTED the foregoing Motion on March 21, 2013.

Jonas Ionin Acting Commission Secretary

AYES: Commissioners Hillis, Sugaya, Fong, Moore, Antonini, Borden, and Wu

NAYES: None

ABSENT: None

ADOPTED: March 21, 2013

10

EXHIBIT A

AUTHORIZATION

This authorization is for a conditional use to allow a Restaurant (d.b.a. Mamma Ji's) located at 4416 18th Street, Block 2650, and Lot 017 pursuant to Planning Code Section(s) 303 and 715.44 and 721.44 within as RH-3 (Residential-House, Three Family)District with a 40-X Height and Bulk District; in general conformance with plans, dated February 11, 2013, and stamped "EXHIBIT B" included in the docket for Case No. **2012.1434C** and subject to conditions of approval reviewed and approved by the Commission on March 21, 2013 under Motion No. **XXXXX**. This authorization and the conditions contained herein run with the property and not with a particular Project Sponsor, business, or operator.

RECORDATION OF CONDITIONS OF APPROVAL

Prior to the issuance of the building permit or commencement of use for the Project the Zoning Administrator shall approve and order the recordation of a Notice in the Official Records of the Recorder of the City and County of San Francisco for the subject property. This Notice shall state that the Project is subject to the conditions of approval contained herein and reviewed and approved by the Planning Commission on March 21, 2013 under Motion No. **XXXXX**.

PRINTING OF CONDITIONS OF APPROVAL ON PLANS

The conditions of approval under the 'Exhibit A' of this Planning Commission Motion No. **XXXX** shall be reproduced on the Index Sheet of construction plans submitted with the Site or Building permit application for the Project. The Index Sheet of the construction plans shall reference to the Conditional Use authorization and any subsequent amendments or modifications.

SEVERABILITY

The Project shall comply with all applicable City codes and requirements. If any clause, sentence, section or any part of these conditions of approval is for any reason held to be invalid, such invalidity shall not affect or impair other remaining clauses, sentences, or sections of these conditions. This decision conveys no right to construct, or to receive a building permit. "Project Sponsor" shall include any subsequent responsible party.

CHANGES AND MODIFICATIONS

Changes to the approved plans may be approved administratively by the Zoning Administrator. Significant changes and modifications of conditions shall require Planning Commission approval of a new Conditional Use authorization.

Conditions of Approval, Compliance, Monitoring, and Reporting PERFORMANCE

1. Validity and Expiration. The authorization and right vested by virtue of this action is valid for three years from the effective date of the Motion. A building permit from the Department of Building Inspection to construct the Project and/or commence the approved use must be issued as this Conditional Use authorization is only an approval of the proposed Project and conveys no independent right to construct the Project or to commence the approved use. The Planning Commission may, in a public hearing, consider the revocation of the approvals granted if a site or building permit has not been obtained within three (3) years of the date of the Motion approving the Project. Once a site or building permit has been issued, construction must commence within the timeframe required by the Department of Building Inspection and be continued diligently to completion. The Commission may also consider revoking the approvals if a permit for the Project has been issued but is allowed to expire and more than three (3) years have passed since the Motion was approved.

For information about compliance, contact Code Enforcement, Planning Department at 415-575-6863, www.sf-planning.org

2. **Extension.** This authorization may be extended at the discretion of the Zoning Administrator only where failure to issue a permit by the Department of Building Inspection to perform said tenant improvements is caused by a delay by a local, State or Federal agency or by any appeal of the issuance of such permit(s).

For information about compliance, contact Code Enforcement, Planning Department at 415-575-6863, www.sf-planning.org

DESIGN

3. **Signage.** Any signs on the property shall be made to comply with the requirements of Article 6 of the Planning Code applying to nonconforming uses.

MONITORING

- 4. **Enforcement.** Violation of any of the Planning Department conditions of approval contained in this Motion or of any other provisions of Planning Code applicable to this Project shall be subject to the enforcement procedures and administrative penalties set forth under Planning Code Section 176 or Section 176.1. The Planning Department may also refer the violation complaints to other city departments and agencies for appropriate enforcement action under their jurisdiction. For information about compliance, contact Code Enforcement, Planning Department at 415-575-6863, www.sf-planning.org
- 5. **Revocation due to Violation of Conditions.** Should implementation of this Project result in complaints from interested property owners, residents, or commercial lessees which are not resolved by the Project Sponsor and found to be in violation of the Planning Code and/or the specific conditions of approval for the Project as set forth in Exhibit A of this Motion, the Zoning

Administrator shall refer such complaints to the Commission, after which it may hold a public hearing on the matter to consider revocation of this authorization.

For information about compliance, contact Code Enforcement, Planning Department at 415-575-6863, www.sf-planning.org

OPERATION

- 6. **Garbage, Recycling, and Composting Receptacles.** Garbage, recycling, and compost containers shall be kept within the premises and hidden from public view, and placed outside only when being serviced by the disposal company. Trash shall be contained and disposed of pursuant to garbage and recycling receptacles guidelines set forth by the Department of Public Works. For information about compliance, contact Bureau of Street Use and Mapping, Department of Public Works at 415-554-.5810, http://sfdpw.org
- 7. **Sidewalk Maintenance.** The Project Sponsor shall maintain the main entrance to the building and all sidewalks abutting the subject property in a clean and sanitary condition in compliance with the Department of Public Works Streets and Sidewalk Maintenance Standards.

 For information about compliance, contact Bureau of Street Use and Mapping, Department of Public Works, 415-695-2017, http://sfdpw.org
- 8. **Noise Control.** The premises shall be adequately soundproofed or insulated for noise and operated so that incidental noise shall not be audible beyond the premises or in other sections of the building and fixed-source equipment noise shall not exceed the decibel levels specified in the San Francisco Noise Control Ordinance.

For information about compliance with the fixed mechanical objects such as rooftop air conditioning, restaurant ventilation systems, and motors and compressors with acceptable noise levels, contact the Environmental Health Section, Department of Public Health at (415) 252-3800, www.sfdph.org

For information about compliance with the construction noise, contact the Department of Building Inspection, 415-558-6570, www.sfdbi.org

For information about compliance with the amplified sound including music and television contact the Police Department at 415-553-0123, <u>www.sf-police.org</u>

- 9. **Odor Control.** While it is inevitable that some low level of odor may be detectable to nearby residents and passersby, appropriate odor control equipment shall be installed to prevent any significant noxious or offensive odors from escaping the premises.

 For information about compliance with odor or other chemical air pollutants standards, contact the Bay.
 - For information about compliance with odor or other chemical air pollutants standards, contact the Bay Area Air Quality Management District, (BAAQMD), 1-800-334-ODOR (6367), www.baaqmd.gov and Code Enforcement, Planning Department at 415-575-6863, www.sf-planning.org
- 10. Community Liaison. Prior to issuance of a building permit to construct the Project and implement the approved use, the Project Sponsor shall appoint a community liaison officer to deal with the issues of concern to owners and occupants of nearby properties. The Project Sponsor shall provide the Zoning Administrator with written notice of the name, business address, and telephone number of the community liaison. Should the contact information change, the Zoning Administrator shall be made aware of such change. The community liaison shall

SAN FRANCISCO
PLANNING DEPARTMENT

12

report to the Zoning Administrator what issues, if any, are of concern to the community and what issues have not been resolved by the Project Sponsor.

For information about compliance, contact Code Enforcement, Planning Department at 415-575-6863, www.sf-planning.org


11. **Hours of Operation.** The subject establishment is limited to the following hours of operation: 6:00 a.m. to 10:00 p.m. daily.

For information about compliance, contact Code Enforcement, Planning Department at 415-575-6863, www.sf-planning.org

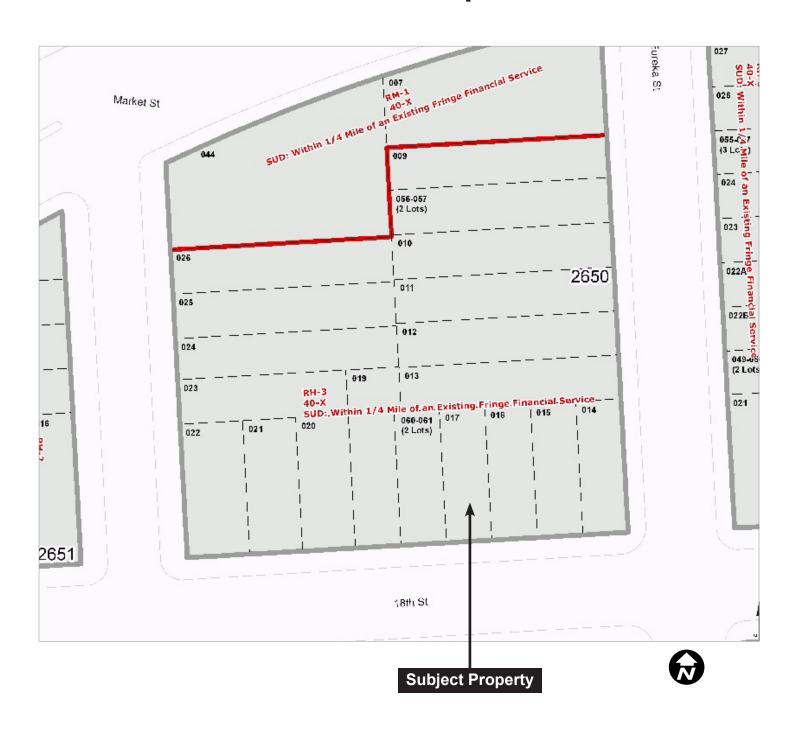
Exhibit A

SAN FRANCISCO
PLANNING DEPARTMENT

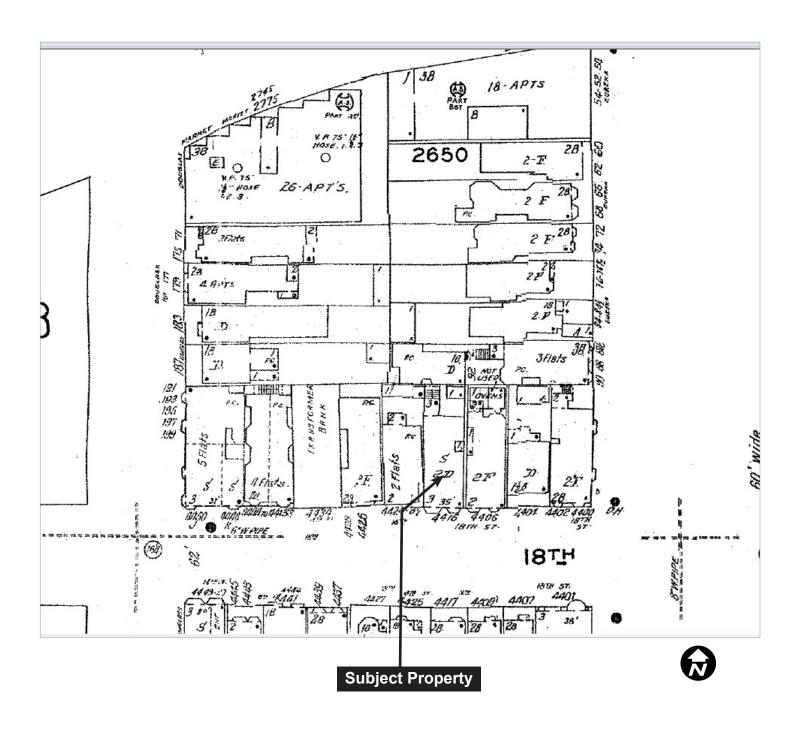
Conditional Use Authorization
Case Number 2012.1434C
Restaurant
4416 18th Street



Parcel Map



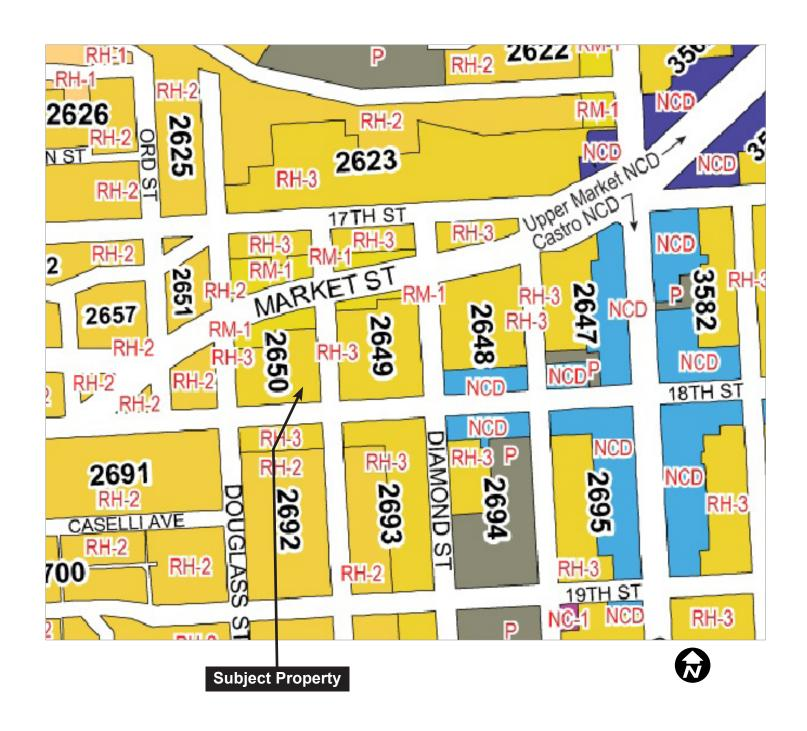
Sanborn Map



SAN FRANCISCO
PLANNING DEPARTMENT

Conditional Use Authorization Case Number 2012.1434C Restaurant 4416 18th Street

Zoning Map



Aerial Map



Subject Property



SAN FRANCISCO
PLANNING DEPARTMENT

Conditional Use Authorization Case Number 2012.1434C Restaurant 4416 18th Street

Site Photos

Project Site - 4416 18th Street







Exhibit B

SAN FRANCISCO
PLANNING DEPARTMENT

Conditional Use Authorization
Case Number 2012.1434C
Restaurant
4416 18th Street





Date of Issuance: (Project Number:

02.11.13

Title Sheet

Conditional Use Permit -Revision 2

CUP Rev 2

CUP Rev 1

01.28.2013

11.16.2012

02.11.2013

RECORD OF DRAWING ISSUANCE

Conditional Use Permit

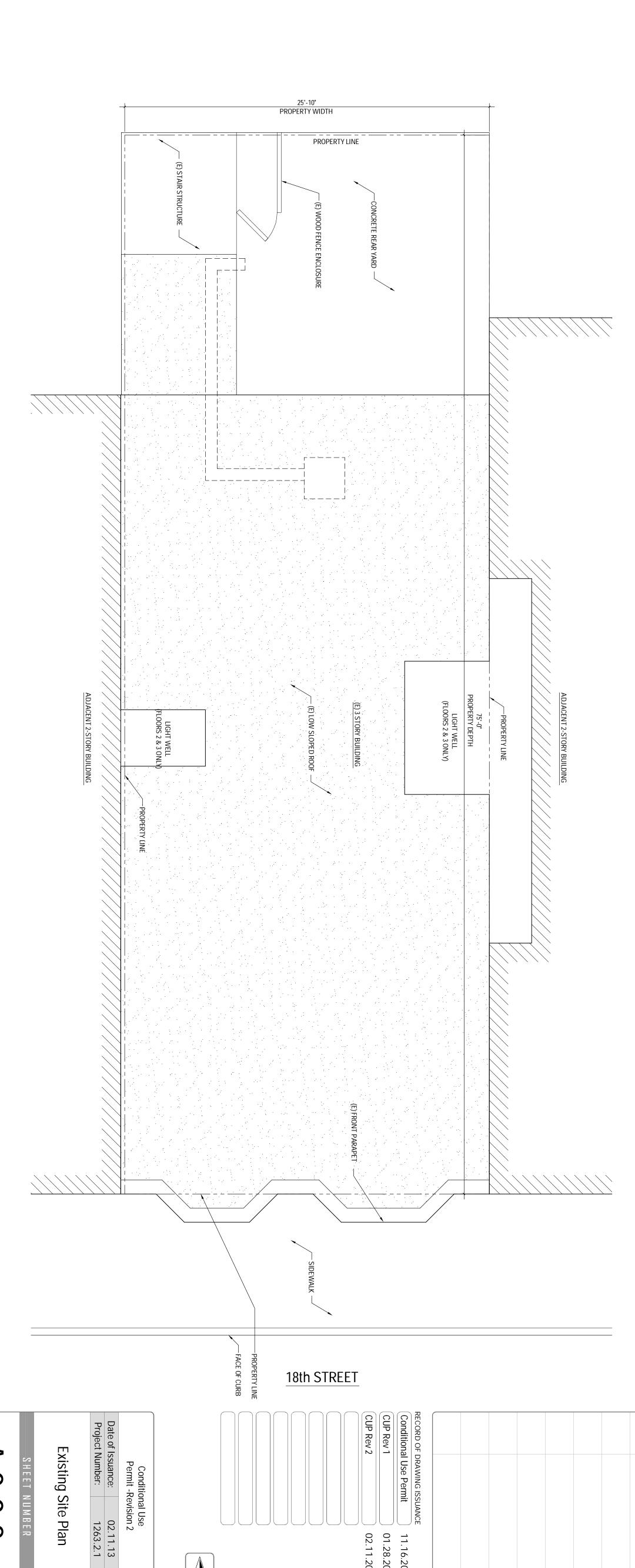
SCHEDULE SYMBOLS AND SHEET LOCATIONS

MARTINKOVIC MILFORD ARCHITECTS

Street | San Francisco, CA 94102 T 415 346 9990 Mama

Ji'S

4416 18th Street San Francisco, CA 94114




01.28.2013 02.11.2013

11.16.2012

EXISTING SITE PLAN

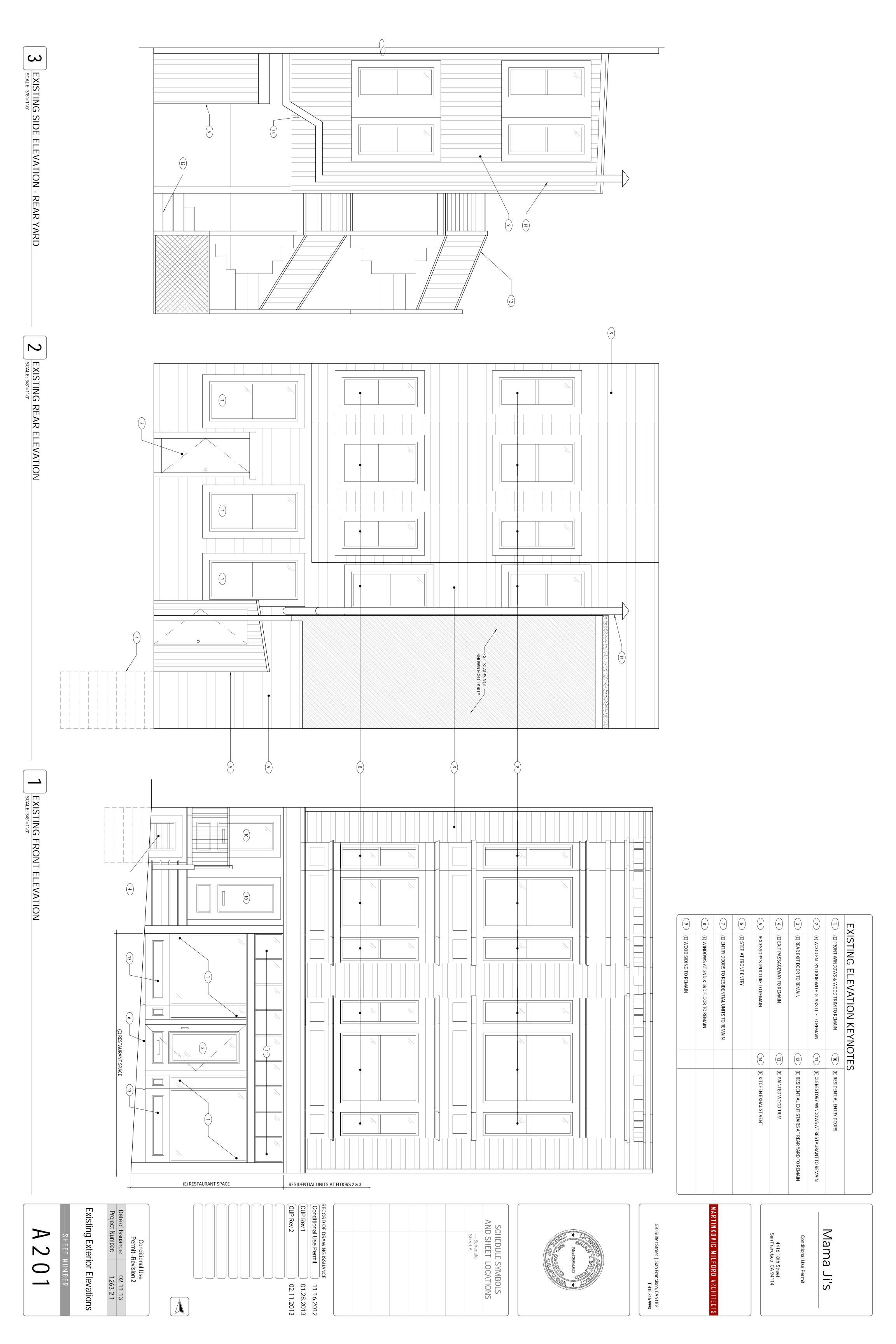
Existing Site Plan

SCHEDULE SYMBOLS AND SHEET LOCATIONS

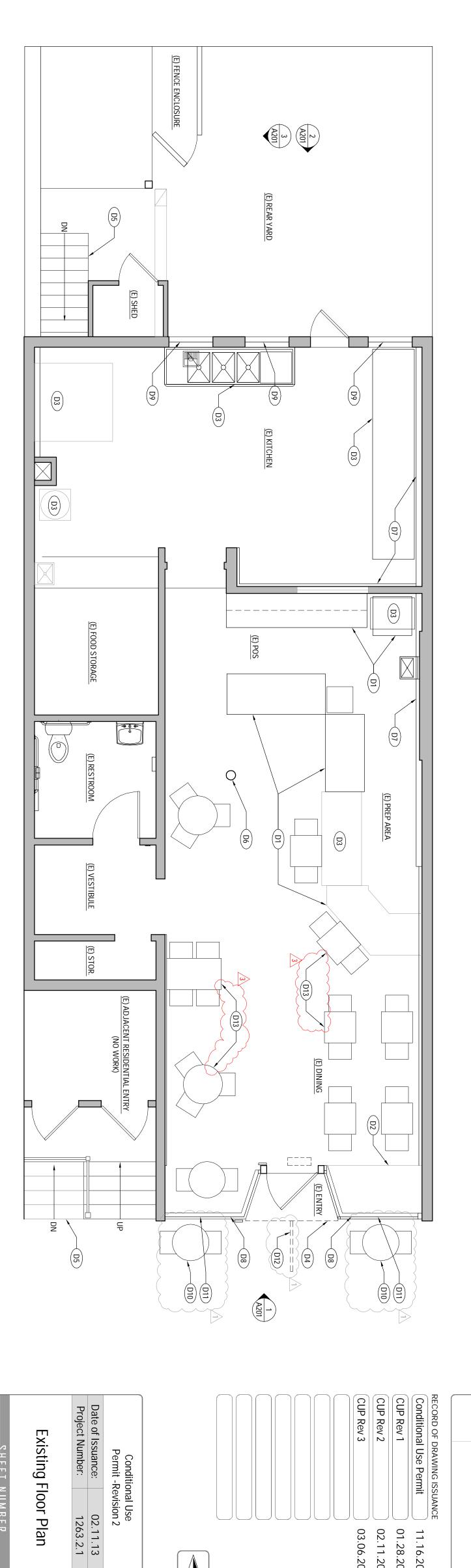


MARTINKOVIC MILFORD ARCHITECTS Street | San Francisco, CA 94102 T 415 346 9990

Mama Ji's 4416 18th Street San Francisco, CA 94114








01.28.2013 02.11.2013 03.06.2013

11.16.2012

Existing Floor Plan



| A LOS ABOUT AND A LOS ABOUT A |
|---|
| |

SCHEDULE SYMBOLS
AND SHEET LOCATIONS

--- Schedule
Sheet A---

| T 415 346 9990 | | NACTINE VIE VII EDOD ADEULTERTO | | 4416 18th Street San Francisco, CA 94114 | Conditional Use Permit | Mama Ji's | |
|----------------|--|-------------------------------------|--|---|------------------------|-----------|--|

(E) CASEWORK/SHELVING

EXISTING &
DEMOLITION KEYNOTES

PARTITION LEGEND

(E) WALL TO REMAIN