

# SAN FRANCISCO PLANNING DEPARTMENT

# **Executive Summary Large Project Authorization**

**HEARING DATE: AUGUST 8, 2013** 

1650 Mission St. Suite 400 San Francisco, CA 94103-2479

Reception:

415.558.6378

Fax:

415.558.6409

Planning Information: **415.558.6377** 

Date: August 1, 2013

*Case No.:* **2005.0408 X** *Project Address:* **2290 3rd St** 

Zoning: UMU (Urban Mixed Use) Zoning District

Life Science and Medical Special Use District

68-X Height and Bulk District

*Block/Lot*: 4059/009

Project Sponsor: Pier Point, LLC

425 Divisadero St #303

San Francisco CA, 94117

Staff Contact: Corey Teague – (415) 575-9081

corey.teague@sfgov.org

Recommendation: Approval with Conditions

# PROJECT DESCRIPTION

The proposed project includes demolition of the existing 4,125 square-foot building and removal of a 24-space surface parking lot on the project site, and construction of a new 68-foot-tall, five-story-over-17-foot-tall-podium, 59,682 square-foot residential mixed-use building with up to 71 residential units and approximately 1,783 square feet of ground-floor neighborhood-serving retail, and a ground floor parking garage containing up to 48 residential spaces arranged on automated stackers and one car share space.

The ground floor along 3rd Street includes six 17-foot-tall, townhome-style residential units. The project would also include an approximately 2,670-square-foot semi-subterranean basement containing about 71 Class 1 bicycle parking spaces and assorted building services and storage. Five Class 2 bicycle spaces would be located near the lobby and retail areas.

# SITE DESCRIPTION AND PRESENT USE

The approximately 14,050-square-foot project site is located on the northwest corner of the intersection of Third and 20<sup>th</sup> Streets within the Central Waterfront Area in the Dogpatch neighborhood, within the UMU (Urban Mixed-Use) Zoning District, and a 68-X height and bulk district. The project site contains a vacant 4,125 square-foot, one-story, 21-foot-tall commercial building and a 24-space surface parking lot.

#### SURROUNDING PROPERTIES AND NEIGHBORHOOD

The proposed building fronts on the northwest corner of 3<sup>rd</sup> and 20<sup>th</sup> Streets, and is within a large cluster of UMU zoning that runs from Mission Bay to 22<sup>nd</sup> Street. The lot directly west of the project site is

Executive Summary
Hearing Date: August 8, 2013

occupied by a single-story K-8 private school (d.b.a. La Scuola Internazionale di San Francisco) and an adjoining playground. The lot directly north of the project site is occupied by a two-story live/work building with two units. There is no street parking on the Third Street side of the project site and the 22 Fillmore bus route terminus is located on the 20<sup>th</sup> Street side of the project.

The northeast border of the Dogpatch Historic District is located across the street at the southwest corner of 20<sup>th</sup> and 3<sup>rd</sup> Streets. More specifically, that southwestern corner site is occupied by the former Potrero Hill Police Station at 2300 3<sup>rd</sup> Street. While not located within the Dogpatch Historic District, the American Can Co. Building at 2301 3<sup>rd</sup> Street is located on the southeast corner of 20<sup>th</sup> and 3<sup>rd</sup> Streets. Esprit Park, an 80,000-square-foot rectangular grassy park, is also located two blocks west of the project site.

# **ENVIRONMENTAL REVIEW**

Pursuant to the Guidelines of the State Secretary of Resources for the implementation of the California Environmental Quality Act (CEQA), on July 30, 3013, the Planning Department of the City and County of San Francisco determined that the proposed application was exempt from further environmental review under Section 15183 of the CEQA Guidelines and California Public Resources Code Section 21083.3. The Project is consistent with the adopted zoning controls in the Eastern Neighborhoods Area Plan and was encompassed within the analysis contained in the Eastern Neighborhoods Area Plan Final EIR. Since the Final EIR was finalized, there have been no substantial changes to the Eastern Neighborhoods Area Plan and no substantial changes in circumstances that would require major revisions to the Final EIR due to the involvement of new significant environmental effects or an increase in the severity of previously identified significant impacts, and there is no new information of substantial importance that would change the conclusions set forth in the Final EIR.

# **HEARING NOTIFICATION**

TYPE	REQUIRED PERIOD	REQUIRED NOTICE DATE	ACTUAL NOTICE DATE	ACTUAL PERIOD
Classified News Ad	20 days	July 19, 2013	July 17, 2013	22 days
Posted Notice	20 days	July 19, 2013	July 19, 2013	20 days
Mailed Notice	20 days	July 19, 2013	July 18, 2013	21 days

# **PUBLIC COMMENT**

The Department received 8 letters of support for the project, and no letters of opposition.

# ISSUES AND OTHER CONSIDERATIONS

• The original development proposal was for a 7-story building containing 17,000 square feet of commercial space on the ground and second floors that would function as a large commissary with smaller sublet areas for local food providers. The original proposal also included 52 dwelling units, 43 residential off-street parking spaces, and 6 commercial off-street parking spaces in a basement level garage. The project would have required modifications for rear yard,

SAN FRANCISCO
PLANNING DEPARTMENT

Executive Summary Hearing Date: August 8, 2013

open space, dwelling unit exposure, vertical architectural elements, and bay windows. The original proposal was abandoned and the new proposal was introduced in early 2013.

- The proposed ground floor dwelling units along 3<sup>rd</sup> Street are designed to meet the Ground Floor Residential Guidelines by providing an appropriately designed 7-foot setback and a 2-story expression (i.e. the 7-foot setback ceases at the 3<sup>rd</sup> floor and above). The only exceptions to these setbacks are the "bookend" portions of the residential frontage that help separate the residential space from other adjacent uses (i.e. retail and neighboring property).
- The curb cut along 20<sup>th</sup> Street was vetted by the Municipal Transportation Agency (MTA) to ensure minimal impact on the terminus of the 22 Fillmore bus line. Additionally, the project will provide a bathroom for MUNI operators adjacent to the garage entrance on 20<sup>th</sup> Street.
- The rear yard is required to be at least 25 percent of the lot depth and to be provided at the first floor containing a dwelling unit. The proposed rear yard meets the requirement of 25 percent of the lot depth. However, the project includes ground floor dwelling units fronting 3<sup>rd</sup> Street. Therefore, the project requests a modification to the rear yard requirement of Planning Code Section 134 to allow the otherwise code-compliant rear yard to begin at the second floor instead of the ground floor.
- The project is electing to meet its affordable housing requirement by providing on-site affordable units. The property is designated as a Tier B site for affordable housing within the UMU Zoning District. Therefore, the on-site requirement is 16 percent. As such, the project will provide 11 on-site affordable units (1 three-bedroom, 4 two-bedroom, 3 one-bedroom, and 3 studios).

# REQUIRED COMMISSION ACTION

In order for the project to be approved, the Commission must grant Large Project Authorization to allow the construction of a new mixed use building larger than 25,000 square feet, with an exception to Planning Code Section 134 to provide an otherwise code-complying rear yard at the second story and above, pursuant to Planning Code Sections 134(f) and 329.

# BASIS FOR RECOMMENDATION

- The project is appropriate urban infill that will add needed housing, including 11 affordable housing units, in an area of UMU zoning that is transitioning towards more residential uses.
- The project will introduce well designed ground floor dwelling units along 3<sup>rd</sup> Street and otherwise activate the frontages along 3<sup>rd</sup> Street and 20<sup>th</sup> Street.
- The project will remove an existing curb cut from 3<sup>rd</sup> Street a transit-oriented street and the proposed curb cut on 20<sup>th</sup> Street was vetted by the MTA to ensure minimal impact to the terminus of the 22 Fillmore bus line.

CASE NO. 2005.0408X 2290 3<sup>rd</sup> Street

Executive Summary Hearing Date: August 8, 2013

• The project proposes a high-quality design that is consistent with the Planning Code, Central Waterfront Area Plan, and the General Plan overall.

# RECOMMENDATION: Approval with Conditions

#### **Attachments:**

Parcel Map Sanborn Map Aerial Photographs

Site Photo

Zoning Map

CEQA Document - Community Plan Exemption

Affidavit for First Source Hiring

Affidavit for Compliance with the Inclusionary Housing Program

Residential Pipeline Form

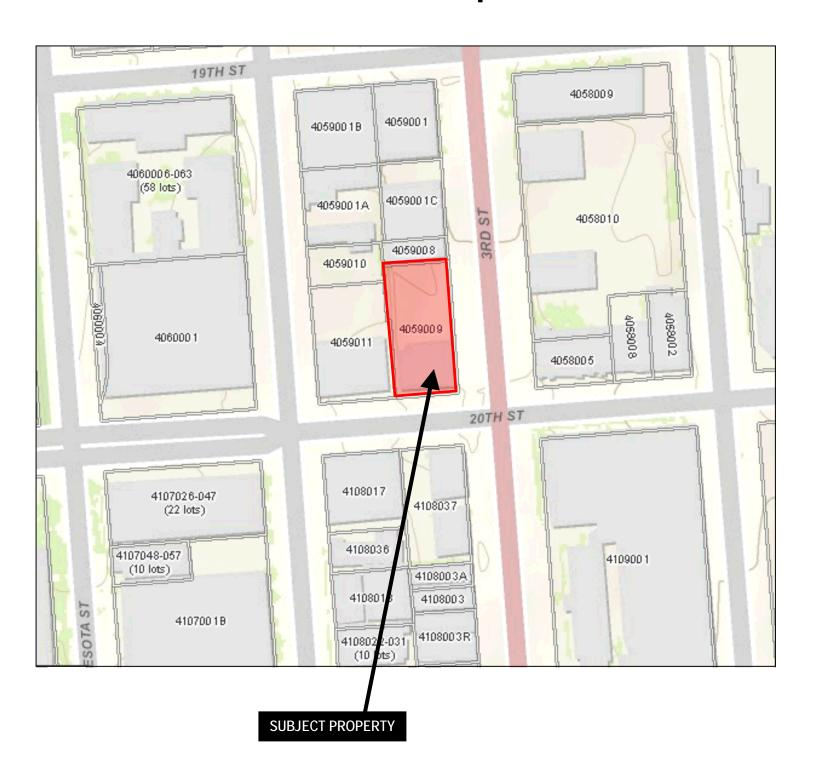
Draft LPA Motion (including MMRP)

Sponsor Submittal

- -Letter to Planning Commission
- -Letters of Support
- -Plans and Graphics Package

 $\textit{CT: G:} \\ \textit{Documents} \\ \textit{C1200512290 3} \\ \textit{rd St1} \\ \textit{Executive Summary.doc}$ 

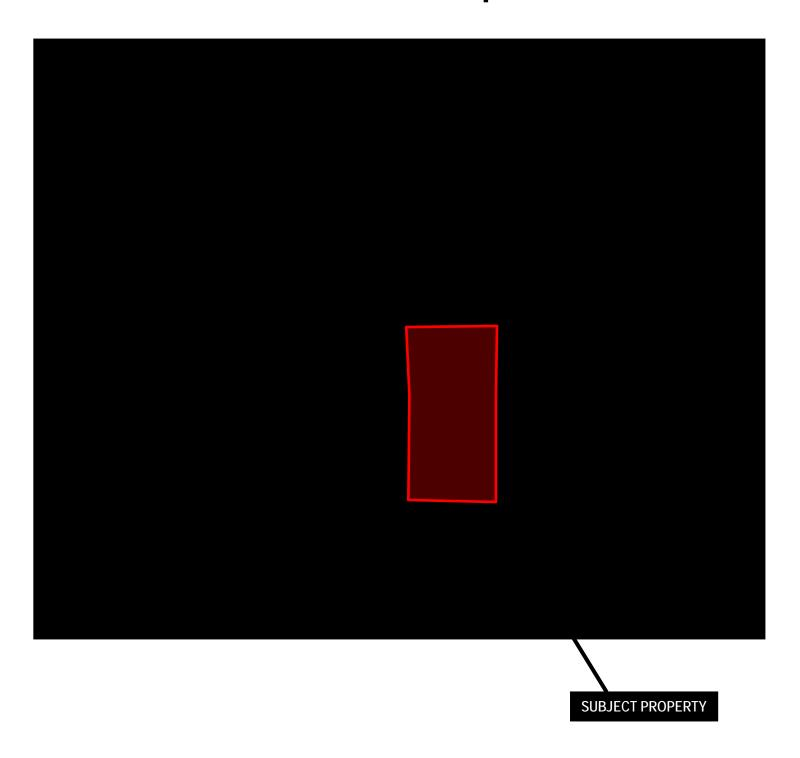
# **Parcel Map**





Large Project Authorization **Case Number 2005.0408EX** Mixed Use Development 2290 3<sup>rd</sup> Street

# Sanborn Map\*

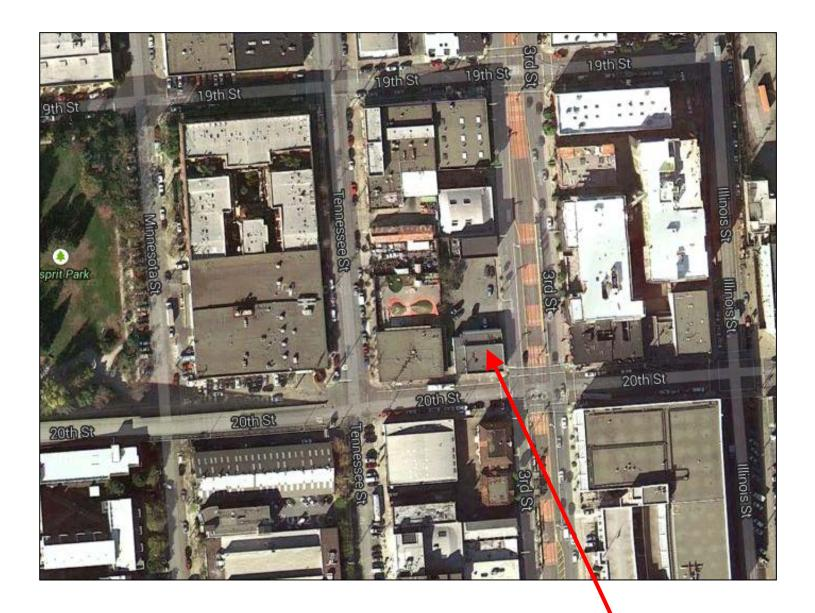


\*The Sanborn Maps in San Francisco have not been updated since 1998, and this map may not accurately reflect existing conditions.



Large Project Authorization **Case Number 2005.0408EX** Mixed Use Development 2290 3<sup>rd</sup> Street

# **Aerial Photo**



SUBJECT PROPERTY



Large Project Authorization
Case Number 2005.0408EX
Mixed Use Development
2290 3rd Street

# **Aerial Photo**



SUBJECT PROPERTY



Large Project Authorization
Case Number 2005.0408EX
Mixed Use Development
2290 3rd Street

# **Site Photo**



Large Project Authorization **Case Number 2005.0408EX** Mixed Use Development 2290 3<sup>rd</sup> Street

# **Zoning Map**



Large Project Authorization **Case Number 2005.0408EX** Mixed Use Development 2290 3<sup>rd</sup> Street



# SAN FRANCISCO PLANNING DEPARTMENT

# Certificate of Determination EXEMPTION FROM ENVIRONMENTAL REVIEW

Case No.:

2005.0408E

Project Title:

2290-2298 Third Street Residential-Retail Project

1650 Mission St. Suite 400 San Francisco, CA 94103-2479

Reception:

Fax:

Planning

Information:

415.558.6377

415.558.6378

415.558.6409

Zoning:

Urban Mixed Use (UMU) District

68-X Height and Bulk District

Block/Lot:

4059/009

Lot Size:

14,050 square feet

Plan Area:

Central Waterfront Area Plan

Subarea of Eastern Neighborhoods Area Plan

Project Sponsor:

Build Inc. - Michael Yarne (415-551-7612)

Staff Contact:

PROJECT DESCRIPTION:

Brett Bollinger - (415) 575-9024

brett.bollinger@sfgov.org

The project site is located in the Central Waterfront Area adjacent to the Dogpatch neighborhood on the northwest corner of the intersection of Third and 20th Streets. The project block's boundaries are Nineteenth Street (north), Third Street (east), 20th Street (south), and Tennessee Street (west). The project sponsor proposes to demolish a vacant 4,125-square-foot (sf), one-story, 21-foot-tall commercial building, remove a 24-space surface parking lot, and construct a 68-foot-tall, six-story, 59,682-sf residential mixed-use building with up to 71 residential units and approximately 1,783 sf of ground-floor neighborhood-serving retail, and a 7,910 sf, ground-floor parking garage, including up to six ground-floor townhome-style residential units. Approximately 8,767 sf of common usable open space would be provided by a podium-level rear yard and several interconnected roof decks.

Continued on the following page.

# **EXEMPT STATUS:**

Exempt per Section 15183 of the California Environmental Quality Act (CEQA) Guidelines and California Public Resources Code Section 21083.3

# **DETERMINATION:**

I do hereby certify that the above determination has been made pursuant to State and Local requirements.

Sarah B. Jones

Acting Environmental Review Officer

~C+

Michael Yarne, Project Contact Cory Teague, Current Planning Division

Virnaliza Byrd, M.D.F.

Supervisor Malia Cohen, District 10

July 30, 2013

Exemption/Exclusion File

# PROJECT DESCRIPTION (CONT'D.):

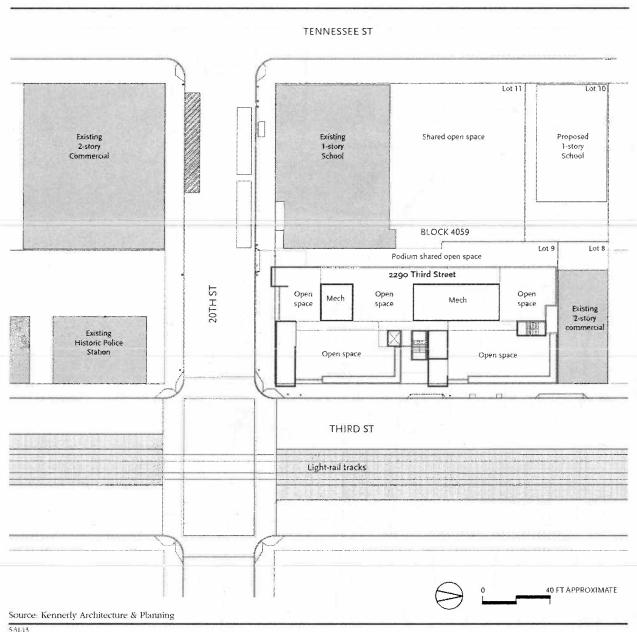
There would be about 20 studio units (419-sf average), 22 one-bedroom units (633-sf average), 25 two-bedroom units (902-sf average), and 4 three-bedroom units (954-sf average). The parking garage would contain between 30 to 48 residential spaces arranged on automated stackers and one car-share space. The garage would not include an off-street loading space; however, the garage would accommodate a 20-foot service van. The project would also include an approximately 2,670-sf semi-subterranean basement containing about 71 Class 1 bicycle parking spaces and assorted building services and storage. See Figures 1 through 8, pages 3 to 10.

The existing building located on the project site, constructed in 1917, has a National Register of Historic Places Status Code of 4D2, indicating that it has potential historical value as a contributor to a fully documented historic district that may become eligible for listing.

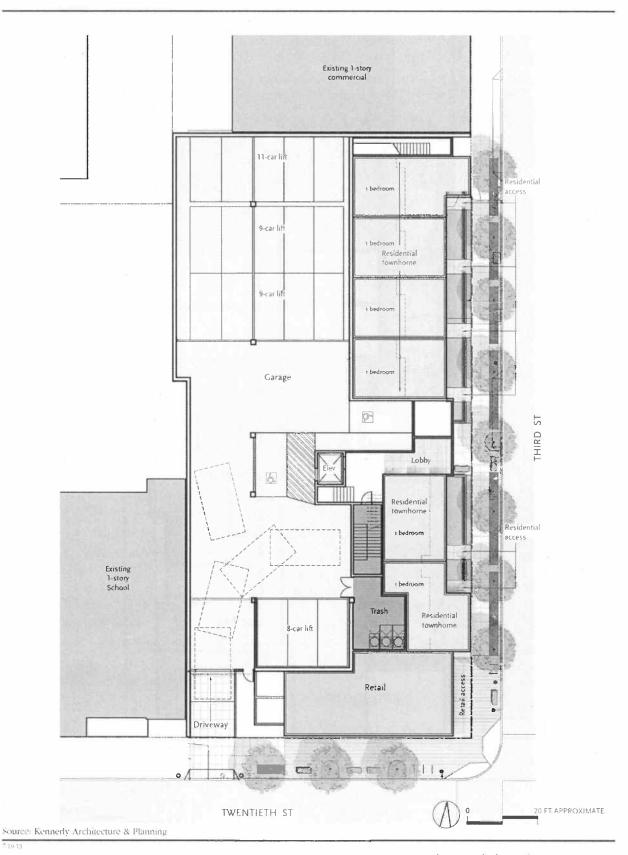
The proposed project would require Large Project Authorization (LPA) under *Planning Code* Section 329, which constitutes the Approval Action for the proposed project.



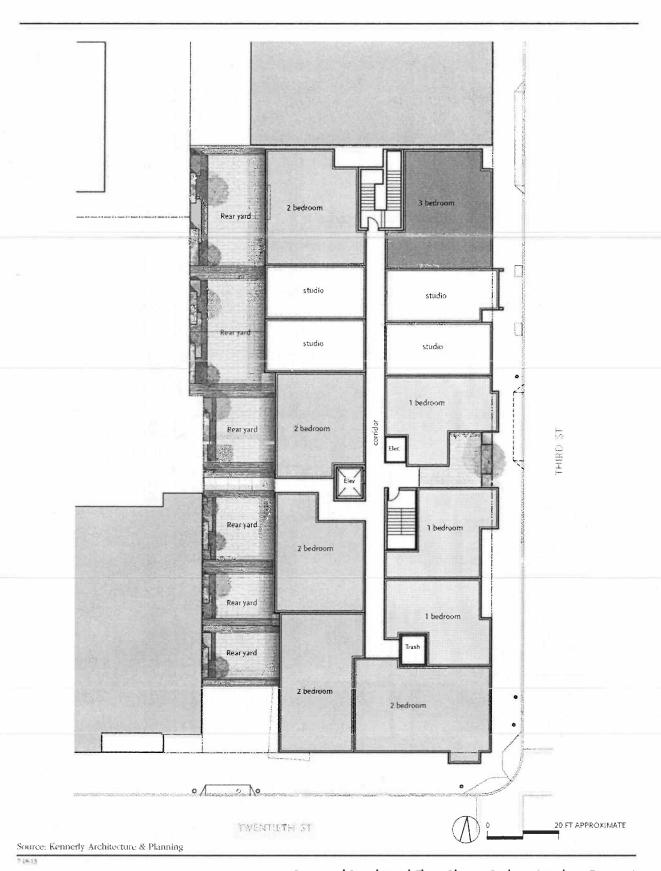
Project Site Location Figure 1



Site Vicinity/Proposed Roof Plan Figure 2



Proposed Ground Floor Plan Figure 3



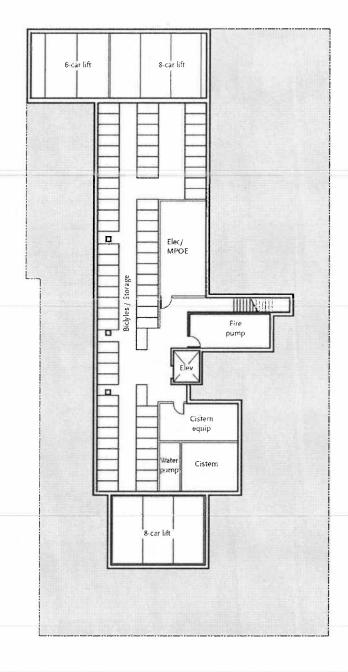
Proposed Residential Floor Plan—Podium Level Figure 4



0 20 FT APPROXIMATE

Source: Kennerly Architecture & Planning

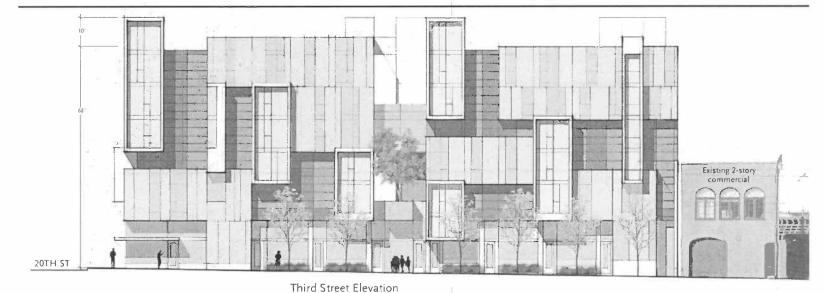
718-13




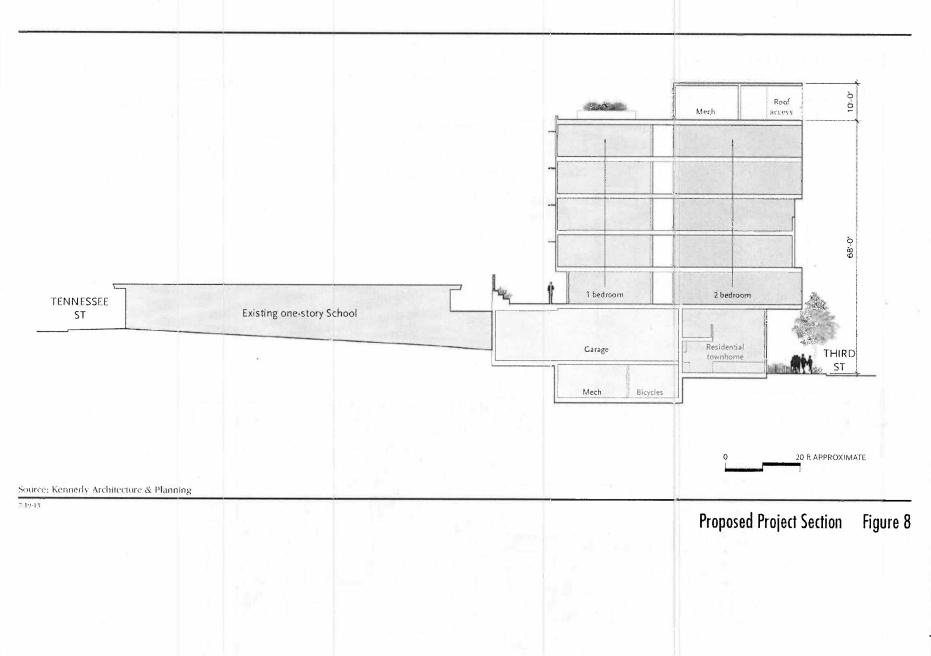


Source: Kennerly Architecture & Planning

\*.[0-13







# **REMARKS:**

California Environmental Quality Act (CEQA) State Guidelines Section 15183 provides an exemption from environmental review for projects that are consistent with the development density established by existing zoning, community plan or general plan policies for which an Environmental Impact Report (EIR) was certified, except as might be necessary to examine whether there are project-specific effects which are peculiar to the project or its site. Section 15183 specifies that examination of environmental effects shall be limited to those effects that: a) are peculiar to the project or parcel on which the project would be located; b) were not analyzed as significant effects in a prior EIR on the zoning action, general plan or community plan with which the project is consistent; c) are potentially significant off-site and cumulative impacts which were not discussed in the underlying EIR; and d) are previously identified in the EIR, but which are determined to have a more severe adverse impact than that discussed in the underlying EIR. Section 15183(c) specifies that if an impact is not peculiar to the parcel or to the proposed project, then an EIR need not be prepared for that project solely on the basis of that impact.

This determination evaluates the potential environmental effects specific to the 2290-2298 Third Street project described above, and incorporates by reference information contained within the Eastern Neighborhoods Rezoning and Area Plans Final EIR (Eastern Neighborhoods EIR) (Case No. 2004.0160E; State Clearinghouse No. 2005032048). Project-specific studies summarized in this determination were prepared for the proposed project at 2290-2298 Third Street to determine if there would be significant impacts attributable to the proposed project. These studies examined the proposed project's potential environmental effects on cultural resources, transportation, noise, air quality, and shadow.

This determination assesses the proposed project's potential to cause environmental impacts and concludes that the proposed project would not result in new, peculiar environmental effects, or effects of greater severity than were already analyzed and disclosed in the Eastern Neighborhoods EIR. This determination does not identify new or additional information that would alter the conclusions of the Eastern Neighborhoods EIR. This determination also identifies mitigation measures contained in the Eastern Neighborhoods EIR that would be applicable to the proposed project at 2290-2298 Third Street. Relevant information pertaining to prior environmental review conducted for the Eastern Neighborhoods is included below, as well as an evaluation of potential environmental effects of the proposed project.

#### BACKGROUND

After several years of analysis, community outreach, and public review, the Eastern Neighborhoods Plan was adopted in December 2008. The Eastern Neighborhoods was adopted in part to support housing development in some areas previously zoned to allow industrial uses, while preserving an adequate supply of space for existing and future production, distribution, and repair (PDR) employment and businesses. The Eastern Neighborhoods also included changes to existing height and bulk districts in some areas, including the project site at 2290-2298 Third Street.

During the Eastern Neighborhoods Plan adoption phase, the Planning Commission held public hearings to consider the various aspects of the proposed area plans, and Planning Code and Zoning Map

amendments. On August 7, 2008, the Planning Commission certified the Eastern Neighborhoods EIR by Motion 17659<sup>1</sup> and adopted the Preferred Project for final recommendation to the Board of Supervisors.<sup>2</sup>

In December 2008, after further public hearings, the Board of Supervisors approved and the Mayor signed the Eastern Neighborhoods rezoning and Planning Code amendments. New zoning districts include districts that would permit PDR uses in combination with commercial uses; districts mixing residential and commercial uses and residential and PDR uses; and new residential-only districts. These districts replaced existing industrial, commercial, residential single-use, and mixed-use districts in the Eastern Neighborhoods Plan area.

The Eastern Neighborhoods Final EIR is a comprehensive programmatic document that presents an analysis of the environmental effects of implementation of the Eastern Neighborhoods Rezoning and Area Plans, as well as the potential impacts under several proposed alternative scenarios. The Eastern Neighborhoods Draft EIR evaluated three rezoning alternatives, two community-proposed alternatives which focused largely on the Mission District, and a "No Project" alternative. The alternative selected, or the Preferred Project, represents a combination of Options B and C. The Planning Commission adopted the Preferred Project after fully considering the environmental effects of the Preferred Project and the various alternative scenarios discussed in the Final EIR.

A major issue in the Eastern Neighborhoods rezoning process was the degree to which existing industrially-zoned land would be rezoned to primarily residential and mixed-use districts, thus reducing the availability of land traditionally used for PDR employment and businesses. Among other topics, the Eastern Neighborhoods EIR assesses the significance of the cumulative land use effects of the rezoning by analyzing its effects on the City's ability to meet its future PDR space needs as well as its ability to meet its housing needs as expressed in the City's General Plan.

As a result of the Eastern Neighborhoods, the project site has been rezoned to Urban Mixed Use (UMU). The proposed project and its relation to PDR land supply and cumulative land use effects are discussed further below, in Land Use. The 2290-2298 Third Street project site, which is located in the Central Waterfront subarea of the Eastern Neighborhoods Plan area, was designated and envisioned as a site with a building up to 68 feet in height and containing a mix of uses.

Individual projects that could occur in the future under the Eastern Neighborhoods Rezoning and Area Plans would undergo project-level environmental evaluation to determine if they would result in further impacts specific to the development proposal, the site, and the time of development and to assess whether additional environmental review would be required. This determination concludes that the proposed residential project at 2290-2298 Third Street is consistent with and was encompassed within the analysis in the Eastern Neighborhoods Final EIR. Further, this determination finds that the Eastern Neighborhoods Final EIR adequately anticipated and described the impacts of the proposed 2290-2298 Third Street project, and identified the mitigation measures applicable to the proposed project. The

Eastern Neighborhoods Rezoning and Area Plans Final Environmental Impact Report, Planning Department Case No. 2004.0160E, certified August 7, 2008. The FEIR is on file for public review at the Planning Department, 1650 Mission Street Suite 400 as part of Case No. 2004.0160E, or at: http://www.sfgov.org/site/planning\_index.asp?id=67762.

San Francisco Planning Commission Motion 17659, August 7, 2008.
<a href="http://www.sfgov.org/site/uploadedfiles/planning/Citywide/Eastern Neighborhoods/Draft Resolution Public%20Parcels FINAL.pdf">http://www.sfgov.org/site/uploadedfiles/planning/Citywide/Eastern Neighborhoods/Draft Resolution Public%20Parcels FINAL.pdf</a>

proposed project is also consistent with the zoning controls for the project site. Therefore, no further CEQA evaluation for the 2290-2298 Third Street project is necessary.

# POTENTIAL ENVIRONMENTAL EFFECTS

The Eastern Neighborhoods Final EIR included analyses of environmental issues including: land use; plans and policies; visual quality and urban design; population, housing, business activity, and employment (growth inducement); transportation; noise; air quality; parks, recreation and open space; shadow; archeological resources; historic architectural resources; hazards; and other issues not addressed in the previously issued initial study for the Eastern Neighborhoods project. The proposed 2290-2298 Third Street project is in conformance with the height, use and density for the project site described in the Eastern Neighborhoods and would represent a small part of the growth that was forecast for the Eastern Neighborhoods. Thus, the project analyzed in the Eastern Neighborhoods EIR considered the incremental impacts of the proposed 2290-2298 Third Street project. As a result, the proposed project would not result in any new or substantially more severe impacts than were identified in the Eastern Neighborhoods EIR. The following discussion demonstrates that the 2290-2298 Third Street project would not result in peculiar significant impacts beyond those analyzed and disclosed in the Eastern Neighborhoods, including project-specific impacts related to land use and planning, archeological resources, historic architectural resources, transportation and circulation, and noise, air quality, shadow, and hazardous materials,.

# **Land Use**

The Eastern Neighborhoods Rezoning and Area Plans re-zoned much of the city's industrially-zoned land in the Mission, Central Waterfront, East South of Market and Showplace Square/Potrero Hill neighborhoods. The four main goals that guided the Eastern Neighborhood planning process were to reflect local values, increase housing, maintain some industrial land supply, and to improve the quality of all existing areas with future development. The re-zoning applied new residential and mixed-used zoning districts to parts of the Eastern Neighborhoods currently zoned for industrial, warehousing, and commercial service use.

# Project Impact

The proposed project would intensify uses in the project vicinity by constructing a new residential mixed use building on the project site, which would consist of an approximately 68-foot tall, 59,682-sf mixed-use residential building containing 71 residential units, 1,783 sf of ground-floor retail space, 30-48 off-street parking spaces, and 71 bicycle parking spaces. However, the new land use would not have an effect on the character of the vicinity beyond what was identified in the Eastern Neighborhoods Final EIR. The proposed building is consistent with the height and bulk controls and the proposed uses are permitted within the Urban Mixed Use (UMU) District zoning controls. Further, the project is proposed on an in-fill site, and would not substantially impact the existing character of the vicinity and would not physically divide an established community.

In addition, the proposed project is consistent with the Eastern Neighborhoods rezoning and satisfies the requirements of the General Plan and the Planning Code. Therefore, the project is eligible for a Community Plan exemption.

### Cumulative Impact

The Eastern Neighborhoods EIR identified a significant and unavoidable land use impact due to the cumulative loss of PDR under Option C. Option C, which would result in less PDR-only land than Options A or B and would rezone more existing PDR land and displace more existing PDR uses than the other two options, would result in a clear mismatch between the supply of and demand for PDR land and building space, with neither adequate land nor adequate building space available as a result of substantial changes in land use controls on Port land. The Eastern Neighborhoods EIR analysis also determined that a No-Project scenario would result in an unavoidable significant impact on the cumulative supply of land for PDR uses. The project site is located in an area formerly zoned for industrial use. The rezoning of the project site to UMU was part of the cumulative land use impact identified in the Eastern Neighborhoods EIR. Various businesses have occupied the site since it was constructed: saloon, restaurant, retail, and bank. None of these businesses are PDR uses as identified in Appendix D to Planning Commission Resolution 16727.3. Since there are no PDR uses on the project site and the lot is only 14,050 sf, the proposed project impact on cumulative land use would not be considerable; therefore, would not contribute to adverse impact to cumulative supply of land for PDR uses.

For the above reasons, the proposed project would not result in peculiar impacts that were not identified in the Eastern Neighborhoods EIR related to land use and planning.

# **Cultural Resources**

# **Archeological Resources**

Potential archeological impacts were identified in the Eastern Neighborhoods Rezoning and Area Plans Final EIR. *Mitigation Measure J-2: Properties with No Previous Studies* applies to properties within the project area for which no archeological assessment report has been prepared or for which the archeological documentation is incomplete or inadequate to serve as an evaluation of potential effects on archeological resources under CEQA. The project site is located within the *Properties with No Previous Studies* mitigation zone and would require preliminary archeological sensitivity review from the Planning Department to determine if an Archeological Sensitivity Study, to be prepared by an archeological consultant with expertise in California prehistoric and urban historical archeology, would be required.

# Project Impact

The project site has a shallow, two-to-three-foot deep layer of soil underlain by bedrock making it unlikely that archeological resources are present.<sup>4</sup> The site's original topsoil and geologic material to a depth of 45 feet was removed with the City's lowering of the project block in 1900. Based on the results of the preliminary sensitivity review, there are no known pre-historic or historic archeological resources on

Appendix D to Resolution 16727, Establishing Policies and Procedures for Development Proposals in Sections of the SoMa, Mission, and Showplace Square; February 12, 2004. Available for review at the Planning Department, 1650 Mission Street, Suite 400, in Case File No. 2004.0160E.

Earth Mechanics Consulting Engineers, *Geotechnical Investigation for the 2290 Third Street Project, San Francisco California*, December 3, 2004. This document is available for public review at the Planning Department, 1650 Mission Street, Suite 400, San Francisco, as part of File No. 2005.0408E.

or near the project site.<sup>5</sup> Therefore, the Eastern Neighborhoods *Mitigation Measure J-2* would not need further implementation.

#### Cumulative Impact

The Eastern Neighborhoods EIR did not identify a significant and unavoidable cumulative archeological resource impact. Any development anticipated under the Eastern Neighborhoods rezoning effort would be subject to Archeological Mitigation Measure J-1 or J-2, and its impacts would be reduced to a less-than-significant level. Therefore, there would be no significant cumulative impact to archeological resources.

#### **Historic Architectural Resources**

#### Project Impact

The subject property and existing building onsite was surveyed in 2001 by the City of San Francisco Planning Department as part of the Central Waterfront Cultural Resources Survey and assigned a National Register Status Code of "4D2," or "may become eligible for the National Register as a contributor to a district." The findings of the survey were endorsed by the Planning Commission on June 13, 2002 by Motion No. 16431. In 2007, the existing building was reevaluated to comply with revision to the status codes made by the California Office of Historic Preservation. In the reevaluation, the subject building was assigned a new California Historical Resource Status Code of "5B," or "locally significant both individually and as a contributor to a district that is locally listed, designated, determined eligible or appears eligible through survey evaluation." The subject property is not included on the National or California Registers; however, based upon the previous survey findings, the property is presumed to be a historical resource for the purposes of CEQA review by the Planning Department.6

Based on the criteria and previous survey findings, Planning Department staff believes that the existing building is eligible for local designation individually and as a contributor to the documented Central Waterfront Historic District for its associated with events that have made a significant contribution to the broad patterns of San Francisco's history. Because both the 2002 Central Waterfront Survey and 2008 Central Waterfront Survey update were endorsed by the Planning Commission, Department guidelines consider them to be adopted local registers under CEQA, meeting the requirements of Public Resources Code Section 5024.1(g).

The Central Waterfront Historic District contains a significant concentration of mixed-use industrial properties, associated residential and commercial properties, and civic infrastructure oriented to water, railroad, and road transportation. The district was the epicenter of major industrial production beginning in the late 1850s, and continuing through the end of World War II. During the World Wars, the Central Waterfront was a centerpiece of the single-largest shipbuilding region in the Western United States, employing up to 18,500 workers at the height of World War II. The district also includes one of the only surviving groupings of workers' housing located adjacent to industrial sites in the City of San Francisco:

SAN FRANCISCO
PLANNING DEPARTMENT

Debra Dwyer and Randall Dean, Planners, Major Environmental Analysis, San Francisco Planning Department, Memo to Sarah Jones, June 29, 2007, Subject: Archeological sensitivity – 2005.0408E.

Memorandum from Pilar La Valley, Preservation Technical Specialist, to Carol Roos, Planner, Major Environmental Analysis, October 16, 2008. This document is available for public review at the San Francisco Planning Department, 1650 Mission Street, Suite 400, as part of Case No. 2005.0408E.

the Dogpatch neighborhood. As the only banking institution within walking distance of workers of the San Francisco Yard and other neighborhood industries, the subject property is significantly associated with industrial development in the Central Waterfront area of San Francisco, and with the overall labor history of the city. As such, the building appears eligible for local designation.

As discussed in the Eastern Neighborhoods Area Plans EIR, "[Central Waterfront] rezoning proposals expand residential-permitting zoning along Minnesota, Tennessee, Third and Illinois streets between Mariposa and 25th streets, as well as along 280 between Mariposa and 20th. The vast majority of this land is currently zoned Heavy Industrial (M-2). The rezoning proposals would expand residential-permitting zoning to 43 parcels containing known or potential historical resources, including 34 structures that are known historical resources." Adoption of the Eastern Neighborhoods rezoning proposals resulted in the zoning reclassification of the subject property from M-2 to UMU. The project site was identified in the Eastern Neighborhoods EIR as a potential historical resource in the Central Waterfront Historic District. The Eastern neighborhoods Rezoning Plan height limit increases for the Central Waterfront area were proposed along Third and Illinois streets, and in the southern portion of the plan area, between 22nd and 25th streets. The rezoning increased the height limits 15 feet or more for 53 known or potential historical resources in the Central Waterfront, which includes the 2290-2298 Third Street project site.

An analysis of the potential for the Eastern Neighborhoods rezoning to result in potential adverse environmental effects on known and potential resources, indicated height changes would affect properties generally along Third Street as well as the blocks east of Iowa Street south of 23rd Street. Other areas indicated that could be affected by rezoning due to changes in permitted land uses or intensification of use are generally in the area between Mariposa, Indiana, Illinois and 22nd Streets as well as on Pier 70. Figure 36 on page 472 and Table 59 on page 474 of the Eastern Neighborhoods EIR, identifies the 2290-2298 Third Street project site, along with surrounding known and potential historic resources, as having the potential to be impacted as a result of the rezoning.

As the demolition of a historical resource generally cannot be fully mitigated to a less-than-significant level, the impact of demolition of buildings that are identified as historical resources would be considered a significant and unavoidable impact of the proposed Eastern Neighborhoods Rezoning Plans project, because such demolition could be anticipated to occur as a result of development secondary to project implementation. Mitigation identified in Chapter V, Mitigation Measures, of the Eastern Neighborhoods EIR could in some cases reduce the nature of the impact, but it is assumed that demolition of historical resources could not be mitigated to a less-than-significant level.

The existing bank building on the project site has been identified as a contributor to a potential historic district (Central Waterfront Historic District), which was completed prior to the adoption of the Eastern Neighborhoods Rezoning Plan Area. While the immediate building context in the immediate project vicinity has a mixed visual character and variety of building heights, the proposed project is located within the boundary of a potential historic district. Since the completion of the Central Waterfront Survey, the area surrounding the subject property has undergone some redevelopment, however, the site and the identified potential historic district still convey their contextual significance.

The existing building on the project site was identified as a potential historic resource in the Eastern Neighborhoods Plan EIR. The EIR identified an unavoidable significant historical resource impact due to the potential loss of CEQA-defined historical resources. Future development projects that would be facilitated by the proposed changes to use districts and height limits in the Eastern Neighborhoods have

the potential to cause substantial adverse changes in either (a) the significance of one or more of the historical resources identified in this analysis, or (b) the significance of one or more of the historic districts in which some of these resources are located. As noted above, substantial adverse changes that may occur include demolition, destruction, relocation or alteration of one or more resources, such that the historical significance or resource and/or the historic district in which it is located is "materially impaired." Such an adverse change to a CEQA-defined historical resource would constitute a significant impact. Under the Eastern Neighborhoods Final EIR it was assumed that demolition of a historical resource could not be mitigated to a less-than-significant level and a Statement of Overriding Considerations related to the significant and unavoidable historical resources impacts was adopted as part of the EIR Certification and project approval on January 19, 2009.

The Statement of Overriding Considerations concluded, "As the demolition of a historical resource generally cannot be fully mitigated to a less-than-significant level, the impact of demolition of buildings that are identified as historical resources would be considered a significant and unavoidable impact of the proposed Eastern Neighborhoods Rezoning and Area Plans project, because such demolition could be anticipated to occur as a result of development secondary to project (Eastern Neighborhoods Rezoning Area Plan) implementation. Mitigation identified in Chapter V, Mitigation Measures (in the Eastern Neighborhoods Final EIR), could in some cases reduce the nature of the impact, but it is assumed that demolition of historical resources could not be mitigated to a less-than-significant level."

"Demolition of individual structures secondary to project (Eastern Neighborhoods Rezoning Area Plan) implementation would not necessarily result in a significant adverse effect on a historic district within which buildings are located. However, for purposes of a conservative assessment, it is presumed that the demolition of one or more contributing resources to any of the existing or potential historic districts identified in the Eastern Neighborhoods Final EIR would constitute a significant impact that could not be mitigated to a less-than-significant level."

As to the effects of the proposed new structure, given the surrounding context, the proposed massing is generally appropriate. Although the overall design of the new buildings lack references to either the industrial character of the potential historic district or to design elements from historic buildings within the district, it does not appear that the proposed project would result in a significant adverse impact to off-site historic resources due to its physical and visual separation from other contributing resources within the potential district. The loss of a single contributing building to the potential historic district would represent a relatively small effect, in terms of the overall number of potential district contributors in the project vicinity. However, the effect on the potential district of demolition of a single contributing resource, not identified as important enough to be individually eligible for the California Register, would not be of a sufficient degree to disqualify the Central Waterfront Historic District, or any sub-area project site vicinity, from consideration for listing as a National or California Register-eligible historic district.

The proposed demolition of the commercial bank building and construction of the proposed building would contribute to the significant historical resource impact identified in the Eastern Neighborhoods EIR. However, the California Environmental Quality Act (CEQA) State Guidelines Section 15183 provides an exemption from environmental review for projects that are consistent with the development density established by existing zoning, community plan or general plan policies for which an Environmental Impact Report (EIR) was certified, except as might be necessary to examine whether there are project-specific effects which are peculiar to the project or its site. Since the proposed demolition and construction would not result in any new significant or peculiar historical resource effects on the

environment not previously identified in the Final EIR for the Eastern Neighborhoods Rezoning and Area Plans, the environmental impacts of the project would not be substantially greater than described in the Eastern Neighborhoods Final EIR.

Eastern Neighborhoods Final EIR Mitigation Measure K-1: Interim Procedures for Permit Review in the Eastern Neighborhoods Plan Area is not relevant to the project since the Central Waterfront Historical Resource Survey was completed prior to the adoption of the Eastern Neighborhoods Plan Area.

Mitigation Measures K-2 and K-3 are not relevant to the 2290-2298 Third Street project since the project site is not located in either the South End Historic District (East SoMa) or Dogpatch Historic District (Central Waterfront).

In light of the above historical resources discussion, the proposed demolition of the existing commercial building on the project site would contribute to the significant historical resource impact identified in the Eastern Neighborhoods, but its contribution would not be considered a new significant impact beyond that identified in the Eastern Neighborhoods Plan EIR.

### Cumulative Impact

Similarly, the proposed project's contribution to the cumulative historical resources impact identified in the Eastern Neighborhoods EIR would not be peculiar to the proposed project.

# **Transportation**

A transportation analysis was conducted for the proposed project by an independent consultant; its findings are incorporated below.<sup>7</sup>

Trip generation of the proposed project was calculated using information in the 2002 Transportation Impacts Analysis Guidelines for Environmental Review (SF Guidelines) developed by the San Francisco Planning Department. The proposed project would generate up to 872 person trips (inbound and outbound) on a weekday daily basis, and up to 129 person trips during the weekday p.m. peak hour, consisting of 68 vehicle trips, 34 transit trips, 9 walk trips and 3 by other modes.

#### Traffic Impacts

The estimated 68 new p.m. peak hour vehicle trips (43 inbound and 25 outbound) would travel through the intersections surrounding the project block. Intersection operating conditions are characterized by the concept of Level of Service (LOS), which ranges from A to F and provides a description of an intersection's performance based on traffic volumes, intersection capacity, and vehicle delays. LOS A represents free flow conditions, with little or no delay, while LOS F represents congested conditions, with

LCW Consulting, 2290 Third Street Transportation Impact Study, Final, July 2013. This document is available for public review at the San Francisco Planning Department, 1650 Mission Street, Suite 400, as part of Case No. 2005.0408E.
The transportation analysis considered a slightly larger project than the currently proposed project; therefore, the effects of the analyzed project would be somewhat greater than those of the proposed project, and the analysis presented here is likewise conservative.

extremely long delays; LOS D (moderately high delays) is considered the lowest acceptable level in San Francisco.

Table 1 on the following page presents the Existing plus Project intersection levels of service for the weekday p.m. peak hour. As shown on Table 1, the addition of project-generated traffic would result in small increases in the average delay per vehicle at the study intersections. The eastbound approach at the unsignalized intersection of Mariposa/I-280 Southbound On-ramp would continue to operate at LOS F. As for Existing conditions, peak hour signal warrants would be met at this intersection for Existing plus Project conditions. All other study intersections would continue to operate at acceptable levels (LOS D or better). Given that the proposed project would add approximately 68 new p.m. peak hour vehicle trips to surrounding intersections, it is not anticipated to substantially increase traffic volumes at these or other nearby intersections, nor substantially increases average delay that would cause these intersections to deteriorate to unacceptable levels of service.

Table 1 Intersection Level of Service Existing plus Project Conditions Weekday PM Peak Hour								
Intersection	Existing		Existing plus Project					
	Delay <sup>1</sup>	LOS <sup>2</sup>	Delay	LOS				
1. Third Street/Mariposa Street	24.2	С	24.4	С				
2. Third Street/19th Street	10.7	В	10.8	В				
3. Third Street/20th Street	21.1	С	21.2	С				
4. Third Street/22nd Street	12.7	В	12.7	В				
5. Tennessee Street/19th Street <sup>2</sup>	7.3 (nb, sb)	Α	7.4 (nb, sb)	Α				
6. Tennessee Street/20th Street <sup>2</sup>	7.4 (sb, eb, wb)	A	7.6 (sb, wb)	Α				
7. Mariposa/I-280 NB Off-Ramp	37.1	D	37.8	D				
8. Mariposa/I-280 SB On-Ramp <sup>3</sup>	>50 (eb)	F	>50 (eb)	F				

#### Notes:

- 1. Delay presented in seconds per vehicle.
- 2. Intersections operating at LOS E or LOS F highlighted in **bold**.
- 3. For intersections that are all-way or two-way stop sign controlled, the delay and LOS is presented for the worst approach, indicated in parentheses ( ). nb = northbound, sb = southbound, eb = eastbound, wb = westbound. In some instances, multiple approaches operate with the same level of delay, and therefore multiple approaches indicated in the parentheses.
- 4. Intersection two-way stop sign controlled, with only the eastbound approach subject to the stop sign control. Delay and LOS presented for the eastbound approach.

Source: LCW Consulting, July 12, 2013.

At the study intersection of Mariposa/I-280 Southbound on-ramp, the proposed project would add a total of five vehicles during the p.m. peak hour to the eastbound movement that would operate at LOS F under Existing plus Project conditions. The five vehicles the proposed project would add to the eastbound right lane onto I-280 represents 0.8 percent of the total p.m. peak hour eastbound right-turn volume of 663 vehicles under Existing plus Project conditions (because an exclusive right-turn lane onto I-280 is provided and because the proposed project would add vehicles only to the eastbound right

movement, the critical movement contribution was calculated based on the right-turn movement). The project contribution to this movement that operates poorly (i.e., at LOS F) would be minimal, and therefore the project's contribution to the existing LOS F conditions would not be considered significant. The proposed project impacts on traffic operations would therefore, be less than significant. As previously stated, as part of the Mission Bay Redevelopment Plan, this intersection will be signalized, and, along with the intersection of Mariposa/I-280 Northbound off-ramp, reconfigured.

The access gate for the project off-street garage on 20th Street would be recessed about 20 feet from the building edge, which would allow for off-street queuing of one vehicle while waiting for the gate to open. Due to the limited number of parking spaces within the garage (i.e., between 30 and 48 parking spaces), and because the garage would serve long-term parking demand which does not result in high volume of inbound and outbound vehicle trips, it is not anticipated that there would be any queue spillback from the parking garage onto 20th Street, and therefore the proposed project would not result in substantial conflicts between project-generated vehicles destined to the parking garage and traffic on 20th Street. Also see Parking Impacts, below, regarding parking garage operations.

# Traffic Impacts – Cumulative Conditions

Table 2 presents the 2035 Cumulative intersection operating conditions for the weekday p.m. peak hour. Under 2035 Cumulative conditions, vehicle delays would increase at the study intersections over Existing conditions. With the improvements required as part of the Mission Bay Redevelopment project, all study intersections would operate at LOS D or better under 2035 Cumulative conditions, with the exception of the intersection of Third/20th Streets, which would operate at LOS F conditions during the PM peak hour.

Table 2 Intersection Level of Service 2035 Cumulative Conditions – Weekday PM Peak Hour							
Intersection	Existing	Existing plus Project	2035 Cumulative				
	Delay/LOS <sup>1,2</sup>	Delay/LOS	Delay/LOS				
1. Third Street/Mariposa Street <sup>3</sup>	24.2/C	24.4/C	49.7/D				
2. Third Street/19th Street	10.7/B	10.8/B	29.7/C				
3. Third Street/20th Street	21.1/C	21.2/C	>80/F				
4. Third Street/22nd Street	12.7/B	12.7/B	35.8/D				
5. Tennessee Street/19th Street <sup>4</sup>	7.3 (nb, sb)/A	7.4 (nb, sb)/A	8.7 (nb)/A				
6. Tennessee Street/20th Street <sup>4</sup>	7.4 (sb, eb, wb)/A	7.6 (sb, wb)/A	10.2 (wb)/B				
7. Mariposa/I-280 NB Off-Ramp <sup>5</sup>	37.1/D	37.8/D	49.2/D				
8. Mariposa/I-280 SB On-Ramp <sup>5</sup>	>50 (eb)/F	>50 (eb)/F	16.3/B				

#### Notes:

- 1. Delay presented in seconds per vehicle.
- 2. Intersections operating at LOS E or LOS F highlighted in bold.
- 3. Mission Bay Redevelopment Plan calls for configuration of signal and additional roadway capacity. The recently-approved UCSF Medical Center at Mission Bay calls for additional increase in roadway capacity.
- 4. Intersections 4-way STOP-controlled. Delay and LOS presented for worst approach, indicated in ( ). wb = westbound, sb = southbound, nb = northbound.
- 5. Mission Bay Redevelopment Plan calls for new signal at southbound on-ramp, group control of signals, and additional roadway capacity.

Source: LCW Consulting, July 12, 2013.

To assess the effect of the new vehicle-trips generated by the proposed project on the intersection of Third/20th Streets, the contribution to the 2035 Cumulative traffic volumes was determined for the weekday p.m. peak hour conditions (see Appendix D). At the intersection of Third/20th Streets, the proposed project would add 52 vehicle trips during the p.m. peak hour. At this intersection, the northbound through/right critical movement is projected to operate at LOS F. The project would not add any vehicle trips to the northbound through/right movement, and therefore the project contribution to this poorly-operating critical movement would not be cumulatively considerable. Therefore, the proposed project contribution to the overall intersection LOS F conditions would not be considered significant cumulative impacts.

Overall, under 2035 Cumulative conditions, the traffic associated with the proposed project would not represent a considerable contribution to the 2035 Cumulative conditions at the study intersection of Third/20th Streets that would operate at LOS F conditions. Therefore, the proposed project would not result in significant traffic impacts at this intersection, and project impacts on 2035 Cumulative traffic operations would be less than significant.

# **Transit Impacts**

As indicated above, the proposed project is estimated to add about 34 transit trips during the p.m. peak hour. The project site is served by several local and regional transit lines including Muni lines K-T

Ingleside-Third, 22 Fillmore, and 48 Quintara. The Muni lines in the vicinity of the project site operate at less than capacity during the weekday p.m. peak hour, and the addition of the 39 new transit trips would not substantially affect transit conditions.

The Eastern Neighborhoods Final EIR identified significant and unavoidable cumulative impacts relating to increases in transit ridership due to the change from 2025 No-Project operating conditions for Muni lines 9, 10, 12, 14, 14L, 22, 27, 47, 49 and 67 under all Eastern Neighborhoods rezoning options. Mitigation measures proposed to address these impacts related to pursuing enhanced transit funding; conducting transit corridor and service improvements; and increasing transit accessibility, service information and storage/maintenance capabilities for Muni lines in Eastern Neighborhoods. Even with mitigation, however, cumulative impacts on the above transit lines were found to be significant and unavoidable and a Statement of Overriding Considerations with findings was adopted as part of the Eastern Neighborhoods Rezoning and Area Plans approval on January 19, 2009. The proposed project would not conflict with the implementation of these mitigation measures, and it is likely the significant and unavoidable cumulative transit conditions would occur with or without the proposed project. The proposed project's contribution of about 34 p.m. peak hour transit trips would not be a substantial proportion of the overall transit volume generated by Eastern Neighborhood projects, should the project be approved. As a result, the proposed project would have a less-than-significant contribution to the significant and unavoidable transit impact under 2025 Cumulative conditions identified in the Eastern Neighborhoods EIR. The proposed project's minimal increase of transit trips under cumulative conditions would not result in a significant impact.

On 20th Street, the proposed project would not affect the existing bus stop at the approach to Tennessee Street or existing bus layover, which extends the length of 20th Street between Third Street and Tennessee Street. The existing layover is approximately 180 feet in length (the entire length of 20th Street between Third and Tennessee streets), and accommodates up to three 22 Fillmore buses. With implementation of SFMTA's Transit Effectiveness Project changes, the 22 Fillmore line would be rerouted and would no longer travel on 20th Street. However, as part of the TEP, the 33 Stanyan would also be rerouted to cover the Potrero Hill segment of the 22 Fillmore, and would utilize the existing layover bus zone on 20th Street. The headways between buses on the 33 Stanyan would not change from existing conditions (15-minutes during the daytime peaks), and would be greater (i.e., longer) than existing headways between buses on the 22 Fillmore route (between eight and nine minutes during the daytime peaks), and, based on SFMTA review of this project, it is anticipated that the 33-Stanyan layover needs may be met within a shorter layover zone. The project sponsor worked with SFMTA with respect to the design of the project driveway on 20th Street, and SFMTA indicated that the project driveway would not conflict with bus operations.

Two improvement measures (Improvement Measure 1: Timing of Proposed On-Street Commercial Loading Spaces and Improvement Measure 2: Installation of Eyebolts) would reduce the potential for conflicts between project-generated vehicular travel and demand and transit operations on Third and 20th streets. Improvement Measure 1 would require the project sponsor to apply for proposed conversion of the parking spaces on the south side of 20th Street to commercial vehicle loading/unloading spaces at the start of project construction to ensure that SFMTA's approval and legislation phase is completed and new curb regulations implemented prior to the proposed project's becoming operational. Improvement

See <a href="http://www.sfmta.com/cms/mtep/tepover.htm">http://www.sfmta.com/cms/mtep/tepover.htm</a>. Accessed June 9, 2013.

Measure 2 would require the project sponsor to meet with and review with SFMTA the potential need to install eyebolts in the new residential building to support Muni's overhead wire system on Third Street and/or 20th Street. Improvement Measures 1 and 2 would not result in new secondary environmental impacts on the transportation network.

Because the proposed project would not substantially affect the capacity utilization of the local and regional transit lines, and would not affect the operations of the adjacent and nearby Muni bus and rail lines, transit impacts of the proposed project would be less than significant.

### **Pedestrian Impacts**

Pedestrian trips generated by the proposed project would include walk trips to and from the residential and retail uses, plus walk trips to and from the bus and light rail stops. Overall, the proposed project would add about 46 pedestrian trips to the surrounding streets (this includes 34 transit trips and 12 walk or "other" trips) during the weekday p.m. peak hour. These new pedestrian trips could be accommodated on the existing sidewalks and crosswalks adjacent to the project site and would not substantially affect the current pedestrian conditions along Third Street (with 9-foot wide sidewalks) or 20th Street (with 12-foot wide sidewalks). As p.m. peak period pedestrian activity on both streets was observed to be relatively low, pedestrian conditions with the addition of the 46 project-generated pedestrian trips during the PM peak hour would continue to remain acceptable.

On Third Street, the proposed project would recess the building five feet to provide wider sidewalks and planted areas adjacent to the project site. Reconstruction of sidewalks would be made in accordance with the ADA specifications for curb ramps at street corners.

Overall, while the addition of the project-generated pedestrian trips would incrementally increase pedestrian volumes on Third Street and on 20th Street, the additional trips would not substantially affect pedestrian flows; therefore, the proposed project impacts on pedestrians would be less than significant.

# **Bicycle Impacts**

It is anticipated that a portion of the three "other" trips generated by the proposed project would be bicycle trips, which could be accommodated on streets around the project site. Neither Third Street nor 20th Street are designated bicycle routes (the nearest routes being Illinois and Indiana Streets in the north/south direction), and during field observations in July/August 2012 and May 2013, few bicyclists were observed riding on 20th Street. Therefore, the proposed project's about 68 vehicle trips into and out of the project garage on 20th Street during the PM peak hour are not anticipated to result in substantial vehicle-bicycle conflicts.

The proposed project would be required to provide 31 Class 1 bicycle parking spaces (see Section 155.5 of the Planning Code) for the 71 residential units. No bicycle parking spaces would be required for the retail use, because less than 25,000 square feet of retail uses would be provided and because no parking spaces would be provided for the retail uses. Because the primary use of the proposed project would be residential, shower and locker facilities are not required to be provided. The proposed project would provide a total of 71 Class 1 bicycle parking spaces for the residential uses, and would, therefore, meet the Planning Code requirement.

Improvement Measure 3: Installation of Bicycle Racks on the Adjacent Sidewalk would install bicycle racks on the sidewalks adjacent to the project site to accommodate retail visitors and employees arriving by bicycle. Implementation of Improvement Measure 4 would not result in new secondary impacts on the transportation network.

The proposed project would not conflict with adopted policies regarding bicycle facilities, or decrease the performance or safety of bicycle facilities, and therefore, bicycle impacts of the proposed project would be less than significant.

### Loading

Planning Code Section 152.1 does not require off-street loading for residential development less than 100,000 square feet or for retail uses less than 10,000 square feet, such as the proposed project. The proposed project would not include an off-street loading space; however, the garage entry has been designed to accommodate a 20-foot van/service vehicle.

In addition, the project sponsor would request that a commercial loading zone approximately 60 feet in length be designated on the south side of 20th Street directly east of Tennessee Street. The proposed 60-foot commercial loading zone would displace three unrestricted on-street parking spaces, and would accommodate up to three small vans, or one to two trucks, depending on truck type and length. The project sponsor would apply through SFMTA's Parking and Traffic Color Curb Program for the proposed conversion from unrestricted parking to a commercial loading zone on 20th Street, between Third and Tennessee Streets. If SFMTA staff recommends the request for implementation, the proposed changes in curb regulation would be reviewed at a public hearing through the SFMTA.

The new residential and retail uses would generate two to three truck freight and service vehicle trips per day, which would result in a demand for less than one loading space during the peak hour and average hour of loading activities. The loading demand could be accommodated within the proposed on-street commercial loading space. In addition, some loading trips could be accommodated within the parking garage, which would accommodate a 20-foot service van. Additionally, vehicles performing move in/move out activities would be able to obtain temporary parking permits for loading and unloading operations on Third and 20th Streets.

As indicated above, as part of the proposed project, the project sponsor would apply to SFMTA to convert a 60-foot-long segment of the south curb of 20th Street between Third and Tennessee Streets to a commercial loading zone. If approved, the on-street space would be able to accommodate project-generated loading demand not accommodated within the on-site loading spaces (e.g., Federal Express and UPS deliveries, and trucks longer than 20 feet). The on-street loading zone, if approved, would reduce the potential of delivery vehicle stops double parking on Third Street or illegally parking within the Muni bus layover on 20th Street. The proposed commercial loading zone would displace three unrestricted parking spaces on 20th Street, if approved.

Residential move-in and move-out activities would occur from the south curb on 20th Street (across the street from the project site) and carted to the residential elevators through the entry lobby or garage. Parking within the bus layover zone would impact Muni operations, and is not permitted. The project sponsor has indicated that move-in and move-out operations, as well as larger deliveries, would be scheduled and coordinated through building management. Residents would be instructed to conduct

move-in and move-outs using trucks 30-feet long or smaller. Curb parking on 20th Street would need to be reserved through SFMTA.

Trash and recycling rooms would be provided within the garage at the ground floor level. For the residential trash/recycling pickup, trash containers would be transported by the building staff from the trash rooms to the 20th Street curb at the time of trash pickup and returned following pick-up, or Recology personnel would access the trash rooms to retrieve the trash containers. For the commercial uses, each tenant would be required to provide adequate trash storage within the leased space, and trash collection would be arranged independently by each tenant. Trash would be carted to the curb by tenants of the commercial spaces, or Recology personnel would access the trash rooms to retrieve the trash containers. Building management would coordinate with the appropriate disposal and recycling company regarding the specific locations of garbage containers.

Because the proposed project loading demand would be minimal and would be accommodated within the proposed on-street commercial loading zone on 20th Street and the off-street garage loading space, loading impacts would be less than significant. If SFMTA does not approve the proposed loading zone, the loading impact would not be significant since the loading demand is minimal for the proposed project.

Two improvement measures (Improvement Measure 1: Timing of Proposed On-Street Commercial Loading Spaces, identified above, and Improvement Measure 4: Coordination of Move-In/Move-Out Activities and Large Deliveries, which would require move-in, move-out, and larger deliveries to be scheduled and coordinated through building management) would facilitate further accommodation of the proposed project loading demand. Improvement Measures 1 and 4 would not result in new secondary impacts on the transportation network. Implementation of Improvement Measures 1 and/or 4 would not result in new secondary impacts on the transportation network

### **Parking**

The absence of a ready supply of parking spaces, combined with available alternatives to auto travel (e.g., transit service, taxis, bicycles or travel by foot) and a relatively dense pattern of urban development, induces many drivers to seek and find alternative parking facilities, shift to other modes of travel, or change their overall travel habits. Any such resulting shifts to transit service or other modes (walking and biking), would be in keeping with the City's "Transit First" policy and numerous San Francisco General Plan Polices, including those in the Transportation Element. The City's Transit First Policy, established in the City's Charter Article 8A, Section 8A.115, provides that "parking policies for areas well served by public transit shall be designed to encourage travel by public transportation and alternative transportation."

The transportation analysis accounts for potential secondary effects, such as cars circling and looking for a parking space in areas of limited parking supply, by assuming that all drivers would attempt to find parking at or near the project site and then seek parking farther away if convenient parking is unavailable. The secondary effects of drivers searching for parking is typically offset by a reduction in vehicle trips due to others who are aware of constrained parking conditions in a given area, and thus choose to reach their destination by other modes (i.e. walking, biking, transit, taxi). If this occurs, any secondary environmental impacts that may result from a shortfall in parking in the vicinity of the proposed project would be minor, and the traffic assignments used in the transportation analysis, as well

as in the associated air quality, noise and pedestrian safety analyses, would reasonably address potential secondary effects.

The parking demand for the new uses associated with the proposed project was determined based on the methodology presented in the *Transportation Guidelines*. On an average weekday, the demand for parking would be 89 spaces. The proposed project would provide 30-48 off-street spaces. Thus, as proposed, the project would have an unmet parking demand of 41-59 spaces. While the proposed off-street parking spaces would be less than the anticipated parking demand, the resulting parking deficit of 41-59 spaces would not result in a significant impact in this case. At this location, the unmet parking demand could be accommodated within existing on-street and off-street parking spaces within a reasonable distance of the project vicinity. Additionally, the project site is well served by public transit and bicycle facilities. Therefore, any unmet parking demand associated with the project would not materially affect the overall parking conditions in the project vicinity such that hazardous conditions or significant delays are created.

Further, the project site is located in an Urban Mixed-Use (UMU) district where under Section 151 of the *Planning Code*, the proposed project would not be required to provide any off-street parking spaces.

It should be noted that the Planning Commission has the discretion to adjust the number of on-site parking spaces included in the proposed project, typically at the time that the project entitlements are sought. In many cases the Planning Commission does not support the parking ratio proposed by the project sponsor and the ratio is substantially reduced. In some cases, particularly when the proposed project is in a transit rich area, the Planning Commission does not support the provision of any off-street parking spaces.

This is, in part, owing to the fact that the parking spaces are not 'bundled' with the residential units. In other words, residents would have the option to rent or purchase a parking space, but one would not be automatically provided with the residential unit. Therefore, the provision of off-street parking is not a requirement for the development of the residential project, and the residential use of the proposed project would not be constrained by a lack of parking.

Here, if no off-street parking spaces were provided, the proposed project would have an unmet demand of 89 spaces. As mentioned above, the unmet parking demand of 41-59 spaces could be accommodated by existing facilities, as could the unmet demand of 89 spaces that could occur if no off-street parking is approved by the Planning Commission. Given that the unmet demand could be met by existing facilities and given that the proposed project site is well-served by transit and bicycle facilities, a reduction in the number of off-street parking spaces associated with the proposed project, even if no off-street spaces are provided, would not result in significant delays or hazardous conditions.

In summary, the proposed project would not result in a substantial parking deficit with or without the off-street parking currently proposed that would create hazardous conditions or significant delays affecting traffic, transit, bicycles or pedestrians. Therefore, impacts related to parking would be less than significant.

#### Conclusion: Transportation and Circulation

Based on the discussion above, the project would not have a significant project-specific or cumulative transportation and circulation impact.

#### **Noise**

#### **Project Impact**

Ambient noise levels in the vicinity of the project site are typical of noise levels in neighborhoods in San Francisco, which are dominated by vehicular traffic, including trucks, cars, Muni vehicles, emergency vehicles, and land use activities, such as commercial businesses and periodic temporary construction-related noise from nearby development, or street maintenance. Noises generated by residential and retail uses are common and generally accepted in urban areas. The noise generated by the occupants of the proposed project would not be considered a significant impact of the proposed project. An approximate doubling of traffic volumes in the area would be necessary to produce an increase in ambient noise levels noticeable to most people. The project would not cause a doubling in traffic volumes and therefore would not cause a noticeable increase in the ambient noise level in the project vicinity.

The San Francisco General Plan noise guidelines indicate that any new residential development in areas with noise levels above 60 dBA should be undertaken only after a detailed analysis of noise reduction requirements is made and needed noise insulation features are included in the proposed project design. In areas where noise levels exceed 65 dBA, a detailed analysis of noise reduction requirements must be done and needed noise insulation features included in the design. According to the Eastern Neighborhoods Final EIR, noise levels on Illinois Street are between 65.1 and 70.0 dBA. Title 24 of the California Code of Regulations establishes uniform noise insulation standards for multi-unit residential projects (including hotels, motels, and live/work developments). This state regulation requires meeting an interior standard of 45 dBA in any habitable room. The Department of Building Inspections (DBI) would review the final building plans to ensure that the building wall and floor/ceiling assemblies for the residential development meet State standards regarding sound transmission for residents. Since the proposed project is subject to Title 24, Mitigation Measure F-3: Interior Noise Levels from the Eastern Neighborhoods EIR is not applicable.

The Eastern Neighborhoods EIR identified a significant impact related to new development including noise-sensitive uses located along streets with noise levels above 60 dBA (Ldn),<sup>9</sup> where such development is not already subject to the California Noise Insulation Standards in Title 24 of the California Code of Regulations. Since the proposed project is subject to Title 24, *Mitigation Measure F-3: Interior Noise Levels* from the Eastern Neighborhoods Final EIR is not applicable.

The Eastern Neighborhoods EIR identified a significant impact related to potential conflicts between existing noise-generating uses and new sensitive receptors, for new development including noise-sensitive uses. Since the proposed project includes noise-sensitive uses with sensitive receptors (residential uses), *Mitigation Measure F-4: Siting of Noise-Sensitive Uses* applies to the proposed project. Pursuant to this measure, a noise study was conducted by an independent consultant that included a 24-hour noise measurement and site survey of noise at the project site, and a survey of noise-generating uses

The equivalent noise level for a continuous 24-hour period with a 10-decibel penalty imposed during nighttime and morning hours (10:00 pm to 7:00 am).

within 900 feet of the project site.<sup>10</sup> The noise assessment for the 2290-2298 Third Street project site was conducted Tuesday through Thursday, December 20 to December 22, 2011.

The 24-hour noise measurement recorded a day-night noise average of 69-70 dBA (Ldn) on 20th Street and 72 dBA (Ldn) on Third Street. These measurements are slightly higher than forecasted by noise modeling undertaken by the Department of Public Health, which predicts a traffic noise level of between 60.1 dBA and 70 dBA (Ldn) for the project block of 20th and Third Streets (and surrounding blocks). The noise analysis site survey did not identify any additional land uses that generate unusual noise within 900 feet of the project site.

To achieve the necessary noise reduction required to meet the requirements of the State Building Code, some form of forced air mechanical ventilation, satisfactory to DBI, would be required in all residential units with partial or full line of sight to transportation noise sources (i.e., all four building façades). Given the anticipated exterior noise levels at the ground floor residential units proposed along Third and 20th Streets, it would also be necessary to provide sound-rated windows and doors to maintain interior noise levels at or below 45 dBA (Ldn). Interior noise levels would vary depending on the final design of the proposed building and construction materials and methods.

Interior noise level calculations were made based on a review of the project's building elevations and floor plans. Façade windows and doors facing 20th Street would require a Sound Transmission Class (STC) rating of 30.11 Façade windows and doors facing Third Street would require an STC rating of 34, and façade windows and doors of the corner units would require an STC rating of 36. Given the noise environment at the project site, the noise analysis concluded that standard residential construction methods and forced-air ventilation systems would be sufficient for the remainder of the units in the proposed project. The noise insulation features noted would reduce interior noise levels in all units to less than 45 dBA (Ldn) with an adequate margin of safety, satisfying the City's interior noise level requirements. No additional noise insulation treatments would be required.

The Eastern Neighborhoods Final EIR identified a significant impact related to potential conflicts between existing sensitive receptors and new noise-generating uses and determined that *Mitigation Measures F-5:* Siting of Noise-Generating Uses would reduce effects to a less-than-significant level. Since the proposed development does not propose any uses that would be expected to generate noise levels in excess of ambient noise in the vicinity of the project site, *Mitigation Measure F-5* is not applicable.

Construction noise is regulated by the San Francisco Noise Ordinance (Article 29 of the San Francisco Police Code). The Noise Ordinance requires that construction work be conducted in the following manner: 1) noise levels of construction equipment, other than impact tools, must not exceed 80 dBA at a distance of 100 feet from the source (the equipment generating the noise); 2) impact tools must have intake and exhaust mufflers that are approved by the Director of the Department of Public Works (DPW)

Illingworth & Rodkin, Inc., 2290-2298 Third Street Environmental Noise, January 19, 2012. This document is on file and is available for review as part of Case File No. 2010.0094E at the San Francisco Planning Department, 1650 Mission Street, Suite 450, San Francisco, CA.

Sound Transmission Class (STC). A single figure rating designed to give an estimate of the sound insulation properties of a partition. Numerically, STC represents the number of decibels of speech sound reduction from one side of the partition to the other. The STC is intended for use when speech and office noise constitute the principal noise problem.

to best accomplish maximum noise reduction; and 3) if the noise from the construction work would exceed the ambient noise levels at the site property line by 5 dBA, the work must not be conducted between 8:00 p.m. and 7:00 a.m., unless the Director of DPW authorizes a special permit for conducting the work during that period.

DBI is responsible for enforcing the Noise Ordinance for private construction projects during normal business hours (8:00 a.m. to 5:00 p.m.). The Police Department is responsible for enforcing the Noise Ordinance during all other hours. Nonetheless, during the construction period for the proposed project of approximately 14 months, occupants of the nearby properties could be disturbed by construction noise and possibly vibration. There may be times when noise could interfere with indoor activities in nearby residences and other businesses near the project site and may be considered an annoyance by occupants of nearby properties. The increase in noise in the project area during project construction would not be considered a significant impact of the proposed project because the construction noise would be temporary, intermittent, and restricted in occurrence and level, as the contractor would be obliged to comply with the City's Noise Ordinance.

The Eastern Neighborhoods identified a significant impact related to construction noise that would include pile driving and determined that *Mitigation Measure F-1: Construction Noise* would reduce effects to a less-than-significant level. Since construction of the proposed project does not require pile driving, *Mitigation Measure F-1* is not applicable to the proposed project.

#### **Cumulative Impact**

The Eastern Neighborhoods EIR did not identify a significant and unavoidable cumulative noise impact. Any development anticipated under Eastern Neighborhoods rezoning would be subject to Mitigation Measure F-3, F-4, F-5, and/or F-6, which would reduce its potential noise impact to a less-than-significant level. Therefore, there would be no significant cumulative noise impact.

## **Air Quality**

#### **Project Impact**

The Bay Area Air Quality Management District (BAAQMD), the regional agency with jurisdiction over the nine-county San Francisco Bay Area Air Basin (SFBAAB), prepared an updated 2011 BAAQMD CEQA Air Quality Guidelines (Air Quality Guidelines), <sup>12</sup> which provided new methodologies for analyzing air quality impacts, including construction activities. The Air Quality Guidelines provide screening criteria for determining whether a project's criteria air pollutant emissions may violate an air quality standard, contribute to an existing or projected air quality violation, or result in a cumulatively considerable net increase in criteria air pollutants. If a project meets the screening criteria, then the lead agency or applicant would not need to perform a detailed air quality assessment of the proposed project's air pollutant emissions and construction or operation of the proposed project would result in a less-than-significant air quality impact. The proposed project would be well below the screening criteria provided in the BAAQMD Air Quality Guidelines for construction-related criteria air pollutants. Therefore,

Bay Area Air Quality Management District (BAAQMD), California Environmental Quality Act Air Quality Guidelines, updated May 2011.

construction and operation of the proposed project does not have the potential to result in criteria air pollutant impacts not identified in the Eastern Neighborhoods Plan EIR.

Project-related demolition, excavation, grading and other construction activities may cause wind-blown dust that could contribute particulate matter into the local atmosphere. The Eastern Neighborhoods Final EIR identified a significant impact related to construction air quality and determined that *Mitigation Measure G-1: Construction Air Quality* would reduce effects to a less-than-significant level. Subsequently, the San Francisco Board of Supervisors approved a series of amendments to the San Francisco Building and Health Codes generally referred hereto as the Construction Dust Control Ordinance (Ordinance 176-08, effective July 30, 2008) with the intent of reducing the quantity of dust generated during site preparation, demolition, and construction work in order to protect the health of the general public and of onsite workers, minimize public nuisance complaints, and to avoid orders to stop work by DBI. These regulations and procedures set forth by the San Francisco Building Code ensure that potential dust-related air quality impacts would be reduced to less than significant levels. The proposed project would be subject to and would be required to comply with the Construction Dust Control Ordinance; therefore, the portions of Mitigation Measure G-1 that deal with dust control are not applicable to the proposed project.

For determining potential health risk impacts, San Francisco has partnered with the BAAQMD to inventory and assess air pollution and exposures from mobile, stationary, and area sources within San Francisco and has identified portions of the City where air pollutant exposures may result in additional health risks for affected populations (air pollution "hot spots"). Citywide air pollution hot spots are identified based on two health-based criteria:

- (1) Excess cancer risk from all sources > 100; and
- (2) PM<sub>2.5</sub> concentrations from all sources including ambient  $>10\mu g/m^3$ .

Sensitive receptors<sup>13</sup> within these hot spots are more at risk for adverse health effects from exposure to substantial air pollutant concentrations than sensitive receptors located outside these hot spots. These locations (i.e., within hot spots) require additional consideration when projects or activities have the potential to emit toxic air contaminants (TACs), including diesel particulate matter (DPM) emissions from construction activities. Construction activities are temporary and variable in nature and would cease upon completion of the proposed project construction duration.

The project site is not located within an identified air pollution hot spot. However, the remainder of Mitigation Measure G-1 that deals with maintenance and operation of construction equipment is applicable to the proposed project. Compliance with project Mitigation Measure 1 - Construction Emissions Minimization measures would reduce to a less-than-significant level impacts from construction vehicles and equipment. In accordance with the Eastern Neighborhoods FEIR requirements, the project sponsor has agreed to implement Project Mitigation Measure 1.

The BAAQMD considers sensitive receptors as: children, adults or seniors occupying or residing in: 1) Residential dwellings, including apartments, houses, condominiums, 2) schools, colleges, and universities, 3) daycares, 4) hospitals, and 5) senior care facilities. Bay Area Air Quality Management District (BAAQMD), Recommended Methods for Screening and Modeling Local Risks and Hazards, May 2011, page 12.

## Project Mitigation Measure 1 – Construction Emissions Minimization (Mitigation Measure G-1 of the Eastern Neighborhoods FEIR).

The project sponsor and/or there contractors shall maintain and operate construction equipment so as to minimize exhaust emissions of particulates and other pollutants, by such means as a prohibition on idling motors when equipment is not in use or when trucks are waiting in queues, and implementation of a specific maintenance program to reduce emissions from equipment that would be in frequent use for much of the construction period.

The Eastern Neighborhoods Final EIR identified a significant impact related to air quality for sensitive land uses and determined that Mitigation Measure G-2: Air Quality for Sensitive Land Uses would reduce effects to a less-than-significant level. In response to this concern, Article 38 of the San Francisco Health Code was amended to require that all newly constructed buildings containing ten or more units within the Potential Roadway Exposure Zone perform an Air Quality Assessment to determine whether the PM<sub>2.5</sub><sup>14</sup> concentration at the project site is greater than 0.2 micrograms per cubic meter (0.2 μg/m3).<sup>15</sup> Sponsors of projects on sites where the PM2.5 concentration exceeds the 0.2 µg/m3 threshold are required to install ventilation systems or otherwise redesign the project to reduce indoor PM2.5 concentrations in habitable areas of the dwelling units by 80% of outdoor levels. Since the 2290-2298 Third Street project proposes to locate sensitive residential receptors within an area identified by the Department of Public Health (DPH) as potentially exceeding roadway particulate matter thresholds, an analysis of annual exposure to roadway related particulate matter was conducted. Results of the air quality modeling indicate that the maximum average annual exposure for sensitive receptors at the 2290-2298 Third Street project site would exceed the action level of 0.2 micrograms per cubic meter annual exposure. 16 Therefore, the proposed project would be required to install air filtration systems capable of removing 80% of outdoor PM2.5 concentration indoors for all residential dwelling units. Compliance with Article 38 would ensure that the proposed project sensitive land uses would not be substantially effected by existing air pollution.

The Eastern Neighborhoods Plan EIR identified a significant impact related to siting of uses that emit diesel particulate matter (DPM) and determined that *Mitigation Measure G-3: Siting of Uses that Emit DPM* would reduce these effects to a less-than-significant level. As stated in the Eastern Neighborhoods Plan EIR, to minimize potential exposure of sensitive receptors to DPM, for new development including warehousing and distribution centers, commercial, industrial, or other uses that would be expected to be served by at least 100 trucks per day or 45 refrigerated trucks per day, the Planning Department shall require that such uses be located no less than 1,000 feet from residential units and other sensitive receptors. The proposed project would not be expected to be served by at least 100 trucks per day or 45 refrigerator trucks per day; therefore, Mitigation Measure G-3 is not applicable.

SAN FRANCISCO
PLANNING DEPARTMENT

<sup>14</sup> PM<sub>25</sub> is a measure of smaller particles in the air. PM<sub>10</sub> has been the pollutant particulate level standard against which EPA has been measuring Clean Air Act compliance. On the basis of newer scientific findings, the Agency is considering regulations that will make PM<sub>25</sub> the new "standard".

<sup>&</sup>lt;sup>15</sup> See Board of Supervisors Ordinance No. 281-08, effective January 5, 2009.

San Francisco Department of Public Health, Memorandum to During Associates, 2290 third Street Air Quality Assessment, December 11, 2009. This document is available for public review at the San Francisco Planning Department, 1650 Mission Street, Suite 400, as part of Case No. 2005.0408E.

The Eastern Neighborhoods Final EIR identified a significant impact related to siting of uses that emit TACs as part of everyday operations and determined that *Mitigation Measure G-4*: *Siting of Uses that Emit Other TACs* would reduce these effects to a less-than-significant level. The proposed project (construction of 71 residential units and 1,861 sf of retail with 42-46 off-street parking spaces) does not include uses that would emit a substantial amount of TACs; therefore, the proposed project would not contribute to this significant impact and *Mitigation Measure G-4* is not applicable.

As discussed above, the proposed project would have a less-than-significant project-specific air quality impact.

## **Cumulative Impact**

The Eastern Neighborhoods EIR did not identify a significant unavoidable air quality impact. Other development in the vicinity would be subject to Mitigation Measure G-1, G-2, G-3, and/or G-4. Therefore, the proposed project would result in a less than significant impact since the project's contribution would not be cumulatively considerable.

## **Shadow**

## **Project Impact**

Planning Code Section 295 generally prohibits new buildings that would cast new shadow on open space that is under the jurisdiction of the San Francisco Recreation and Park Commission between one hour after sunrise and one hour before sunset, at any time of the year, unless that shadow would not result in a significant adverse effect on the use of the open space. To determine whether the proposed project would conform to Section 295, a preliminary shadow fan analysis was prepared by Planning Department staff. This analysis determined that the proposed project would have the potential to cast new shadow on Esprit Park, which is under the jurisdiction of the Recreation and Park Department. However, the preliminary shadow fan analysis does not take into consideration local topography and intervening buildings. Therefore, a more detailed analysis was undertaken. This analysis determined that the proposed project's shadow would not reach Esprit Park throughout the year, and therefore there would be no net new project-related shadow on Esprit Park.<sup>17</sup> The proposed project would shade portions of nearby streets and sidewalks at times within the project block. These new shadows would not exceed levels commonly expected in urban areas, and would be considered a less-than-significant effect under CEQA. In light of the above, the project would not result in a significant effect with regard to shadow, nor would the project contribute to any potential cumulative shading impacts.

## **Cumulative Impact**

The Eastern Neighborhoods EIR identified a significant unavoidable shadow impact for potential future development in the Eastern Neighborhoods rezoning area. However, the proposed project would not generate a shadow impact peculiar to the project that is not anticipated in the Eastern Neighborhoods

<sup>17</sup> CADP, 2290 Third Street Shadow Analysis, July 29, 2013. This document is available for public review at the San Francisco Planning Department, 1650 Mission Street, Suite 400, as part of Case No. 2005.0408E.

EIR. Therefore, the proposed project's contribution to any potential cumulative shadow impact was anticipated in the Eastern Neighborhoods EIR, and the project would not have any peculiar project-specific contribution to cumulative shadow conditions.

## **Hazardous Materials**

## **Project Impact**

The project site is currently occupied by a vacant bank building. An independent consultant prepared a Phase I Environmental Site Assessment for the project site.<sup>18</sup> An ESA assesses potential environmental concerns related to on-site or nearby chemical use, storage, handling, spillage, or on-site disposal, with particular focus on potential degradation of soil or groundwater quality. Various other businesses have occupied the site since it was constructed: saloon, restaurant, and retail. No underground storage tanks (UST) exist on the project site. The ESA did not identify substantial evidence indicating subsurface groundwater and soil contamination of the project site from contaminants originating on other nearby, agency-listed sites where chemicals are used, stored, or have been released, and no further investigation is required. Based on the Phase 1 report's findings, the proposed project's hazardous groundwater and soils impacts would be less than significant and mitigation measures would not be required.

Results of subsurface investigation for a development project at 2225-2235 Third Street indicate that soils in the area are underlain by weathered serpentine bedrock. The proposed project would involve construction throughout the project site, potentially releasing serpentinite into the atmosphere. Serpentinite commonly contains naturally occurring chrysotile asbestos (NOA) or tremolite-actinolite, a fibrous mineral that can be hazardous to human health if airborne emissions are inhaled. In the absence of proper controls, NOA could become airborne during excavation and handling of excavated materials. On-site workers and the public could be exposed to airborne asbestos unless appropriate control measures are implemented. Although the California Air Resources Board (ARB) has not identified a safe exposure level for asbestos in residential areas, exposure to low levels of asbestos for short periods of time poses minimal risk.<sup>19</sup> To address health concerns from exposure to NOA, ARB enacted an Asbestos Airborne Toxic Control Measure (ATCM) for Construction, Grading, Quarrying, and Surface Mining Operations in July 2001. The requirements established by the Asbestos ATCM are contained in California Code of Regulations (CCR) Title 17, Section 93105,<sup>20</sup> and are enforced by the Bay Area Air Quality Management District (BAAQMD).

The Asbestos ATCM requires construction activities in areas where NOA is likely to be found to employ best available dust control measures. Additionally, the San Francisco Board of Supervisors approved the Construction Dust Control Ordinance in 2008 to reduce fugitive dust generated during construction activities. The requirements for dust control as identified in the Construction Dust Control Ordinance are

PIERS Environmental Services, Inc., Phase I Environmental Site Assessment Report, 2290 – 2298 Third Street, San Francisco, California, November 23, 2004. This document is available for public review at the San Francisco Planning Department, 1650 Mission Street, Suite 400, as part of Case No. 2005.0408E.

<sup>&</sup>lt;sup>19</sup> California Air Resources Board, Fact Sheet #1 Health Information on Asbestos, 2002. Available online at: <a href="http://www.arb.ca.gov/toxics/Asbestos/1health.pdf">http://www.arb.ca.gov/toxics/Asbestos/1health.pdf</a>. Accessed April 15, 2013.

<sup>&</sup>lt;sup>20</sup> California Air Resources Board, Regulatory Advisory, Asbestos Airborne Toxic Control Measure for Construction, Grading, Quarrying, and Surface Mining Operations, July 29, 2002.

as effective as the dust control measures identified in the Asbestos ATCM. Thus, the measures required in compliance with the Construction Dust Control Ordinance would protect the workers themselves as well as the public from fugitive dust that may also contain asbestos. The project sponsor would be required to comply with the Construction Dust Control Ordinance, which would ensure that significant exposure to NOA would not occur. Therefore, the proposed project would not result in a hazard to the public or environment from exposure to NOA.

The project site is within the San Francisco Health Code, Article 22A (Maher Area). Any time 50 cubic yards or more of soil is disturbed on the site, such as under the proposed project, the project proponent shall comply with Article 22A prior to applying or gaining a building permit from the City and County of San Francisco Department of Building Inspections.

The Eastern Neighborhoods identified a significant impact related to Hazardous Building Materials and determined that *Mitigation Measure L-1: Hazardous Building Materials*, which would require project proponents properly dispose of equipment containing PCBs and DEPH, would reduce effects to a less-than-significant level. Since there is an existing building at the project site, *Mitigation Measure L-1* would apply to the project.

Project Mitigation Measure 2 – Hazardous Materials (Eastern Neighborhoods Mitigation Measure L-1- Hazardous Building Materials in the Eastern Neighborhoods Rezoning and Area Plans Final EIR)

The City shall condition future development approvals to require that the subsequent project sponsors ensure that any equipment containing PCBs or DEPH, such as fluorescent light ballasts, are removed and properly disposed of according to applicable federal, state, and local laws prior to the start of renovation, and that any fluorescent light tubes, which could contain mercury, are similarly removed and properly disposed of. Any other hazardous materials identified, either before or during work, shall be abated according to applicable federal, state, and local laws.

Implementation of Mitigation Measure L-1 would reduce project impacts related to hazardous building materials to a less-than-significant level.

#### **Cumulative Impact**

The Eastern Neighborhoods EIR did not identify a significant unavoidable cumulative hazardous materials impact. Any other development anticipated under Eastern Neighborhoods rezoning would be subject to Mitigation Measure K-1, which would reduce its potential hazardous materials impact to a less-than-significant level. Therefore, the proposed project would have a less-than-significant cumulative hazardous materials impact.

#### MITIGATION AND IMPROVEMENT MEASURES

## **Mitigation Measures**

The project sponsor has agreed to implement the following mitigation measures.

Project Mitigation Measure 1 – Construction Emissions Minimization (Mitigation Measure G-1 of the Eastern Neighborhoods Rezoning and Area Plans Final EIR)

The City would also condition project approval such that each subsequent project sponsor would require the contractor(s) to maintain and operate construction equipment so as to minimize exhaust emissions of particulates and other pollutants, by such means as a prohibition on idling motors when equipment is not in use or when trucks are waiting in queues, and implementation of specific maintenance programs to reduce emissions for equipment that would be in frequent use for much of the construction period.

Project Mitigation Measure 2 – Hazardous Materials (Eastern Neighborhoods Mitigation Measure L-1-Hazardous Building Materials in the Eastern Neighborhoods Rezoning and Area Plans Final EIR)

The City shall condition future development approvals to require that the subsequent project sponsors ensure that any equipment containing PCBs or DEPH, such as fluorescent light ballasts, are removed and properly disposed of according to applicable federal, state, and local laws prior to the start of renovation, and that any fluorescent light tubes, which could contain mercury, are similarly removed and properly disposed of. Any other hazardous materials identified, either before or during work, shall be abated according to applicable federal, state, and local laws.

## **Improvement Measures**

The project sponsor has agreed to implement the following Improvement Measures:

## Project Improvement Measure 1: Timing of Proposed On-Street Commercial Loading Spaces

As an improvement measure to ensure that SFMTA's approval and legislation phase for conversion of three unrestricted on-street parking spaces to commercial loading spaces is completed and new curb regulations implemented prior to the Proposed project's opening, the project sponsor should apply for the commercial vehicle loading zone on 20th Street at the start of construction. The project sponsor would need to apply through the SFMTA's Parking and Traffic Color Curb Program.

#### Project Improvement Measure 2: Installation of Eyebolts

As an improvement measure to reduce pole clutter, the project sponsor could review with SFMTA whether it would be appropriate to install eyebolts in the renovated building to support Muni's overhead wire system on 20th Street and/or Third Street would be appropriate.

#### Project Improvement Measure 3: Installation of Bicycle Racks on the Adjacent Sidewalk

As an improvement measure to accommodate retail visitors arriving by bicycle, the project sponsor would request that SFMTA install bicycle rack(s) on the sidewalks adjacent to the project site on 20th Street and/or Third Street. The project sponsor would work with SFMTA as to the final number and location of the bicycle racks.

## Project Improvement Measure 4: Coordination of Move-In/Move-Out Activities and Large Deliveries

As an improvement measure to reduce the potential for parking of delivery vehicles within the travel lane adjacent to the curb lane on Third Street or within the Muni bus layover on 20th Street, residential move-in and move-out activities should be scheduled. Moving trucks should be parked on the south side of 20th Street within the proposed commercial loading zone, and curb parking should be reserved through SFMTA. In addition, larger deliveries should be scheduled and coordinated through building management.

### PUBLIC NOTICE AND COMMENT

A "Notification of Project Receiving Environmental Review" was mailed on July 29, 2011 to adjacent occupants and owners of properties within 300 feet of the project site regarding the previously proposed project that included demolition of the existing vacant, 4,125-sf building and surface parking lot and construction of 57,000 square feet of residential uses with up to 62 residential units and up to 60 parking spaces, with up to 13,000 sf of ground-floor commercial.

Since issuance of the "Notification of Project Receiving Environmental Review" and as discussed in this Certificate of Determination, the project proposal has been revised to consist of demolition of the existing building and parking lot and construction of up to 71 residential units, 1,783 sf of ground-floor commercial, and 30 to 48 off-street parking spaces, and 71 bicycle parking spaces. The concerns expressed by the public regarding the previously proposed project were also addressed in the Certificate of Determination above.

#### CONCLUSION

The Eastern Neighborhoods EIR incorporated and adequately addressed all potential impacts of the proposed 2290-2298 Third Street project. As described above, the 2290-2298 Third Street project would not have any additional or peculiar significant adverse effects not examined in the Eastern Neighborhoods EIR, nor has any new or additional information come to light that would alter the conclusions of the Eastern Neighborhoods EIR. Thus, the proposed 2290-2298 Third Street project would not have any new significant or peculiar effects on the environment not previously identified in the Final EIR for the Eastern Neighborhoods Rezoning and Area Plans, nor would any environmental impacts be substantially greater than described in the Eastern Neighborhoods EIR. No mitigation measures previously found infeasible have been determined to be feasible, nor have any new mitigation measures or alternatives been identified but rejected by the project sponsor. Therefore, the proposed project is exempt from environmental review under Section 15183 and Section 21083.3 of the California Public Resources Code.

# Attachment A Community Plan Exemption Checklist

Case No.:

2005.0408E

Project Title:

2290-2298 Third Street Residential-Retail Project

Zoning:

Urban Mixed Use (UMU) District

68-X Height and Bulk District

Block/Lot:

4059/009

Lot Size:

14,050 square feet

Plan Area:

Central Waterfront Area Plan

Subarea of Eastern Neighborhoods Area Plan

Staff Contact:

Brett Bollinger – (415) 575-9024

brett.bollinger@sfgov.org

## A. PROJECT DESCRIPTION:

The project site is located in the Central Waterfront Area adjacent to the Dogpatch neighborhood on the northwest corner of the intersection of Third and 20th Streets. The project block's boundaries are Nineteenth Street (north), Third Street (east), 20th Street (south), and Tennessee Street (west). The project sponsor proposes to demolish a vacant 4,125-square-foot (sf), one-story, 21-foot-tall commercial building, remove a 24-space surface parking lot, and construct a 68-foot-tall, six-story, 59,682-sf residential mixed-use building with up to 71 residential units and approximately 1,783-sf of ground-floor neighborhood-serving retail, and a 7,910-sf, ground-floor parking garage, including up to six ground-floor townhome-style residential units. Approximately 8,767 sf of common usable open space would be provided by a podium-level rear yard and several interconnected roof decks.

There would be about 20 studio units (419-sf average), 22 one-bedroom units (633-sf average), 25 two-bedroom units (902-sf average), and 4 three-bedroom units (954-sf average). The parking garage would contain between 30 to 48 residential spaces arranged on automated stackers and one car-share space. The garage would not include an off-street loading space; however, the garage would accommodate a 20-foot service van. The project would also include an approximately 2,670-sf semi-subterranean basement containing about 71 Class 1 bicycle parking spaces and assorted building services and storage.

The existing building located on the project site, constructed in 1917, has a National Register of Historic Places Status Code of 4D2, indicating that it has potential historical value as a contributor to a fully documented historic district that may become eligible for listing.

#### B. EVALUATION OF ENVIRONMENTAL EFFECTS

This Community Plan Exemption Checklist examines the potential environmental impacts that would result from implementation of the proposed project and indicates whether any such impacts are addressed in the applicable Programmatic Final EIR ("FEIR") for the plan area. Items checked "Sig. Impact Identified in FEIR" identify topics for which a significant impact is identified in the FEIR. In such cases, the analysis considers whether the proposed project would result in impacts that would contribute to the impact identified in the FEIR. If the analysis concludes that the proposed project would contribute to a significant impact identified in the FEIR, the item is checked "Project Contributes to Sig. Impact

Identified in FEIR." Mitigation measures identified in the FEIR applicable to the proposed project are identified in the text of the Certificate of Determination for each topic area.

Items checked "Project Has Sig. Peculiar Impact" identify topics for which the proposed project would result in a significant impact that is peculiar to the project, i.e., the impact is not identified as significant in the FEIR. Any impacts not identified in the FEIR will be addressed in a separate Focused Initial Study or EIR.

Any item that was not addressed in the FEIR is discussed in the Checklist. For any topic that was found in the FEIR and for the proposed project to be less than significant (LTS) or would have no impacts, the topic is marked LTS/ No Impact and is discussed in the Checklist below.

Тор	oics:	Sig. Impact Identified in FEIR	Project Contributes to Sig. Impact Identified in FEIR	Project Has Sig. Peculiar Impact	LTS/No Impact
1.	LAND USE AND LAND USE PLANNING— Would the project:				
a)	Physically divide an established community?				
b)	Conflict with any applicable land use plan, policy, or regulation of an agency with jurisdiction over the project (including, but not limited to the general plan, specific plan, local coastal program, or zoning ordinance) adopted for the purpose of avoiding or mitigating an environmental effect?				⊠
c)	Have a substantial impact upon the existing character of the vicinity?				$\boxtimes$
Ple	ease see Certificate of Determination for discussio	n of this topic	<b>c.</b>		
	ease see Certificate of Determination for discussio	on of this topic Sig. Impact Identified in FEIR	Project Contributes to Sig. Impact Identified in FEIR	Project Has Sig. Peculiar Impact	LTS/No Impact
		Sig. Impact Identified in	Project Contributes to Sig. Impact Identified in	Sig. Peculiar	
Тор	ics:	Sig. Impact Identified in	Project Contributes to Sig. Impact Identified in	Sig. Peculiar	
<i>Тор</i> 2.	nics:  AESTHETICS—Would the project:	Sig. Impact Identified in FEIR	Project Contributes to Sig. Impact Identified in FEIR	Sig. Peculiar Impact	Impact

Sig. Impact Identified in FEIR

Project Contributes to Sig. Impact Identified in FEIR

Project Has Sig. Peculiar Impact

LTS/No Impact

Topics:

) Create a new source of substantial light or glare which would adversely affect day or nighttime views in the area or which would substantially impact other people or properties?

#### Project Impact

The Eastern Neighborhoods Rezoning and Area Plans Final EIR ("Eastern Neighborhoods FEIR") evaluated three land use options. The Eastern Neighborhoods FEIR states that under each of these options it was not anticipated that the proposed project would substantially damage scenic resources that contribute to a scenic public setting. As a proposed rezoning and planning process, the project would not directly result in any physical changes. Rather, any changes in urban form and visual quality would be the secondary result of individual development projects that would occur subsequent to the adoption of changes in zoning and community plans.

With respect to views, the Eastern Neighborhoods FEIR found that while development pursuant to the Plan would result in height increases and use district changes, the rezoning would not substantially degrade the views and new development up to the proposed height limits may even help define the street edge and better frame urban views. The Plan would not be considered to result in a significant adverse impact with regard to views. In addition, the Eastern Neighborhoods FEIR concluded that light and glare impacts would be less than significant because new construction in the project area could generate additional night lighting, but not in amounts unusual for a developed urban area. Furthermore, additional glare from new buildings would not result in a substantial change as use of reflective glass would be restricted by Planning Commission Resolution 9212.

The Eastern Neighborhoods FEIR also noted that new development anticipated by the Central Waterfront Area Plan would be required to comply with the design guidelines and standards of the Central Waterfront Neighborhood Plan. The guidelines promote pedestrian-oriented development, like the proposed project, along prominent streets such as Third Street. The guidelines also address building massing and façade articulation and detailing, thus further assuring new buildings would be compatible with existing development and provide visual interest.

The proposed project would replace a vacant 21-foot-tall, single-story, 4,125-sf commercial structure, formerly used as a bank, with a 68-foot-tall, six-story, 59,682-sf residential mixed-use building. While the new building would change the visual appearance of the site, it would not substantially degrade its visual character or quality. In addition, projects involving demolition of existing structures and construction of new structures were foreseen in the Eastern Neighborhoods FEIR. Furthermore, the proposed building would not be substantially taller than some of the taller existing development in the project vicinity, and therefore would not obstruct longer-range views from various locations in the Plan Area and the City as a whole.

In light of the above, the project's impacts with respect to visual character, scenic view, and light and glare would be less than significant.

Design and aesthetics are by definition subjective, and open to interpretation by decision-makers and members of the public. A proposed project would, therefore, be considered to have a significant adverse effect on visual quality only if it would cause a substantial and demonstrable negative change. The proposed project would not result in such a change. As described in the Certificate of Determination, the proposed building envelope meets Planning Code requirements for the UMU zoning district.

The proposed project would be visible from some residential and commercial buildings within the project site vicinity. Some reduced private views on private property would be an unavoidable consequence of the proposed project and would be an undesirable change for those individuals affected. Nonetheless, the change in views would not exceed that commonly expected in an urban setting, and the loss of those private views would not constitute a significant impact under CEQA.

## **Cumulative Impact**

The Eastern Neighborhoods EIR did not identify a significant unavoidable aesthetic impact. Therefore, the proposed project would not contribute to a significant cumulative aesthetic impact.

Тор	oics:	Sig. Impact Identified in FEIR	Project Contributes to Sig. Impact Identified in FEIR	Project Has Sig. Peculiar Impact	LTS/No Impact
3.	POPULATION AND HOUSING— Would the project:				
a)	Induce substantial population growth in an area, either directly (for example, by proposing new homes and businesses) or indirectly (for example, through extension of roads or other infrastructure)?				
b)	Displace substantial numbers of existing housing units or create demand for additional housing, necessitating the construction of replacement housing?				
c)	Displace substantial numbers of people, necessitating the construction of replacement housing elsewhere?				⊠

#### **Project Impact**

One of the objectives of the Eastern Neighborhoods FEIR was to identify appropriate locations for housing in the City's industrially zoned land to meet a citywide need for more housing. The FEIR concluded that the rezoning would not create a substantial demand for additional housing in San Francisco, or substantially reduce the housing supply because the increase in population that would be expected to occur as a secondary effect of the proposed rezoning and adoption of the proposed area plans would not, in itself, result in adverse physical effects.

The proposed project would increase the population on site by constructing up to 71 new dwelling units and approximately 1,783 sf of ground-floor commercial uses. This increase in population would not be expected to have an adverse physical environmental impact. The proposed project is not anticipated to create a substantial demand for increased housing because the housing provided would more than offset

the amount of new commercial jobs generated by the 1,783 sf of commercial uses, which would generate an estimated five or six new jobs.

Additionally, the proposed project would not displace any residents because the project site contains no residence. As such, construction of replacement housing would not be necessary.

The proposed new mixed-use residential building is consistent with the density and scale of development considered in the Eastern Neighborhoods FEIR, and there would be no significant environment effects with respect to population and housing peculiar to the project or its site. No mitigation measure was identified in the Eastern Neighborhoods FEIR, and none would be required for the proposed project.

## **Cumulative Impact**

The Eastern Neighborhoods EIR did not identify a significant and unavoidable cumulative population and housing impact. Therefore, the proposed project could not contribute to such an impact.

Тор	ics:	Sig. Impact Identified in FEIR	Project Contributes to Sig. Impact Identified in FEIR	Project Has Sig. Peculiar Impact	LTS/No Impact
4.	CULTURAL AND PALEONTOLOGICAL RESOURCES—Would the project:				
a)	Cause a substantial adverse change in the significance of a historical resource as defined in §15064.5, including those resources listed in Article 10 or Article 11 of the San Francisco <i>Planning Code</i> ?	⊠			
b)	Cause a substantial adverse change in the significance of an archaeological resource pursuant to §15064.5?	⊠	⊠		$\boxtimes$
c)	Directly or indirectly destroy a unique paleontological resource or site or unique geologic feature?				$\boxtimes$
d)	Disturb any human remains, including those interred outside of formal cemeteries?				⋈

Please see	Certificate	of Determ	ination f	or (	discussion	of	this	topic

Тор	ics:	Sig. Impact Identified in FEIR	Project Contributes to Sig. Impact Identified in FEIR	Project Has Sig. Peculiar Impact	LTS/No Impact
5.	TRANSPORTATION AND CIRCULATION— Would the project:				
a)	Conflict with an applicable plan, ordinance or policy establishing measures of effectiveness for the performance of the circulation system, taking into account all modes of transportation including mass transit and non-motorized travel and relevant components of the circulation system, including but not limited to intersections, streets, highways and freeways, pedestrian and bicycle paths, and mass transit?	⊠			×
b)	Conflict with an applicable congestion management program, including but not limited to level of service standards and travel demand measures, or other standards established by the county congestion management agency for designated roads or highways?	⊠			⊠
c)	Result in a change in air traffic patterns, including either an increase in traffic levels or a change in location, that results in substantial safety risks?				⊠
d)	Substantially increase hazards due to a design feature (e.g., sharp curves or dangerous intersections) or incompatible uses?				×
e)	Result in inadequate emergency access?				$\boxtimes$
f)	Conflict with adopted policies, plans, or programs regarding public transit, bicycle, or pedestrian facilities, or otherwise decrease the performance or safety of such facilities?				⊠
Ple	ase see Certificate of Determination for discussion	n of this topic			
Тор	ics;	Sig. Impact Identified in FEIR	Project Contributes to Sig. Impact Identified in FEIR	Project Has Sig. Peculiar Impact	LTS/No Impact
6.	NOISE—Would the project:				
a)	Result in exposure of persons to or generation of noise levels in excess of standards established in the local general plan or noise ordinance, or applicable standards of other agencies?	⊠			⊠
b)	Result in exposure of persons to or generation of excessive groundborne vibration or groundborne noise levels?	⊠			⊠

Торі	cs:	Sig. Impact Identified in FEIR	Project Contributes to Sig. Impact Identified in FEIR	Project Has Sig. Peculiar Impact	LTS/No Impact
c)	Result in a substantial permanent increase in ambient noise levels in the project vicinity above levels existing without the project?				⊠
d)	Result in a substantial temporary or periodic increase in ambient noise levels in the project vicinity above levels existing without the project?				⊠
e)	For a project located within an airport land use plan area, or, where such a plan has not been adopted, in an area within two miles of a public airport or public use airport, would the project expose people residing or working in the area to excessive noise levels?				⊠
f)	For a project located in the vicinity of a private airstrip, would the project expose people residing or working in the project area to excessive noise levels?				⊠
g)	Be substantially affected by existing noise levels?				
Тор	ics:	Sig. Impact Identified in FEIR	Project Contributes to Sig. Impact Identified in FEIR	Project Has Sig. Peculiar Impact	LTS/No Impact
<u>Тор</u> 7.	ics:  AIR QUALITY—Would the project:	Identified in	Contributes to Sig. Impact Identified in	Sig. Peculiar	
		Identified in	Contributes to Sig. Impact Identified in	Sig. Peculiar	
7.	AIR QUALITY—Would the project:  Conflict with or obstruct implementation of the applicable	Identified in FEIR	Contributes to Sig. Impact Identified in FEIR	Sig. Peculiar Impact	Impact
7. a)	AIR QUALITY—Would the project:  Conflict with or obstruct implementation of the applicable air quality plan?  Violate any air quality standard or contribute substantially to an existing or projected air quality	Identified in FEIR	Contributes to Sig. Impact Identified in FEIR	Sig. Peculiar Impact	Impact
7. a) b)	AIR QUALITY—Would the project:  Conflict with or obstruct implementation of the applicable air quality plan?  Violate any air quality standard or contribute substantially to an existing or projected air quality violation?  Result in a cumulatively considerable net increase of any criteria pollutant for which the project region is non-attainment under an applicable federal, state, or regional ambient air quality standard (including releasing emissions which exceed quantitative thresholds for ozone	Identified in FEIR	Contributes to Sig. Impact Identified in FEIR	Sig. Peculiar Impact	Impact

Topics:		Sig. Impact Identified in FEIR	Project Contributes to Sig. Impact Identified in FEIR	Project Has Sig. Peculiar Impact	LTS/No Impact
8.	GREENHOUSE GAS EMISSIONS— Would the project:				
a)	Generate greenhouse gas emissions, either directly or indirectly, that may have a significant impact on the environment?				×
b)	Conflict with any applicable plan, policy, or regulation adopted for the purpose of reducing the emissions of greenhouse gases?				

#### **Project Impact**

Gases that trap heat in the atmosphere are referred to as greenhouse gases (GHGs) because they capture heat radiated from the sun as it is reflected back into the atmosphere, much like a greenhouse does. The accumulation of GHG's has been implicated as the driving force for global climate change. The primary GHGs are carbon dioxide, methane, nitrous oxide, ozone, and water vapor.

While the presence of the primary GHGs in the atmosphere are naturally occurring, carbon dioxide (CO2), methane (CH4), and nitrous oxide (N2O) are largely emitted from human activities, accelerating the rate at which these compounds occur within earth's atmosphere. Emissions of carbon dioxide are largely by-products of fossil fuel combustion, whereas methane results from off-gassing associated with agricultural practices and landfills. Other GHGs include hydrofluorocarbons, perfluorocarbons, and sulfur hexafluoride, and are generated in certain industrial processes. Greenhouse gases are typically reported in "carbon dioxide-equivalent" measures (CO2E).<sup>1</sup>

There is international scientific consensus that human-caused increases in GHGs have and will continue to contribute to global warming. Potential global warming impacts in California may include, but are not limited to, loss in snow pack, sea level rise, more extreme heat days per year, more high ozone days, more large forest fires, and more drought years. Secondary effects are likely to include a global rise in sea level, impacts to agriculture, changes in disease vectors, and changes in habitat and biodiversity.<sup>2</sup>

The Air Resources Board (ARB) estimated that in 2006 California produced about 484 million gross metric tons of CO2E (MMTCO2E), or about 535 million U.S. tons.<sup>3</sup> The ARB found that transportation is the source of 38 percent of the State's GHG emissions, followed by electricity generation (both in-state and out-of-state) at 22 percent and industrial sources at 20 percent. Commercial and residential fuel use

Because of the differential heat absorption potential of various GHGs, GHG emissions are frequently measured in "carbon dioxide-equivalents," which present a weighted average based on each gas's heat absorption (or "global warming") potential.

<sup>&</sup>lt;sup>2</sup> California Climate Change Portal. Frequently Asked Questions About Global Climate Change. Available online at: <a href="http://www.climatechange.ca.gov/publications/faqs.html">http://www.climatechange.ca.gov/publications/faqs.html</a>. Accessed November 8, 2010.

California Air Resources Board (ARB), "California Greenhouse Gas Inventory for 2000-2006— by Category as Defined in the Scoping Plan." <a href="http://www.arb.ca.gov/cc/inventory/data/tables/ghg">http://www.arb.ca.gov/cc/inventory/data/tables/ghg</a> inventory scopingplan 2009-03-13.pdf. Accessed March 2, 2010.

(primarily for heating) accounted for 9 percent of GHG emissions.<sup>4</sup> In the Bay Area, fossil fuel consumption in the transportation sector (on-road motor vehicles, off-highway mobile sources, and aircraft) and the industrial and commercial sectors are the two largest sources of GHG emissions, each accounting for approximately 36% of the Bay Area's 95.8 MMTCO2E emitted in 2007.<sup>5</sup> Electricity generation accounts for approximately 16% of the Bay Area's GHG emissions followed by residential fuel usage at 7%, off-road equipment at 3% and agriculture at 1%.<sup>6</sup>

#### **Regulatory Setting**

In 2006, the California legislature passed Assembly Bill No. 32 (California Health and Safety Code Division 25.5, Sections 38500, et seq., or AB 32), also known as the Global Warming Solutions Act. AB 32 requires ARB to design and implement emission limits, regulations, and other measures, such that feasible and cost-effective statewide GHG emissions are reduced to 1990 levels by 2020 (representing a 25 percent reduction in emissions).

Pursuant to AB 32, ARB adopted a Scoping Plan in December 2008, outlining measures to meet the 2020 GHG reduction limits. In order to meet these goals, California must reduce its GHG emissions by 30 percent below projected 2020 business as usual emissions levels, or about 15 percent from today's levels. The Scoping Plan estimates a reduction of 174 million metric tons of CO2E (MMTCO2E) (about 191 million U.S. tons) from the transportation, energy, agriculture, forestry, and high global warming potential sectors, see Table 3, below. ARB has identified an implementation timeline for the GHG reduction strategies in the Scoping Plan. Some measures may require new legislation to implement, some will require subsidies, some have already been developed, and some will require additional effort to evaluate and quantify. Additionally, some emissions reductions strategies may require their own environmental review under CEQA or the National Environmental Policy Act (NEPA).

<sup>4</sup> Ibid.

Bay Area Air Quality Management District, Source Inventory of Bay Area Greenhouse Gas Emissions: Base Year 2007, Updated: February 2010. Available online at: <a href="http://www.baaqmd.gov/-/media/Files/Planning%20and%20Research/Emission%20Inventory/regionalinventory2007">http://www.baaqmd.gov/-/media/Files/Planning%20and%20Research/Emission%20Inventory/regionalinventory2007</a> 2 10.ashx. Accessed March 2, 2010.

<sup>6</sup> Ibid.

California Air Resources Board, California's Climate Plan: Fact Sheet. Available online at: <a href="http://www.arb.ca.gov/cc/facts/scoping\_plan\_fs.pdf">http://www.arb.ca.gov/cc/facts/scoping\_plan\_fs.pdf</a>. Accessed March 4, 2010.

California Air Resources Board. AB 32 Scoping Plan. Available Online at: <a href="http://www.arb.ca.gov/cc/scopingplan/sp">http://www.arb.ca.gov/cc/scopingplan/sp</a> measures implementation timeline.pdf. Accessed March 2, 2010.

Table 3. GHG Reductions from the AB 32 Scoping Plan Sectors<sup>9</sup>

GHG Reduction Measures By Sector	GHG Reductions (MMT CO₂E)
Transportation Sector	62.3
Electricity and Natural Gas	49.7
Industry	1.4
Landfill Methane Control Measure (Discrete Early Action)	1
Forestry	5
High Global Warming Potential GHGs	20.2
Additional Reductions Needed to Achieve the GHG Cap	34.4
Total	174
Other Recommended Measures	
Government Operations	1-2
Agriculture- Methane Capture at Large Dairies	1
Methane Capture at Large Dairies	1
Additional GHG Reduction Measures	
Water	4.8
Green Buildings	26
High Recycling/ Zero Waste	
Commercial Recycling	
Composting	9
Anaerobic Digestion	
Extended Producer Responsibility  Figure 2 and the Description  The Company of the Description  The Description  The Company of the Description  The Desc	
Environmentally Preferable Purchasing	
Total	42.8-43.8

AB 32 also anticipates that local government actions will result in reduced GHG emissions. ARB has identified a GHG reduction target of 15 percent from current levels for local governments themselves and notes that successful implementation of the plan relies on local governments' land use planning and urban growth decisions because local governments have primary authority to plan, zone, approve, and permit land development to accommodate population growth and the changing needs of their jurisdictions.

The Scoping Plan relies on the requirements of Senate Bill 375 (SB 375) to implement the carbon emission reductions anticipated from land use decisions. SB 375 was enacted to align local land use and transportation planning to further achieve the State's GHG reduction goals. SB 375 requires regional transportation plans, developed by Metropolitan Planning Organizations (MPOs), to incorporate a "sustainable communities strategy" in their regional transportation plans (RTPs) that would achieve GHG emission reduction targets set by ARB. SB 375 also includes provisions for streamlined CEQA review for some infill projects such as transit-oriented development. SB 375 would be implemented over the next several years and the Metropolitan Transportation Commission's 2013 RTP would be its first plan subject to SB 375.

Senate Bill 97 (SB 97) required the Office of Planning and Research (OPR) to amend the state CEQA guidelines to address the feasible mitigation of GHG emissions or the effects of GHGs. In response, OPR amended the CEQA guidelines to provide guidance for analyzing GHG emissions. Among other changes to the CEQA Guidelines, the amendments add a new section to the CEQA Checklist (CEQA Guidelines Appendix G) to address questions regarding the project's potential to emit GHGs.

<sup>9</sup> Ibid.

The Bay Area Air Quality Management District (BAAQMD) is the primary agency responsible for air quality regulation in the nine county San Francisco Bay Area Air Basin (SFBAAB). As part of their role in air quality regulation, BAAQMD has prepared the CEQA air quality guidelines to assist lead agencies in evaluating air quality impacts of projects and plans proposed in the SFBAAB. The guidelines provide procedures for evaluating potential air quality impacts during the environmental review process consistent with CEQA requirements. On June 2, 2010, the BAAQMD adopted new and revised CEQA air quality thresholds of significance and issued revised guidelines that supersede the 1999 air quality guidelines. The 2010 CEQA Air Quality Guidelines provide for the first time CEQA thresholds of significance for greenhouse gas emissions. OPR's amendments to the CEQA Guidelines as well as BAAQMD's 2010 CEQA Air Quality Guidelines and thresholds of significance have been incorporated into this analysis accordingly.

The most common GHGs resulting from human activity are CO2, CH4, and N2O.<sup>10</sup> State law defines GHGs to also include hydrofluorocarbons, perfluorocarbons and sulfur hexafluoride. These latter GHG compounds are usually emitted in industrial processes, and therefore not applicable to the proposed project. Individual projects contribute to the cumulative effects of climate change by directly or indirectly emitting GHGs during construction and operational phases. Direct operational emissions include GHG emissions from new vehicle trips and area sources (natural gas combustion). Indirect emissions include emissions from electricity providers, energy required to pump, treat, and convey water, and emissions associated with landfill operations.

#### **Project Impact**

The proposed project would increase the activity by replacing a vacant lot with a mixed-use development that would result in additional vehicle trips and an increase in energy use. The development could also result in an increase in overall water usage which generates indirect emissions from the energy required to pump, treat and convey water. The development could also result in an increase in discarded landfill materials. Therefore, the proposed project would contribute to annual long-term increases in GHGs as a result of increased vehicle trips (mobile sources) and operations associated with energy use, water use and wastewater treatment, and solid waste disposal.

As discussed above, the BAAQMD has adopted CEQA thresholds of significance for projects that emit GHGs, one of which is a determination of whether the proposed project is consistent with a Qualified Greenhouse Gas Reduction Strategy, as defined in the 2010 CEQA Air Quality Guidelines. On August 12, 2010, the San Francisco Planning Department submitted a draft of the City and County of San Francisco's Strategies to Address Greenhouse Gas Emissions to the BAAQMD.<sup>11</sup> This document presents a comprehensive assessment of policies, programs and ordinances that collectively represent San Francisco's Qualified Greenhouse Gas Reduction Strategy in compliance with the BAAQMD's 2010 CEQA Air Quality Guidelines and thresholds of significance.

San Francisco's GHG reduction strategy identifies a number of mandatory requirements and incentives that have measurably reduced greenhouse gas emissions including, but not limited to, increasing the

Governor's Office of Planning and Research. *Technical Advisory-CEQA and Climate Change: Addressing Climate Change through California Environmental Quality Act (CEQA) Review.* June 19, 2008. Available at the Office of Planning and Research's website at: <a href="http://www.opr.ca.gov/ceqa/pdfs/june08-ceqa.pdf">http://www.opr.ca.gov/ceqa/pdfs/june08-ceqa.pdf</a>. Accessed March 3, 2010.

San Francisco Planning Department. Strategies to Address Greenhouse Gas Emissions in San Francisco. 2010. The final document is available online at: http://www.sfplanning.org/index.aspx?page=1570.

energy efficiency of new and existing buildings, installation of solar panels on building roofs, implementation of a green building strategy, adoption of a zero waste strategy, a construction and demolition debris recovery ordinance, a solar energy generation subsidy, incorporation of alternative fuel vehicles in the City's transportation fleet (including buses and taxis), and a mandatory composting ordinance. The strategy also identifies 42 specific regulations for new development that would reduce a project's GHG emissions.

San Francisco's climate change goals as are identified in the 2008 Greenhouse Gas Reduction Ordinance as follows:

- By 2008, determine the City's 1990 GHG emissions, the baseline level with reference to which target reductions are set;
- Reduce GHG emissions by 25 percent below 1990 levels by 2017;
- Reduce GHG emissions by 40 percent below 1990 levels by 2025; and
- Reduce GHG emissions by 80 percent below 1990 levels by 2050.

The City's 2017 and 2025 GHG reduction goals are more aggressive than the State's GHG reduction goals as outlined in AB 32, and consistent with the State's long-term (2050) GHG reduction goals. San Francisco's Strategies to Address Greenhouse Gas Emissions identifies the City's actions to pursue cleaner energy, energy conservation, alternative transportation and solid waste policies, and concludes that San Francisco's policies have resulted in a reduction in greenhouse gas emissions below 1990 levels, meeting statewide AB 32 GHG reduction goals. As reported, San Francisco's 1990 GHG emissions were approximately 8.26 million metric tons (MMT) CO2E and 2005 GHG emissions are estimated at 7.82 MMTCO2E, representing an approximately 5.3 percent reduction in GHG emissions below 1990 levels.

The BAAQMD reviewed San Francisco's Strategies to Address Greenhouse Gas Emissions and concluded that the strategy meets the criteria for a Qualified GHG Reduction Strategy as outlined in BAAQMD's CEQA Guidelines (2010) and stated that San Francisco's "aggressive GHG reduction targets and comprehensive strategies help the Bay Area move toward reaching the State's AB 32 goals, and also serve as a model from which other communities can learn." 12

Based on the BAAQMD's 2010 CEQA Air Quality Guidelines, projects that are consistent with San Francisco's Strategies to Address Greenhouse Gas Emissions would result in a less than significant impact with respect to GHG emissions. Furthermore, because San Francisco's strategy is consistent with AB 32 goals, projects that are consistent with San Francisco's strategy would also not conflict with the State's plan for reducing GHG emissions. As discussed in San Francisco's Strategies to Address Greenhouse Gas Emissions, new development and renovations/alterations for private projects and municipal projects are required to comply with San Francisco's ordinances that reduce greenhouse gas emissions. Applicable requirements are shown below in Table 4.

Letter from Jean Roggenkamp, BAAQMD, to Bill Wycko, San Francisco Planning Department. October 28, 2010. This letter is available online at: <a href="http://www.sfplanning.org/index.aspx?page=1570">http://www.sfplanning.org/index.aspx?page=1570</a>. Accessed November 12, 2010.

Table 4. Regulations Applicable to the Proposed Project

Regulation	Requirements	Project Compliance	Discussion
	Transportat	ion Sector	
Commuter Benefits Ordinance (San Francisco Environment Code, Section 421)	All employers of 20 or more employees must provide at least one of the following benefit programs:  1. A Pre-Tax Election consistent with 26 U.S.C. § 132(f), allowing employees to elect to exclude from taxable wages and compensation, employee commuting costs incurred for transit passes or vanpool charges, or  (2) Employer Paid Benefit whereby the employer supplies a transit pass for the public transit system requested by each Covered Employee or reimbursement for equivalent vanpool charges at least equal in value to the purchase price of the appropriate benefit, or  (3) Employer Provided Transit furnished by the employer at no cost to the employee in a vanpool or bus, or similar multi-passenger vehicle operated by or for the employer.	☐ Project Complies ☐ Not Applicable ☐ Project Does Not Comply	Using a rate of one employee per 350 square feet of retail; the proposed project's 1,861 sf of retail space would be expected to employ up to 6 people. Any employer of more than 20 employees would be subject to this ordinance; therefore, Section 421 of the Environment Code would not be applicable to the proposed project. If the "flex" units were used for retail, none would be expected to employ more than 2-3 people; therefore, Section 421 would not be applicable.
Emergency Ride Home Program	All persons employed in San Francisco are eligible for the emergency ride home program.	□ Project Complies     □ Not Applicable     □ Project Does Not     Comply	Retail leaseholders of the project would comply with the Emergency Ride Home Program by enrolling in the program, and complying with its provisions, either by paying travel expenses for employee emergencies, which would be reimbursable by the City, or by notifying employees of the program.
Transportation Management Programs (San Francisco Planning Code, Section 163)	Requires new buildings or additions over a specified size (buildings >25,000 sf or 100,000 sf depending on the use and zoning district) within certain zoning districts (including downtown and mixed-use districts in the City's eastern neighborhoods and south of market) to implement a Transportation Management Program and provide on-site transportation management brokerage services for the life of the building.	☐ Project Complies ☑ Not Applicable ☐ Project Does Not Comply	Section 163 applies to new office development of between 25,000 and 100,000 sf, depending on the district in which the development is located. The project does not include office uses and therefore Section 163 does not apply.
Transit Impact Development Fee (San Francisco Planning Code, Section 411)	Establishes the following fees for all commercial developments. Fees are paid to DBI and provided to SFMTA to improve local transit services.  Review Planning Code Section 411.3(a) for applicability.	□ Project Complies     □ Not Applicable     □ Project Does Not     Comply	Planning Code Section 411.3(e) identifies the City's Transit Impact Development Fee (TIDF) schedule, which levies retail space at \$10.00/sf. The proposed project would be subject to the TIDF, and the project sponsor would be required to pay \$10 per sf for the proposed retail space.
Jobs-Housing Linkage Program (San Francisco Planning Code Section 413)	The Jobs-Housing Program found that new large scale developments attract new employees to the City who require housing. The program is designed to provide housing for those new uses within San Francisco, thereby allowing employees to live close to their place of employment.  The program requires a developer to pay a fee or contribute land suitable for housing to a housing developer or pay an in-lieu fee.	☐ Project Complies ☐ Not Applicable ☐ Project Does Not Comply	Section 413 is applicable to projects that increase some commercial uses, including retail, by 25,000 net new square feet. The proposed project, with 1,861 sf of retail, would not be subject to Section 413.
Bicycle Parking in New and Renovated Commercial Buildings (San Francisco Planning Code, Section 155.4)	Professional Services:  (A) Where the gross square footage of the floor area is between 10,000-20,000 feet, 3 bicycle spaces are required.  (B) Where the gross square footage of the floor area is between 20,000-50,000 feet, 6 bicycle spaces are required.  (3)Where the gross square footage of the floor	☐ Project Complies ☑ Not Applicable ☐ Project Does Not Comply	The proposed project does not include any professional services, and would include 1,861 sf of retail use, less than the 25,000-sf threshold for retail use. Section 155.4 would not apply to the proposed project.

Regulation	Requirements	Project Compliance	Discussion
	area exceeds 50,000 square feet, 12 bicycle spaces are required. Retail Services:		·
	(A) Where the gross square footage of the floor area is between 25,000 square feet - 50,000 feet, 3 bicycle spaces are required.		
	(2) Where the gross square footage of the floor area is between 50,000 square feet- 100,000 feet, 6 bicycle spaces are required.		
	(3) Where the gross square footage of the floor area exceeds 100,000 square feet, 12 bicycle spaces are required.		
Bicycle parking in parking garages (San Francisco Planning Code, Section 155.2)	(C) Garages with more than 500 automobile spaces shall provide 25 spaces plus one additional space for every 40 automobile spaces over 500 spaces, up to a maximum of 50 bicycle parking spaces.	☐ Project Complies ☑ Not Applicable ☐ Project Does Not Comply	The proposed project would include parking ancillary to the residential and retail uses—it would not be considered a privately owned parking garage subject to Section 155.2. This requirement would not apply to the proposed project.
Bicycle parking in Residential Buildings (San Francisco Planning Code, Section 155.5)	(A) For projects up to 50 dwelling units, one Class 1 space for every 2 dwelling units.  (B) For projects over 50 dwelling units, 25 Class 1 spaces plus one Class 1 space for every 4 dwelling units over 50.	□ Project Complies     □ Not Applicable     □ Project Does Not     Comply	The proposed project, with 71 residential units, would be required to include 30 bicycle parking spaces. It would include 71 bicycle spaces, thereby complying with this requirement.
San Francisco Green Building Requirements (San Francisco Building Code, Chapter 13C.106.5 and 13C.5.106.5)	Requires New Large Commercial projects, New High-rise Residential projects and Commercial Interior projects to provide designated parking for low-emitting, fuel efficient, and carpool/van pool vehicles. Mark 8% of parking stalls for such vehicles.	☐ Project Complies ☐ Not Applicable ☐ Project Does Not Comply	The proposed project, at 6 stories, would not be considered a high-rise project, and these requirements would not apply.
Car Sharing Requirements (San Francisco Ptanning Code, Section 166)	New residential projects or renovation of buildings being converted to residential uses within most of the City's mixed-use and transitoriented residential districts are required to provide car share parking spaces.	□ Project Complies     □ Not Applicable     □ Project Does Not     Comply	With no commercial parking spaces provided by the proposed project, Table 166 of Section 166 does not require any car share spaces for the retail use. With 71 residential units, Section 166, Table 166 requires 1 car share space. The proposed project would provide 1 car share space, thereby complying with this requirement.
Parking requirements for San Francisco's Mixed- Use zoning districts (San Francisco Planning Code Section 151.1)	The Planning Code has established parking maximums for many of San Francisco's Mixed-Use districts.	□ Project Complies     □ Not Applicable     □ Project Does Not     Comply	Planning Code Section 151.1, Table 151.1, principally permits 0.75 parking spaces for residential units (≤ 2BR and 1,000 sf) in UMU districts; therefore 53 spaces for the proposed project. With 42-46 residential parking spaces, would comply with this requirement.
			Planning Code Section 151.1, Table 151.1, permits one retail parking space for retail uses of 1,500 sf; the proposed project's 1,861 sf of retail use would therefore be permitted one retail parking space. With no retail parking spaces proposed, the 2290-2298 project would comply with this requirement.
	Energy Effici	ency Sector	
San Francisco Green Building Requirements for Energy Efficiency (San Francisco Building Code, Chapter 13C.5.201.1.1)	New construction of non-residential buildings requires the demonstration of a 15% energy reduction compared to 2008 California Energy Code, Title 24, Part 6.	□ Project Complies     □ Not Applicable     □ Project Does Not     Comply	The proposed project would comply with the Green Building Requirements for Energy Efficiency; enforceable through the building permit process.
San Francisco Green Building Requirements for Energy Efficiency (LEED EA3, San Francisco Building Code, Chapter 13C.5.410.2)	For New Large Commercial Buildings - Requires Enhanced Commissioning of Building Energy Systems  For new large buildings greater than 10,000 square feet, commissioning shall be included in the design and construction to verify that the components meet the owner's or owner	□ Project Complies     □ Not Applicable     □ Project Does Not     Comply	The proposed project would comply with the Green Building Requirements for Energy Efficiency; enforceable through the building permit process.

Regulation	Requirements	Project Compliance	Discussion
	representative's project requirements.		
Commissioning of Building Energy Systems (LEED prerequisite, EAp1)	Requires Fundamental Commissioning for New High-rise Residential, Commercial Interior, Commercial and Residential Alteration projects	☐ Project Complies ☐ Not Applicable ☐ Project Does Not Comply	The proposed project, at 6 stories, would not be considered a high-rise project, and these requirements would not apply.
San Francisco Green Building Requirements for Energy Efficiency (San Francisco Building Code, Chapter 13C)	Commercial buildings greater than 5,000 sf will be required to be a minimum of 14% more energy efficient than Title 24 energy efficiency requirements. As of 2008 large commercial buildings are required to have their energy systems commissioned, and as of 2010, these large buildings are required to provide enhanced commissioning in compliance with LEED® Energy and Atmosphere Credit 3. Mid-sized commercial buildings are required to have their systems commissioned by 2009, with enhanced commissioning as of 2011.	□ Project Complies     □ Not Applicable     □ Project Does Not     Comply	The proposed project would comply with the Green Building Requirements for Energy Efficiency; enforceable through the building permit process.
San Francisco Green Building Requirements for Energy Efficiency (San Francisco Building Code, Chapter 13C)	Under the Green Point Rated system and in compliance with the Green Building Ordinance, all new residential buildings will be required to be at a minimum 15% more energy efficient than Title 24 energy efficiency requirements.	<ul><li>☑ Project Complies</li><li>☐ Not Applicable</li><li>☐ Project Does Not Comply</li></ul>	The proposed project would comply with the Green Building Requirements for Energy Efficiency; enforceable through the building permit process.
San Francisco Green Building Requirements for Stormwater Management (San Francisco Building Code, Chapter 13C) Or San Francisco Stormwater Management Ordinance (Public Works Code Article 4.2)	Requires all new development or redevelopment disturbing more than 5,000 square feet of ground surface to manage stormwater on-site using low impact design. Projects subject to the Green Building Ordinance Requirements must comply with either LEED® Sustainable Sites Credits 6.1 and 6.2, or with the City's Stormwater Management Ordinance and stormwater design guidelines.	□ Project Complies     □ Not Applicable     □ Project Does Not     Comply	The proposed project would be subject to the City's Stormwater ordinance and stormwater design guidelines; enforceable through the building permit process.
San Francisco Green Building Requirements for water efficient landscaping (San Francisco Building Code, Chapter 13C)	All new commercial buildings greater than 5,000 square feet are required to reduce the amount of potable water used for landscaping by 50%.	☐ Project Complies ☐ Not Applicable ☐ Project Does Not Comply	The proposed project would include approximately 1,861 sf of retail space; therefore these requirements would not be applicable.
San Francisco Green Building Requirements for water use reduction (San Francisco Building Code, Chapter 13C)	All new commercial buildings greater than 5,000 sf are required to reduce the amount of potable water used by 20%.	☐ Project Complies ☐ Not Applicable ☐ Project Does Not Comply	The proposed project would include approximately 1,861 sf of retail space; therefore these requirements would not be applicable.
Indoor Water Efficiency (San Francisco Building Code, Chapter 13C sections 13C.5.103.1.2, 13C.4.103.2.2,13C.303.2. )	If meeting a LEED Standard; Reduce overall use of potable water within the building by a specified percentage – for showerheads, lavatories, kitchen faucets, wash fountains, water closets and urinals.  New large commercial and New high rise residential buildings must achieve a 30% reduction.  Commercial interior, commercial alternation and residential alteration should achieve a 20% reduction below UPC/IPC 2006, et al.  If meeting a GreenPoint Rated Standard: Reduce overall use of potable water within the building by 20% for showerheads, lavatories, kitchen faucets, wash fountains, water closets and urinals.	⊠ Project Complies     □ Not Applicable     □ Project Does Not     Comply	The proposed project would comply with Indoor Water Efficiency requirements; enforceable through the building permit process.
San Francisco Water Efficient Irrigation	Projects that include 1,000 square feet (sf) or more of new or modified landscape are subject to this ordinance, which requires that landscape	☑ Project Complies ☑ Not Applicable	The proposed project, with a 2,955-sf rear yard at the podium level, would be required to comply with the Tier 2 of the Water Efficient Imigation

Regulation	Requirements	Project Compliance	Discussion
Ordinance	projects be installed, constructed, operated, and maintained in accordance with rules adopted by the SFPUC that establish a water budget for outdoor water consumption.  Tier 1: 1,000 sf <= project landscape < 2,500 sf Tier 2: Project landscape area is greater than or equal to 2,500 sf. Note; Tier 2 compliance requires the services of landscape professionals.  See the SFPUC Web site for information regarding exemptions to this requirement.  www.sfwater.org/landscape	Project Does Not Comply	ordinance; enforceable through the building permit process.
Commercial Water Conservation Ordinance (San Francisco Building Code, Chapter 13A)	Requires all existing commercial properties undergoing tenant improvements to achieve the following minimum standards:  1. All showerheads have a maximum flow of 2.5 gallons per minute (gpm)  2. All showers have no more than one showerhead per valve  3. All faucets and faucet aerators have a maximum flow rate of 2.2 gpm  4. All Water Closets (toilets) have a maximum rated water consumption of 1.6 gallons per flush (gpf)  5. All urinals have a maximum flow rate of 1.0 gpf  6. All water leaks have been repaired.	☐ Project Complies ☑ Not Applicable ☐ Project Does Not Comply	The existing building would be demolished and would not include tenant improvements. This requirement would not apply.
Residential Water Conservation Ordinance (San Francisco Building Code, Housing Code, Chapter 12A)	Requires all residential properties (existing and new), prior to sale, to upgrade to the following minimum standards:  1. All showerheads have a maximum flow of 2.5 gallons per minute (gpm)  2. All showers have no more than one showerhead per valve  3. All faucets and faucet aerators have a maximum flow rate of 2.2 gpm  4. All Water Closets (toilets) have a maximum rated water consumption of 1.6 gallons per flush (gpf)  5. All urinals have a maximum flow rate of 1.0 gpf  6. All water leaks have been repaired.  Although these requirements apply to existing buildings, compliance must be completed through the Department of Building Inspection, for which a discretionary permit (subject to CEQA) would be issued.	□ Project Complies     □ Not Applicable     □ Project Does Not     Comply	The proposed project would comply with the residential water conservation ordinance; enforceable through the building permit process.
Residential Energy Conservation Ordinance (San Francisco Building Code, San Francisco Housing Code, Chapter 12)	Requires all residential properties to provide, prior to sale of property, certain energy and water conservation measures for their buildings: attic insulation; weather-stripping all doors leading from heated to unheated areas; insulating hot water heaters and insulating hot water pipes; installing low-flow showerheads; caulking and sealing any openings or cracks in the building's exterior; insulating accessible heating and cooling ducts; installing low-flow water-tap aerators; and installing or retrofitting toilets to make them low-flush. Apartment buildings and hotels are also required to insulate steam and hot water pipes and tanks, clean and tune their boilers, repair boiler leaks, and install a time-clock on the burner.  Although these requirements apply to existing buildings, compliance must be completed	□ Project Complies     □ Not Applicable     □ Project Does Not     Comply	The proposed project would comply with the residential energy conservation ordinance.

Regulation	Requirements	Project Compliance	Discussion
	through the Department of Building Inspection, for which a discretionary permit (subject to CEQA) would be issued.		
	Renewable En	ergy Sector	
San Francisco Green Building Requirements for renewable energy (San Francisco Building Code, Chapter 13C)	As of 2012, all new large commercial buildings are required to either generate 1% of energy onsite with renewables, or purchase renewable energy credits pursuant to LEED® Energy and Atmosphere Credits 2 or 6, or achieve an additional 10% beyond Title 24 2008.  Credit 2 requires providing at least 2.5% of the buildings energy use from on-site renewable sources. Credit 6 requires providing at least 35% of the building's electricity from renewable	<ul><li>☒ Project Complies</li><li>☐ Not Applicable</li><li>☐ Project Does Not Comply</li></ul>	The proposed project would comply with the Green Building Requirements for Renewable Energy; enforceable through the building permit process.
	energy contracts.		
	Waste Reduc	tion Sector	
Mandatory Recycling and Composting Ordinance (San Francisco Environment Code, Chapter 19) and San Francisco Green Building	All persons in San Francisco are required to separate their refuse into recyclables, compostables and trash, and place each type of refuse in a separate container designated for disposal of that type of refuse.  Pursuant to Section 1304C.0.4 of the Green	□ Project Complies     □ Not Applicable     □ Project Does Not     Comply	The proposed project would be required to comply. Enforceable through the building permit process.
Requirements for solid waste (San Francisco Building Code, Chapter 13C)	Building Ordinance, all new construction, renovation and alterations subject to the ordinance are required to provide recycling, composting and trash storage, collection, and loading that is convenient for all users of the building.		
San Francisco Green Building Requirements for construction and demolition debris recycling (San Francisco Building Code, Chapter 13C)	Projects proposing demolition are required to divert at least 75% of the project's construction and demolition debris to recycling.	⊠ Project Complies     Not Applicable     Project Does Not     Comply	The proposed project would be required to comply. Enforceable through the building permit process.
San Francisco Construction and Demolition Debris Recovery Ordinance (San Francisco Environment Code, Chapter 14)	Requires that a person conducting full demolition of an existing structure to submit a waste diversion plan to the Director of the Environment which provides for a minimum of 65% diversion from landfill of construction and demolition debris, including materials source separated for reuse or recycling.	□ Project Complies     □ Not Applicable     □ Project Does Not     Comply	The proposed project would be required to comply. Enforceable through the building permit process.
	Environment/Con	servation Sector	
Street Tree Planting Requirements for New Construction (San Francisco Planning Code Section 138.1)	Planning Code Section 138.1 requires new construction, significant alterations or relocation of buildings within many of San Francisco's zoning districts to plant on 24-inch box tree for every 20 feet along the property street frontage.	□ Project Complies     □ Not Applicable     □ Project Does Not     Comply	The proposed project would include street trees planted in accordance with <i>Planning Code</i> Section 428.
Light Pollution Reduction (San Francisco Building Code, Chapter 13C5.106.8)	For nonresidential projects, comply with lighting power requirements in CA Energy Code, CCR Part 6. Requires that lighting be contained within each source. No more than .01 horizontal lumen footcandles 15 feet beyond site, or meet LEED credit SSc8.	□ Project Complies     □ Not Applicable     □ Project Does Not     Comply	The proposed project would be required to comply. Enforceable through the building permit process.
Construction Site Runoff Pollution Prevention for New Construction (San Francisco Building Code, Chapter 13C)	Construction Site Runoff Pollution Prevention requirements depend upon project size, occupancy, and the location in areas served by combined or separate sewer systems.  Projects meeting a LEED® standard must prepare an erosion and sediment control plan	□ Project Complies     □ Not Applicable     □ Project Does Not     Comply	The proposed project would be required to comply. Enforceable through the building permit process.

Regulation	Requirements	Project Compliance	Discussion
<u> </u>	Other local requirements may apply regardless of whether or not LEED® is applied such as a stormwater soil loss prevention plan or a Stormwater Pollution Prevention Plan (SWPPP). See the SFPUC Web site for more information: www.sfwater.org/CleanWater		
Enhanced Refrigerant Management (San Francisco Building Code, Chapter 13C.5.508.1.2)	All new large commercial buildings must not install equipment that contains chlorofluorocarbons (CFCs) or halons.	☐ Project Complies ☐ Not Applicable ☐ Project Does Not Comply	The proposed project would be in compliance with the Enhanced Refrigerant Management requirements.
Low-emitting Adhesives, Sealants, and Caulks (San Francisco Building Code, Chapters 13C.5.103.1.9, 13C.5.103.4.2, 13C.5.103.3.2, 13C.5.103.2.2, 13C.504.2.1)	If meeting a LEED Standard: Adhesives and sealants (VOCs) must meet SCAQMD Rule 1168 and aerosol adhesives must meet Green Seal standard GS-36. (Not applicable for New High Rise residential) If meeting a GreenPoint Rated Standard: Adhesives and sealants (VOCs) must meet SCAQMD Rule 1168.	<ul> <li>☑ Project Complies</li> <li>☐ Not Applicable</li> <li>☐ Project Does Not Comply</li> </ul>	The proposed project would be required to comply. Enforceable through the building permit process.
Low-emitting materials (San Francisco Building Code, Chapters 13C.4. 103.2.2,	For Small and Medium-sized Residential Buildings - Effective January 1, 2011 meet GreenPoint Rated designation with a minimum of 75 points.  For New High-Rise Residential Buildings - Effective January 1, 2011 meet LEED Silver Rating or GreenPoint Rated designation with a minimum of 75 points.  For Alterations to residential buildings submit documentation regarding the use of low-emitting materials.  If meeting a LEED Standard: For adhesives and sealants (LEED credit EQ4.1), paints and coatings (LEED credit EQ4.2), and carpet systems (LEED credit EQ4.3), where applicable.  If meeting a GreenPoint Rated Standard: Meet the GreenPoint Rated Multifamily New Home Measures for low-emitting adhesives and sealants, paints and coatings, and carpet systems,	□ Project Complies     □ Not Applicable     □ Project Does Not     Comply	The proposed project would be required to comply. Enforceable through the building permit process.
Low-emitting Paints and Coatings (San Francisco Building Code, Chapters 13C.5.103.1.9, 13C.5.103.4.2, 13C.5.103.3.2, 13C.5.103.2.2 13C.5.04.2.2 through 2.4)	If meeting a LEED Standard: Architectural paints and coatings must meet Green Seal standard GS-11, anti-corrosive paints meet GC-03, and other coatings meet SCAQMD Rule 1113. (Not applicable for New High Rise residential) If meeting a GreenPoint Rated Standard: Interior wall and ceiling paints must meet <50 grams per liter VOCs regardless of sheen. VOC Coatings must meet SCAQMD Rule 1113.	□ Project Complies     □ Not Applicable     □ Project Does Not     Comply	The proposed project would be required to comply. Enforceable through the building permit process.
Low-emitting Flooring, including carpet (San Francisco Building Code, Chapters 13C.5.103.1.9, 13C.5.103.4.2, 13C.5.103.3.2, 13C.5.103.2.2, 13C.5.4.3 and 13C.4.504.4)	If meeting a LEED Standard: Hard surface flooring (vinyl, linoleum, laminate, wood, ceramic, and/or rubber) must be Resilient Floor Covering Institute FloorScore certified; carpet must meet the Carpet and Rug Institute (CRI) Green Label Plus; Carpet cushion must meet CRI Green Label; carpet adhesive must meet LEED EQc4.1. (Not applicable for New High Rise residential) If meeting a GreenPoint Rated Standard: Carpet systems, carpet cushions, carpet	□ Project Complies     □ Not Applicable     □ Project Does Not     Comply	The proposed project would be required to comply. Enforceable through the building permit process.

Regulation	Requirements	Project Compliance	Discussion
	adhesives, and at least 50% of resilient flooring must be low-emitting		
Low-emitting Composite Wood (San Francisco Building Code, Chapters 13C.5.103.1.9, 13C.5.103.4.2, 13C.5.103.3.2, 13C.5.103.2.2 and 13C.4.504.5)	If meeting a LEED Standard: Composite wood and agrifiber must not contain added urea-formaldehyde resins and must meet applicable CARB Air Toxics Control Measure. If meeting a GreenPoint Rated Standard: Must meet applicable CARB Air Toxics Control Measure formaldehyde limits for composite wood.	<ul><li>☑ Project Complies</li><li>☐ Not Applicable</li><li>☐ Project Does Not Comply</li></ul>	The proposed project would be required to comply. Enforceable through the building permit process.
Wood Burning Fireplace Ordinance (San Francisco Building Code, Chapter 31, Section 3102.8)	Bans the installation of wood burning fire places except for the following:  Pellet-fueled wood heater  EPA approved wood heater  Wood heater approved by the Northern Sonoma Air Pollution Control District	☐ Project Complies ☐ Not Applicable ☐ Project Does Not Comply	
Regulation of Diesel Backup Generators (San Francisco Health Code, Article 30)	Requires (among other things):  All diesel generators to be registered with the Department of Public Health  All new diesel generators must be equipped with the best available air emissions control technology.	<ul><li>☑ Project Complies</li><li>☐ Not Applicable</li><li>☐ Project Does Not Comply</li></ul>	The proposed project would be required to comply with Article 30 of the San Francisco Health Code.

Depending on a proposed project's size, use, and location, a variety of controls are in place to ensure that a proposed project would not impair the State's ability to meet statewide GHG reduction targets outlined in AB 32, nor impact the City's ability to meet San Francisco's local GHG reduction targets. Given that: (1) San Francisco has implemented regulations to reduce greenhouse gas emissions specific to new construction and renovations of private developments and municipal projects; (2) San Francisco's sustainable policies have resulted in the measured success of reduced greenhouse gas emissions levels; (3) San Francisco has met and exceeded AB 32 greenhouse gas reduction goals for the year 2020; (4) current and probable future state and local greenhouse gas reduction measures will continue to reduce a project's contribution to climate change; and (5) San Francisco's Strategies to Address Greenhouse Gas Emissions meet BAAQMD's requirements for a Qualified GHG Reduction Strategy, projects that are consistent with San Francisco's regulations would not contribute significantly to global climate change. The proposed project would be required to comply with these requirements, and was determined to be consistent with San Francisco's Strategies to Address Greenhouse Gas Emissions.<sup>13</sup>

In addition, the project site is located within the Central Waterfront Area Plan analyzed under the Eastern Neighborhoods Rezoning EIR. The Eastern Neighborhoods Rezoning EIR assessed the GHG emissions that could result from rezoning of the Central Waterfront Area Plan under the three rezoning options. The Eastern Neighborhoods Rezoning Options A, B and C are anticipated to result in GHG emissions on the order of 4.2, 4.3 and 4.5 metric tons of carbon dioxide equivalents (CO2E)<sup>14</sup> per service population<sup>15</sup>,

Morgan Gillespie, During Associates, Greenhouse Gas Analysis: Compliance Checklist for 2290-2298 Third Street, June 12, 2013. This document is available for public review at the San Francisco Planning Department, 1650 Mission Street, Suite 400, as part of Case No. 2005.0408E.

Greenhouse gas emissions are typically measured in CO<sub>2</sub>E, or carbon dioxide equivalents. This common metric allows for the inclusion of the global warming potential of other greenhouse gases. Land use project's, such as this, may also include emissions from methane (CH<sub>4</sub>) and nitrous oxide (N<sub>2</sub>O), therefore greenhouse gas emissions are typically reported at CO<sub>2</sub>E.

respectively. <sup>16</sup> The Eastern Neighborhoods EIR concluded that the resulting GHG emissions from the three options analyzed in the Eastern Neighborhoods Area Plans would be less than significant. The Eastern Neighborhoods EIR adequately addressed greenhouse gas emissions and the resulting emissions were determined to be less than significant. Therefore, the project would not result in any significant impacts related to GHG emissions.

As such, the proposed project would result in a less than significant impact with respect to GHG emissions.

### **Cumulative Impact**

The Eastern Neighborhoods EIR did not identify a significant unavoidable cumulative GHG impact. Therefore, the proposed project would not contribute to such an impact.

Topics:		Sig. Impact Identified in FEIR	Project Contributes to Sig. Impact Identified in FEIR	Project Has Sig. Peculiar impact	LTS/No impact
9.	WIND AND SHADOW—Would the project:				
a)	Alter wind in a manner that substantially affects public areas?				$\boxtimes$
b)	Create new shadow in a manner that substantially affects outdoor recreation facilities or other public areas?	$\boxtimes$			⋈

#### Wind

#### **Project Impact**

No significant impacts related to wind were anticipated to result from the implementation of the Eastern Neighborhoods Rezoning and Area Plans. Specific projects within Eastern Neighborhoods require analysis of wind impacts where deemed necessary. Thus, wind impacts were determined not to be significant in the Eastern Neighborhoods Initial Study and were not analyzed in the Eastern Neighborhoods FEIR. No mitigation measures relative to wind impacts were identified in the Eastern Neighborhoods FEIR.

Based on the height and location of the proposed 68-foot-tall building, the proposed project does not have the potential to cause significant changes to the wind environment in pedestrian areas adjacent or near

<sup>15</sup> SP= Service Population. Service population is the equivalent of total number of residents + employees.

Greenhouse Gas Analyses for Community Plan Exemptions in Eastern Neighborhoods. April 20, 2010. Memorandum from Jessica Range, MEA to MEA staff. This memorandum provides an overview of the GHG analysis conducted for the Eastern Neighborhoods Rezoning EIR and provides an analysis of the emissions using a service population metric.

the project site. As a result, the proposed project would not have any significant wind impacts, either individually or cumulatively.

## **Cumulative Impact**

The Eastern Neighborhoods EIR did not identify a significant unavoidable cumulative wind impact. Therefore, the proposed project would not contribute to such an impact.

Shadow	
Please see Certificate of Determination for discussion of this topic	٠.

Тор	ics:	Sig. Impact Identified in FEIR	Project Contributes to Sig. Impact Identified in FEIR	Project Has Sig. Peculiar Impact	LTS/No Impact
10.	RECREATION—Would the project:				
a)	Increase the use of existing neighborhood and regional parks or other recreational facilities such that substantial physical deterioration of the facilities would occur or be accelerated?				×
b)	Include recreational facilities or require the construction or expansion of recreational facilities that might have an adverse physical effect on the environment?				⊠
c)	Physically degrade existing recreational resources?				$\boxtimes$

#### **Project Impact**

The Eastern Neighborhoods FEIR concluded that the Eastern Neighborhoods Rezoning and Area Plans would not result in substantial or accelerated deterioration of existing recreational resources or require the construction or expansion of recreational facilities that may have an adverse effect on the environment. No mitigation measures related to recreational resources were identified in the Eastern Neighborhoods FEIR.

The proposed project would provide approximately 8,767 sf of on-site open space for passive recreational use for project residents through a combination of a podium-level rear yard and several interconnected roof decks. The project location is served by the following existing parks/open spaces: Esprit Park (about 0.1 miles away); Woods Yard Park (about 0.2 miles away); Pennsylvania Garden (about 0.3 miles away); Agua Vista Park (about 0.3 miles away); Progress Park (about 0.5 miles away); and Warm Water Cove Park (about 0.6 miles away).

With the proposed addition of 71 dwelling units, the proposed project would be expected to generate minimal additional demand for recreational facilities. The increase in demand would be to some extent

offset by the proposed on-site open space, and would not be in excess of amounts expected and provided for in the area and the City as a whole. The additional use of the recreational facilities would be relatively minor compared with the existing use, and therefore the proposed project would not result in substantial physical deterioration of existing recreational resources. Thus, the proposed project would not result in significant impacts, either individually or cumulatively, in regard to recreation facilities, nor require the construction or expansion of public recreation facilities.

## **Cumulative Impact**

The Eastern Neighborhoods EIR did not identify a significant unavoidable cumulative recreation impact. Therefore, the proposed project would not contribute to such an impact.

Тор	ics:	Sig. Impact Identified in FEIR	Project Contributes to Sig. Impact Identified in FEIR	Project Has Sig. Peculiar Impact	LTS/No Impact
11.	UTILITIES AND SERVICE SYSTEMS— Would the project:				
a)	Exceed wastewater treatment requirements of the applicable Regional Water Quality Control Board?				
b)	Require or result in the construction of new water or wastewater treatment facilities or expansion of existing facilities, the construction of which could cause significant environmental effects?				⋈
c)	Require or result in the construction of new storm water drainage facilities or expansion of existing facilities, the construction of which could cause significant environmental effects?				⊠
d)	Have sufficient water supply available to serve the project from existing entitlements and resources, or require new or expanded water supply resources or entitlements?				⊠
e).	Result in a determination by the wastewater treatment provider that would serve the project that it has inadequate capacity to serve the project's projected demand in addition to the provider's existing commitments?				⊠
f)	Be served by a landfill with sufficient permitted capacity to accommodate the project's solid waste disposal needs?				$\boxtimes$
g)	Comply with federal, state, and local statutes and regulations related to solid waste?				$\boxtimes$

## **Project Impact**

The Eastern Neighborhoods Initial Study analyzed growth projections and determined that the programmatic impacts on the provision of water, wastewater collection, and treatment, and solid waste

collection and disposal would not be significant. No mitigation measures with respect to utilities and service systems were identified in the Eastern Neighborhoods FEIR. The proposed project would not exceed wastewater treatment requirements of the Regional Water Quality Control Board (RWQCB) and would not require the construction of new wastewater/storm water treatment facilities or expansion of existing ones. The proposed project would have sufficient water supply available from existing entitlement, and solid waste generated by project construction and operation would not result in the landfill exceeding its permitted capacity, and the project would not result in a significant solid waste generation impact. Utilities and service systems would not be adversely affected by the project, individually or cumulatively, and no significant impact would ensue.

The project would be subject to the City's Stormwater Management Ordinance, which requires the project to maintain or reduce the existing volume and rate of stormwater runoff discharged from the site. To achieve this, the project would implement and install appropriate stormwater management systems that retain runoff on site, promote stormwater reuse, and limit site discharges entering the combined sewer collection system. This, in turn, would limit the incremental demand on both the collection system and wastewater facilities resulting from stormwater discharges, and minimize the potential need for expanding or construction new facilities. Thus, the project would not require or result in the construction of new stormwater drainage facilities or expansion of existing facilities, the construction of which would cause significant environmental effects.

The proposed project would not result in new, peculiar environmental effects, or effects of greater severity than were already considered in the Eastern Neighborhoods FEIR.

## **Cumulative Impact**

The Eastern Neighborhoods EIR did not identify a significant unavoidable utilities and service systems impact. Therefore, the proposed project would not contribute to such an impact.

Тор	ics:	Sig. Impact Identified in FEIR	Project Contributes to Sig. Impact Identified in FEIR	Project Has Sig. Peculiar Impact	LTS/No Impact
12.	PUBLIC SERVICES— Would the project:				
a)	Result in substantial adverse physical impacts associated with the provision of, or the need for, new or physically altered governmental facilities, the construction of which could cause significant environmental impacts, in order to maintain acceptable service ratios, response times, or other performance objectives for any public services such as fire protection, police protection, schools, parks, or other services?				⊠

## **Project Impact**

The Eastern Neighborhoods Initial Study analyzed growth projections and determined that the programmatic impacts on public services such as fire protection, police protection, and public schools would not be significant. No mitigation measures related to public services were identified in the Eastern Neighborhoods FEIR. Impacts on parks are discussed under Topics 9 (Wind and Shadow) and 10 (Recreation).

The proposed project would not substantially increase demand for police or fire protection services and would not necessitate new school facilities in San Francisco. The proposed project would not result in a significant impact to public services. The proposed project would not result in new, peculiar environmental effects, or effects of greater severity than were already considered in the Eastern Neighborhoods FEIR with respect to public services.

## **Cumulative Impact**

The Eastern Neighborhoods EIR did not identify a significant unavoidable public services impact. Therefore, the proposed project would not contribute to such an impact.

Тор	ics:	Sig. Impact Identified in FEIR	Project Contributes to Sig. Impact Identified in FEIR	Project Has Sig. Peculiar Impact	LTS/No Impact
13.	BIOLOGICAL RESOURCES— Would the project:				
a)	Have a substantial adverse effect, either directly or through habitat modifications, on any species identified as a candidate, sensitive, or special-status species in local or regional plans, policies, or regulations, or by the California Department of Fish and Game or U.S. Fish and Wildlife Service?	· 🗖			⊠
b)	Have a substantial adverse effect on any riparian habitat or other sensitive natural community identified in local or regional plans, policies, regulations or by the California Department of Fish and Game or U.S. Fish and Wildlife Service?			, <b>□</b>	
c)	Have a substantial adverse effect on federally protected wetlands as defined by Section 404 of the Clean Water Act (including, but not limited to, marsh, vernal pool, coastal, etc.) through direct removal, filling, hydrological interruption, or other means?				
d)	Interfere substantially with the movement of any native resident or migratory fish or wildlife species or with established native resident or migratory wildlife corridors, or impede the use of native wildlife nursery sites?				
e)	Conflict with any local policies or ordinances protecting biological resources, such as a tree preservation policy or ordinance?				

Тој	pics:	Sig. Impact Identified in FEIR	Sig. Impact Identified in FEIR	Project Has Sig. Peculiar Impact	LTS/No Impact
f)	Conflict with the provisions of an adopted Habitat Conservation Plan, Natural Community Conservation Plan, or other approved local, regional, or state habitat conservation plan?				×

## **Project Impact**

The Eastern Neighborhoods FEIR found that there would be no significant impact on biological resources. The project site, containing a vacant formerly commercial structure, is located in a developed urban area which does not support or provide habitat for any known rare or endangered wildlife species, animal, or plant life or habitat, and would not interfere with any resident or migratory species. The project site is almost entirely covered with impervious surfaces. There are a total of four "non-protected" trees and other vegetation along the rear lot line near the northwest corner of the project site, all which would be removed as part of the project. There are two protected street trees along Third Street adjacent to the project site that would either be protected or replaced as part of the proposed project.

The proposed project would result in less-than-significant impacts on sensitive species, special status species, native or migratory fish species, or wildlife species. The San Francisco Planning Department, Department of Building Inspection (DBI), and Department of Public Works (DPW) have established guidelines to ensure that legislation adopted by the Board of Supervisors governing the protection of trees is implemented. The DPW Code Section 8.02-8.11 requires disclosure and protection of Landmark, Significant, and Street trees, collectively referred to as "protected trees," located on private and public property. Landmark Trees, having the highest level of protection, are trees that meet certain criteria for age, size, shape, species, location, historical association, visual quality, or other contribution to the city's character and that have been found worthy of Landmark status after public hearings at both the Urban Forestry Council and the Board of Supervisors. Significant trees are trees either on property under the jurisdiction of the DPW, or on privately owned land within 10 feet of the public-right-of-way, which are greater than 20 feet in height or which meet other criteria. DPW requires adjacent street trees be protected during construction, replaced if damaged, and additional street trees be added as feasible. The final number and placement requirements of additional street trees and required street tree protection during construction would be subject to review and approval by DPW. The four "non-protected" trees on the project site would be removed; however they are not within 10 feet of the public right-of-way and are not subject to Sections 802.-8.11. The proposed project would comply with Sections 8.02-8.11 and DPW requirements.

The project would include protection or replacement of the existing street trees and new street trees along Third and 20th Streets in compliance with Planning Code Section 138.1, which addresses requirements for improvements of the public right-of-way associated with development projects. As a result, the project would not conflict with any local policies or ordinances protecting trees and would not result in significant impacts on migratory birds.

The San Francisco Board of Supervisors adopted Standards for Bird-Safe Buildings, Planning Code Section 139, on July 14, 2011.<sup>17</sup> The Standards for Bird-Safe Buildings include guidelines for use and types of glass and façade treatments, wind generators and grates, and lighting treatments. The standards impose requirements for both location-related hazards and feature related hazards. The proposed project would be subject to the Standards for Bird-Safe Buildings, and therefore it would not result in significant impacts on birds.

In light of the above, the proposed project would not result in significant impacts with respect to biological resources.

### **Cumulative Impact**

The Eastern Neighborhoods EIR did not identify a significant unavoidable biological resources impact. Therefore, the proposed project would not contribute to such an impact.

Тор	ics:	Sig. Impact Identified in FEIR	Project Contributes to Sig. Impact Identified in FEIR	Project Has Sig. Peculiar Impact	LTS/No Impact
14.	GEOLOGY AND SOILS— Would the project:				
a)	Expose people or structures to potential substantial adverse effects, including the risk of loss, injury, or death involving:				
	i) Rupture of a known earthquake fault, as delineated on the most recent Alquist-Priolo Earthquake Fault Zoning Map issued by the State Geologist for the area or based on other substantial evidence of a known fault? (Refer to Division of Mines and Geology Special Publication 42.)				⊠
	ii) Strong seismic ground shaking?				
	iii) Seismic-related ground failure, including liquefaction?				⊠
	iv) Landslides?				$\boxtimes$
b)	Result in substantial soil erosion or the loss of topsoil?				
c)	Be located on geologic unit or soil that is unstable, or that would become unstable as a result of the project, and potentially result in on- or off-site landslide, lateral spreading, subsidence, liquefaction, or collapse?				⋈
d)	Be located on expansive soil, as defined in Table 18-1-B of the Uniform Building Code, creating substantial risks to life or property?				$\boxtimes$

San Francisco Planning Department. *Standards for Bird-Safe Buildings*, Adopted on July 14, 2011. Available online at: <a href="http://www.sf-planning.org/index.aspx?page=2506">http://www.sf-planning.org/index.aspx?page=2506</a>. Accessed June 26, 2013.

			Project Contributes to				
Top	pics:	Sig. Impact Identified in FEIR		Project Has Sig. Peculiar Impact	LTS/No Impact		
e)	Have soils incapable of adequately supporting the use of septic tanks or alternative wastewater disposal systems where sewers are not available for the disposal of wastewater?						
f)	Change substantially the topography or any unique geologic or physical features of the site?				⊠		

#### **Project Impact**

The Eastern Neighborhoods EIR Initial Study concluded that the Eastern Neighborhoods Rezoning Plan would indirectly increase the population that would be subject to an earthquake, including seismically induced groundshaking, liquefaction, and landslides. The Initial Study also noted that new development is generally safer than comparable older development due to improvements in building codes and construction techniques. Compliance with applicable codes and recommendations made in project-specific geotechnical analyses would not eliminate earthquake risks, but would reduce them to an acceptable level, given the seismically active characteristics of the Bay Area. Thus, the Initial Study concluded that the program would not result in significant impacts with regard to geology, and no mitigation measures were identified in the Eastern Neighborhoods FEIR.

The project would involve excavation to a maximum depth of approximately 11 feet 10 inches over a portion of the site and excavation of approximately for the mechanical parking stackers and excavation of approximately to 3,598 cubic yards of soil. The completed project would not alter the overall topography of the site. The final building plans would be reviewed by the Department of Building Inspection (DBI). During DBI's review of building permits for the project site, they would require the preparation of a geotechnical report pursuant to the State Seismic Hazards Mapping Act. In addition, DBI could require that additional site-specific soils report(s) be prepared in conjunction with permit applications, as needed. In reviewing building plans, the DBI refers to a variety of information sources to determine existing hazards and assess requirements for project mitigation measures. Sources reviewed include maps of Special Geologic Study Areas and known landslide areas in San Francisco as well as the building inspectors' working knowledge of areas of special geologic concern. Potential geologic hazards would be mitigated during the permit review process through these measures. To ensure compliance with all Building Code provisions regarding structure safety, when DBI reviews the geotechnical report and building plans for a proposed project, they will determine the adequacy of necessary engineering and design features. Therefore, potential damage to structures from geologic hazards on the project site would be avoided through the DBI requirement for a geotechnical report and review of the building permit application pursuant to DBI implementation of the Building Code.

The proposed project would not result in a significant effect related to geology.

#### **Cumulative Impact**

The Eastern Neighborhoods EIR did not identify a significant unavoidable geology and soils impact. Therefore, the proposed project would not contribute to such an impact.

		Sig. Impact Identified in	Project Contributes to Sig. Impact Identified in	Project Has Sig. Peculiar	LTS/No
Тор	ics:	FEIR	FEIR	Impact	Impact
15.	HYDROLOGY AND WATER QUALITY— Would the project:				
a)	Violate any water quality standards or waste discharge requirements?				
b)	Substantially deplete groundwater supplies or interfere substantially with groundwater recharge such that there would be a net deficit in aquifer volume or a lowering of the local groundwater table level (e.g., the production rate of pre-existing nearby wells would drop to a level which would not support existing land uses or planned uses for which permits have been granted)?				⊠
c)	Substantially alter the existing drainage pattern of the site or area, including through the alteration of the course of a stream or river, in a manner that would result in substantial erosion of siltation on- or off-site?				⊠
d)	Substantially alter the existing drainage pattern of the site or area, including through the alteration of the course of a stream or river, or substantially increase the rate or amount of surface runoff in a manner that would result in flooding on- or off-site?				
e)	Create or contribute runoff water which would exceed the capacity of existing or planned stormwater drainage systems or provide substantial additional sources of polluted runoff?				⊠
f)	Otherwise substantially degrade water quality?				⋈
g)	Place housing within a 100-year flood hazard area as mapped on a federal Flood Hazard Boundary or Flood Insurance Rate Map or other authoritative flood hazard delineation map?				⊠
h)	Place within a 100-year flood hazard area structures that would impede or redirect flood flows?				
i)	Expose people or structures to a significant risk of loss, injury or death involving flooding, including flooding as a result of the failure of a levee or dam?				⊠
j)	Expose people or structures to a significant risk of loss, injury or death involving inundation by seiche, tsunami, or mudflow?				×

#### **Project Impact**

The Eastern Neighborhoods Initial Study evaluated population increases on the combined sewer system and the potential for combined sewer outflows, and concluded that programmatic effects related to hydrology and water quality would not be significant. No mitigation measures relative to hydrology and water quality were identified in the Eastern Neighborhoods FEIR.

In 2007, the Federal Emergency Management Agency (FEMA) issued preliminary Flood Insurance Rate Maps (FIRMs) for review and comment by the City. <sup>18</sup> The preliminary FIRMs identify: 1) Special Flood Hazard Areas (SFHAs), areas that are subject to inundation during a flood having a one-percent chance of occurrence in a given year (also known as a "base flood" or "100-year flood"); 2) Zone A (areas of coastal flooding with no wave hazard; or waves less than three feet in height); and 3) Zone V (areas of coastal flooding subject to the additional hazards associated with wave action). <sup>19</sup> The project site is not located within a SFHA, Zone A, or Zone V.<sup>20,21</sup> As a result, the project would not result in a significant impact with respect to flooding including coastal flooding.

The Eastern Neighborhoods FEIR also concluded that with the implementation of requirements in the City's Industrial Waste Ordinance, the impacts to groundwater would be less than significant. In the event that project excavation encounters groundwater, the project would be subject to the City's Industrial Waste Ordinance, which requires that groundwater meet specified water quality standards before it is discharged into the sewer system. Therefore, the project's impacts to groundwater would be less than significant.

Effects related to water resources would not be significant. The project would be subject to the Stormwater Management Ordinance, which became effective May 22, 2010. As addressed in Public Works Code Section 147.2, stormwater design guidelines have been instituted to minimize the disruption of natural hydrology. In compliance with the Stormwater Management Ordinance, the project would maintain or reduce the existing volume and rate of stormwater runoff discharged from the site by implementing and installing appropriate stormwater management systems that retain runoff onsite, promote stormwater reuse, and limit site discharges before they enter the combined sewer collection system. In addition, the stormwater management system would capture and treat stormwater runoff and mitigate stormwater quality effects by promoting treatment or infiltration of stormwater runoff prior to discharging to the separate sewer system and entering the bay or ocean. Compliance with the Stormwater Management Ordinance would ensure that the project's impact on runoff and drainage would be less than significant.

Therefore, the project's effects related to hydrology and water quality would not be significant, either individually or cumulatively.

#### **Cumulative Impact**

The Eastern Neighborhoods EIR did not identify a significant unavoidable utilities and service systems impact. Therefore, the proposed project would not contribute to such an impact.

Federal Emergency Management Agency (FEMA). Preliminary Flood Insurance Rate Map (FIRM), City and County of San Francisco, California, Panel 120 of 260, Map Number 0675C0120A, September 21, 2007. Available online at: <a href="http://sfgsa.org/Modules/ShowImage.aspx?imageid=2672">http://sfgsa.org/Modules/ShowImage.aspx?imageid=2672</a>. Accessed February 11, 2013.

City and County of San Francisco, Office of the City Administrator. *National Flood Insurance Program Flood Sheet*, January 25, 2012. Available online at: <a href="http://sfgsa.org/Modules/ShowDocument.aspx?documentid=7520">http://sfgsa.org/Modules/ShowDocument.aspx?documentid=7520</a>. Accessed February 11, 2013.

Federal Emergency Management Agency (FEMA). Preliminary Flood Insurance Rate Map (FIRM), City and County of San Francisco, California, Panel 120 of 260, Map Number 06075C0120A, September 21, 2007. Available online at: <a href="http://sfgsa.org/Modules/ShowImage.aspx?imageid=2672">http://sfgsa.org/Modules/ShowImage.aspx?imageid=2672</a>. Accessed February 11, 2013.

City and County of San Francisco, Office of the City Administrator. Final Draft San Francisco Interim Floodplain Map, Citywide, July, 2008. Available online at: <a href="http://sfgsa.org/Modules/ShowDocument.aspx?documentid=1761">http://sfgsa.org/Modules/ShowDocument.aspx?documentid=1761</a>. Accessed June 26, 2013.

Тор	ics:	Sig. Impact Identified in FEIR	Project Contributes to Sig. Impact Identified in FEIR	Project Has Sig. Peculiar Impact	LTS/No Impact
16.	HAZARDS AND HAZARDOUS MATERIALS— Would the project:				
a)	Create a significant hazard to the public or the environment through the routine transport, use, or disposal of hazardous materials?				×
b)	Create a significant hazard to the public or the environment through reasonably foreseeable upset and accident conditions involving the release of hazardous materials into the environment?				⊠
c)	Emit hazardous emissions or handle hazardous or acutely hazardous materials, substances, or waste within one-quarter mile of an existing or proposed school?				
d)	Be located on a site which is included on a list of hazardous materials sites compiled pursuant to Government Code Section 65962.5 and, as a result, would it create a significant hazard to the public or the environment?				
e)	For a project located within an airport land use plan or, where such a plan has not been adopted, within two miles of a public airport or public use airport, would the project result in a safety hazard for people residing or working in the project area?				
f)	For a project within the vicinity of a private airstrip, would the project result in a safety hazard for people residing or working in the project area?				×
g)	Impair implementation of or physically interfere with an adopted emergency response plan or emergency evacuation plan?	<b>-</b> :			
h)	Expose people or structures to a significant risk of loss, injury or death involving fires?				⊠
Ple	ase see Certificate of Determination for discussion	n of this topic	<u>.</u>		

Тор	ics:	Sig. Impact Identified in FEIR	Project Contributes to Sig. Impact Identified in FEIR	Project Has Sig. Peculiar Impact	LTS/No Impact
17.	MINERAL AND ENERGY RESOURCES—Would the project:				
a)	Result in the loss of availability of a known mineral resource that would be of value to the region and the residents of the state?				⊠
b)	Result in the loss of availability of a locally-important mineral resource recovery site delineated on a local general plan, specific plan or other land use plan?				
c)	Encourage activities which result in the use of large amounts of fuel, water, or energy, or use these in a wasteful manner?				⊠

#### **Project Impact**

The Eastern Neighborhoods FEIR concluded that the Eastern Neighborhoods Rezoning and Area Plans would not result in significant impacts with respect to mineral and energy resources as there are no operational mineral resource recovery sites in the project area whose operations or accessibility would be affected by the construction or operation of the proposed project. As a result, no mitigation measures relative to mineral and energy resources were identified in the Eastern Neighborhoods FEIR.

The proposed project would not result in use of large amounts of fuel, water, or energy in the context of energy use throughout the City and region. The energy demand for the proposed building would be typical for such projects and would meet, or exceed, current state and local codes and standards concerning energy consumption, including Title 24 of the California Code of Regulations enforced by the San Francisco Department of Building Inspection (DBI). The project area does not include any natural resources routinely extracted, and the proposed project does not result in any natural resource extraction program.

In light of the above, the proposed project would not result in a significant physical environmental impact with respect to mineral and energy resources.

#### **Cumulative Impact**

The Eastern Neighborhoods EIR did not identify a significant unavoidable mineral and energy resources impact. Therefore, the proposed project would not contribute to such an impact.

Project Contributes to Sig. Impact Sig. Impact Project Has Identified in Identified in Sig. Peculiar LTS/No FEIR Topics: FEIR Impact Impact 18. AGRICULTURE AND FOREST RESOURCES: In determining whether impacts to agricultural resources are significant environmental effects, lead agencies may refer to the California Agricultural Land Evaluation and Site Assessment Model (1997) prepared by the California Dept. of Conservation as an optional model to use in assessing impacts on agriculture and farmland. In determining whether impacts to forest resources, including timberland, are significant environmental effects, lead agencies may refer to information compiled by the California Department of Forestry and Fire Protection regarding the state's inventory of forest land, including the Forest and Range Assessment Project and the Forest Legacy Assessment project; and forest carbon measurement methodology provided in Forest Protocols adopted by the California Air Resources Board. -Would the project Convert Prime Farmland, Unique Farmland, or Farmland  $\boxtimes$ of Statewide Importance, as shown on the maps prepared pursuant to the Farmland Mapping and Monitoring Program of the California Resources Agency, to nonagricultural use? Conflict with existing zoning for agricultural use, or a Ø Williamson Act contract? Conflict with existing zoning for, or cause rezoning of,  $\Box$ Ø forest land (as defined in Public Resources Code Section 12220(g)) or timberland (as defined by Public Resources Code Section 4526)? Result in the loss of forest land or conversion of forest  $\boxtimes$ land to non-forest use? Involve other changes in the existing environment which,  $\Box$  $\boxtimes$ due to their location or nature, could result in conversion of Farmland to non-agricultural use or forest land to nonforest use? **Project Impact** The Eastern Neighborhoods FEIR concluded that no agricultural resources are located in the project area, and the project would have no effect on agricultural resources. The project site does not contain agricultural uses and is not zoned for such uses. Therefore, the proposed project would not result in any significant impacts related to agricultural resources. **Cumulative Impact** The Eastern Neighborhoods EIR did not identify a significant unavoidable agriculture and forest resources impact. Therefore, the proposed project would not contribute to such an impact.

Тор	ics:	Sig. Impact Identified in FEIR	Project Contributes to Sig. Impact Identified in FEIR	Project Has Sig. Peculiar Impact	LTS/No Impact
19.	MANDATORY FINDINGS OF SIGNIFICANCE—Would the project:				
a)	Have the potential to degrade the quality of the environment, substantially reduce the habitat of a fish or wildlife species, cause a fish or wildlife population to drop below self-sustaining levels, threaten to eliminate a plant or animal community, reduce the number or restrict the range of a rare or endangered plant or animal, or eliminate important examples of the major periods of California history or prehistory?				⊠
b)	Have impacts that would be individually limited, but cumulatively considerable? ("Cumulatively considerable" means that the incremental effects of a project are considerable when viewed in connection with the effects of past projects, the effects of other current projects, and the effects of probable future projects.)				⊠
c)	Have environmental effects that would cause substantial adverse effects on human beings, either directly or indirectly?				

The Eastern Neighborhoods FEIR identified significant impacts related to land use, transportation, cultural resources, shadow, noise, air quality, and hazardous materials. Mitigation measures reduced all impacts to less than significant, with the exception of those related to land use (cumulative impacts on PDR use), transportation (traffic impacts at nine intersections, and transit impacts), cultural (demolition of historical resources), and shadow (impacts on parks).

The proposed project would involve: 1) demolition of a vacant 21-foot-tall, single-story, 4,125-sf formerly commercial structure; and 2) construction of a 68-foot-tall, six-story, 59,682-sf residential mixed-use building consisting of up to 71 residential units and 1,783 sf of ground-floor neighborhood-serving retail. The project would include approximately 8,767 sf of common usable open space provided by a podium-level rear yard and several interconnected roof decks. As discussed in this document and the CPE Certificate of Determination, the proposed project would not result in new, peculiar environmental effects, or effects of greater severity than were already analyzed and considered in the Eastern Neighborhoods FEIR.

#### C. DETERMINATION

On th	e basis of this Initial Study:
$\boxtimes$	The proposed project qualifies for consideration of a Community Plan exemption based on the applicable General Plan and zoning requirements; <b>AND</b>
	All potentially significant individual or cumulative impacts of the proposed project were identified in the applicable programmatic EIR (FEIR) for the Plan Area. And all applicable mitigation measures have been incorporated into the proposed project or will be required in approval of the project.
	The proposed project may have a potentially significant impact not identified in the FEIR for the topic area(s) identified above, but that this impact can be reduced to a less-than-significant level in this case because revisions in the project have been made or agreed to by the project proponent. A focused Initial Study and MITIGATED NEGATIVE DECLARATION is required, analyzing the effects that remain to be addressed.
	The proposed project may have a potentially significant impact not identified in the FEIR for the topic area(s) identified above. An ENVIRONMENTAL IMPACT REPORT is required, analyzing the effects that remain to be addressed.
	Sarah B. Jones, Acting Environmental Review Officer

Sarah B. Jones, Acting Environmental Review Office for John Rahaim, Director of Planning



# AFFIDAVIT FOR First Source Hiring Program Administrative Code Chapter 83

STREET

Planning Department 1650 Mission Street Suite 400 San Francisco, CA 94103-9425

PROJECT ADDRESS

2290 THIRD

T: 415.558.6378 F: 415.558.6409 For all projects subject to Administrative Code Chapter 83, this completed form must be filed with the Planning Department prior to any Planning Commission hearing or, if principally permitted, Planning Department approval of the site permit.

BLOCK/LOT(S)

	FRANCISCO	CA 9410Z	4059/009
BUILDING PER	RMIT APPLICATION NO.	CASE NO (IF APPLICABLE)	MOTION NO.
		2005.0408€	
Please che	ck the boxes belov	v that are applicable to this	project. Select all that apply.
		olly residential.	
☐ 1B.		olly commercial. (For the pu , any project that is not residivity.)	
☑ 1C.	The project is a m	nixed use.	
☑ 2A.	The project will co	reate ten (10) or more new	residential units.
☑ 2B.	The project will cogross floor area.	reate 25,000 square feet or	more of new or additional
☐ 3A.	The project will co	reate less than ten (10) new	residential units.
□ 3В.	The project will cogross floor area.	reate less than 25,000 squa	re feet of new or additional

If you checked either 2A or 2B, your project is subject to the First Source Hiring Program. Please contact the First Source Hiring Program Manager with the San Francisco Human Services Agency's Workforce Development Division to develop a contract to satisfy this requirement.

If you checked 3A and 3B, your project is not subject to the First Source Hiring Program.

For questions, please contact the First Source Hiring Manager at (415) 401-4960. For frequently asked questions, you may access First Source information at www.onestopsf.org

# Affidavit for First Source Hiring Program

Contact Information and Declaration of Sponsor of Principal Project

MICHAGL YARNE			
ADDRESS:	TELEPHONE:		
BUILD INC ZIS LINDEN ST.	(415) 551-7612 FAX:		
315 LINDEN ST. SAN FRANCISCO, CA 94102	(415 ) 551 - 7611 EMAIL:		
15.00	MICHAEL @ BUILDING, 812		

I hereby declare the information herein is accurate to the best of my knowledge and that I intend to satisfy the requirements of Administrative Code Chapter 83.

7/15/13



# AFFIDAVIT FOR Compliance with the Inclusionary Affordable Housing Program

Planning Department 1650 Mission Street Suite 400 San Francisco, CA 94103-9425

T: 415.558.6378 F: 415.558.6409 Date: January 11, 2013

To: Applicants subject to Planning Code Section 415: Inclusionary
Affordable Housing Program

From: San Francisco Planning Department

Re: Compliance with the Inclusionary Affordable Housing Program

All projects that involve five or more new dwelling units must participate in the Inclusionary Affordable Housing Program contained in Section 415 of the Planning Code. Every project subject to Section 415 must pay an Affordable Housing Fee that is equivalent to the applicable percentage of the number of units in the principal project, which is 20% of the total number of units proposed (or the applicable percentage if subject to different area plan controls or requirements).

A project may be eligible for an Alternative to the Affordable Housing Fee if the developer chooses to commit to sell the new on- or off-residential units rather than offer them as rental units. Second, the project may be eligible for an Alternative to the Affordable Housing Fee if it has demonstrated to the Planning Department that the affordable units are not subject to the Costa Hawkins Rental Housing Act. All projects that can demonstrate that they are eligible for an alternative to the Affordable Housing Fee must provide the necessary documentation to the Planning Department and the Mayor's Office of Housing. Additional material may be required to determine if a project is eligible to fulfill the Program's requirements through an alternative.

Before the Planning Department and/or Planning Commission can act on the project, this Affidavit for Compliance with the Inclusionary Affordable Housing Program must be completed.

1 California Civil Code Section 1954.50 et.al.

	ffidavit for Compliance with the Inclusionary Affordable lousing Program: Planning Code Section 415
_	7/15/13 Date
I,	MICHAEL YARNE, do hereby declare as follows:
a.	The subject property is located at (address and block/lot):
	2290 THRD STREET 4059/009
	Address Block / Lot
b.	The proposed project at the above address is subject to the Inclusionary Affordable Housing Program, Planning Code Section 415 et seq.  The Planning Case Number and/or Building Permit Number is:
	2005.0408E
	Planning Case Number Building Permit Number
	This project requires the following approval:  Planning Commission approval (e.g. Conditional Use Authorization, Large Project Authorization)  This project is principally permitted.
	The Current Planner assigned to my project within the Planning Department is:
	COREY TEAGUE
	Planner Name
	Is this project within the Eastern Neighborhoods Plan Area?
	Yes (if yes, please indicate Tier)
	□ No
	This project is exempt from the Inclusionary Affordable Housing Program because:
	☐ This project uses California Debt Limit Allocation Committee (CDLAC) funding.
	☐ This project is 100% affordable.
c	:. This project will comply with the Inclusionary Affordable Housing Program by:
	Payment of the Affordable Housing Fee prior to the first site or building permit issuance (Planning Code Section 415.5).

On-site or Off-site Affordable Housing Alternative (Planning Code Sections 415.6 and 416.7).

d.	If the project will comply with the Inclusionary Affordable Housing Program through an <b>On-site</b> or <b>Off-site Affordable Housing Alternative</b> , please fill out the following regarding how the project is eligible for an alternative and the accompanying unit mix tables on page 4.						
	Ownership. All affordable housing units will be sold as ownership units and will remain as ownership units for the life of the project.						
	Rental. Exemption from Costa Hawkins Rental Housing Act. <sup>2</sup> The Project Sponsor has demonstrated to the Department that the affordable units are not subject to the Costa Hawkins Rental Housing Act, under the exception provided in Civil Code Sections 1954.50 though one of the following:						
	☐ Direct financial contribution from a public entity.						
	Development or density bonus or other public form of assistance.						
	Development Agreement with the City. The Project Sponsor has entered into or has applied to enter into a Development Agreement with the City and County of San Francisco pursuant to Chapter 56 of the San Francisco Administrative Code and, as part of that Agreement, is receiving a direct financial contribution, development or density bonus, or other form of public assistance.						
e.	The Project Sponsor acknowledges that failure to sell the affordable units as ownership units or to eliminate the on-site or off-site affordable ownership-only units at any time will require the Project Sponsor to:						
	<ol> <li>Inform the Planning Department and the Mayor's Office of Housing and, if applicable, fill out a new affidavit;</li> </ol>						
	(2) Record a new Notice of Special Restrictions; and						
	(3) Pay the Affordable Housing Fee plus applicable interest (using the fee schedule in place at the time that the units are converted from ownership to rental units) and any applicable penalties by law.						
f.	The Project Sponsor must pay the Affordable Housing Fee in full sum to the Development Fee Collection Unit at the Department of Building Inspection for use by the Mayor's Office of Housing prior to the issuance of the first construction document, with an option for the Project Sponsor to defer a portion of the payment to prior to issuance of the first certificate of occupancy upon agreeing to pay a deferral surcharge that would be deposited into the Citywide Affordable Housing Fund in accordance with Section 107A.13.3 of the San Francisco Building Code.						
g.	I am a duly authorized officer or owner of the subject property.						
Ex	declare under penalty of perjury under the laws of the State of California that the foregoing is true and correct. RULLD INC.  315 LINDEN ST. SAN FRANCISCO, CA 94102 7/15/13						
Loc	cation						
ر	Midwelpyarme						
Sig	cc: Mayor's Office of Housing						
·	MICHAEL YARNE Planning Department Case Docket  Historic File, if applicable						
	Assessor's Office, if applicable						
(	415) 551 - 7612 ontact Phone Number						
UU	ALLEGE ELLEGIS TANDES						

### Unit Mix Tables

NUMBER OF ALL UNITS IN PRINCIPAL PROJECT:								
Total Number of Units	SRO	Studios	One-Bedroom Units	Two-Bedroom Units	Three-Bedroom Units			
71	Ø	20	22	25	4			

71	Ø	20	22	25	4
you selected an On-si	ite or Off-Site	Alternative, p	lease fill out the applic	cable section below:	Z,
On-site Affordable calculated at 12% of	Housing Alter of the unit tota	rnative (Charte al.	er Section 16.110 (g)	and Planning Code Sec	ction 415.6):
		NUMBER OF AFFO	DRDABLE UNITS TO BE LOCAT	ED ON-SITE	
Total Affordable Units	SRO	Studios	One-Bedroom Units	Two-Bedroom Units	Three-Bedroom Units
11	Ø	3	3	4	1
		<u> </u>			
☐ Off-site Affordable	Housing Alter		ing Code Section 415  ORDABLE UNITS TO BE LOCAT	.7): calculated at 20% (	of the unit total.
Total Affordable Units	SRO	Studios Studios	One-Bedroom Units	Two-Bedroom Units	Three-Bedroom Units
Area of Dwellings in Principal Pro	pject (in sq. feet)	Off-Site Project Ad	dress		
-					
Area of Dwellings in Off-Site Proj	ect (in sq. feet)				
	- 10 114 121	radi X			
Off-Site Block/Lot(s)		Motion No. (if app	icable)	Number of Market	-Rate Units in the Off-site Project
with the following	distribution: ch option would be	implemented (from	ordable units, or off-sit 0% to 99%) and the number of o ousing requirement.	e affordable units n-site and/or off-site below market	rate units for rent and/or for sale
2. On-Site	% c	of affordable h	ousing requirement.		
			AFFORDABLE UNITS TO BE LO		
Total Affordable Units	s SRO	Studios	One-Bedroom Units	Two-Bedroom Units	Three-Bedroom Units
0.040%	0/ -	of affardable b	l		
3. Off-Site	%C		ousing requirement.	ACATED OFF SITE	
Total Affordable Unit	s SRO	Studios	AFFORDABLE UNITS TO BE LO One-Bedroom Units	Two-Bedroom Units	Three-Bedroom Units
Area of Dwellings in Prince	cipal Project (in sq.	feet) Off-Site Pr	oject Address	LIPT AND	
Area of Dwellings in Off-S	Site Project (in sq. fe	eet)		statata ja ja	r see . Vari
Off-Site Block/Lot(s)		Motion No	o. (if applicable)	Number of Marke	t-Rate Units in the Off-site Project
			• • • •		Nacheles (St.

CONTACT INFORMATION AND DECLARATION OF SPONSOR OF PRINCIPAL PROJECT	CONTACT INFORMATION AND DECLARATION OF SPONSOR OF OFF-SITE PROJECT (IF DIFFERENT)	
Company Name	Company Name	
BUILD INC		
Print Name of Contact Person	Print Name of Contact Person	
MICHAEL YARNÉ		
Address	Address	
315 LINDEN STREET		
City, State, Zip	City, State, Zip	
SAN FRANCISCO, CA 94102		
Phone, Fax	Phone, Fax	
(415) 551-7612		
Email	Email	
MICHAEL @ BUILDING, BIZ		
I hereby declare that the information herein is accurate to the best of my knowledge and that I intend to satisfy the requirements of Planning Code Section 415 as indicated above.	I hereby declare that the information herein is accurate to the best of my knowledge and that I intend to satisfy the requirements of Planning Code Section 415 as indicated above.	
Michaelperame		
MICHAEL YARNE, PARTNER	Signature	
Name (Print), Title	Name (Print), Title	

frequency suggests

1 24 WT (163 1660 - 200

all are taken a system.

# **Residential Pipeline**

**ENTITLED HOUSING UNITS 2007 TO Q1 2012** 

1650 Mission St. Suite 400 San Francisco, CA 94103-2479

Reception: 415.558.6378

415.558.6409

Planning Information: 415.558.6377

State law requires each city and county to adopt a Housing Element as a part of its general plan. The State Department of Housing and Community Development (HCD) determines a Regional Housing Need Allocation (RHNA) that the Housing Element must address. The need is the minimum number of housing units that a region must plan for in each RHNA period.

This table represents all development projects adding residential units that have been entitled since January 2007. The total number of entitled units is tracked by the San Francisco Planning Department, and is updated quarterly in coordination with the Pipeline Report. Subsidized housing units, including moderate and low income units, are tracked by the Mayor's Office of Housing, and are also updated quarterly.

2012 – QUARTER 1	RHNA Allocation 2007-2014	Units Entitled To Date	Percent Entitled
Total Units Entitled <sup>1</sup>	31,193	11,130	35.7%
Above Moderate (> 120% AMI)	12,315	7,457	60.6%
Moderate Income ( 80-120% AMI)	6,754	360	5.3%
Low Income (< 80% AMI)	12,124	3,313	27.3%

<sup>&</sup>lt;sup>1</sup> Total does not include entitled major development projects such as Treasure Island,, Candlestick, and Park Merced. While entitled, these projects are not projected to be completed within the current RHNA reporting period (through June 2014).



# SAN FRANCISCO PLANNING DEPARTMENT

Subject to: (Select only if applicable)

- Affordable Housing (Sec. 415)
- ☐ Jobs Housing Linkage Program (Sec. 413)
- ☐ Downtown Park Fee (Sec. 412)
- First Source Hiring (Admin. Code)
- ☐ Child Care Requirement (Sec. 414)
- Other (EN Sec. 423)

1650 Mission St. Suite 400 San Francisco, CA 94103-2479

Reception: 415.558.6378

Fax:

415.558.6409

Planning Information: 415.558.6377

# **Planning Commission Draft Motion**

**HEARING DATE: AUGUST 8, 2013** 

 Date:
 August 1, 2013

 Case No.:
 2005.0408 X

 Project Address:
 2290 3rd St

Zoning: UMU (Urban Mixed Use) Zoning District

Life Science and Medical Special Use District

68-X Height and Bulk District

*Block/Lot:* 4059/009

Project Sponsor: Pier Point, LLC

425 Divisadero St #303 San Francisco CA, 94117

Staff Contact: Corey Teague – (415) 575-9081

corey.teague@sfgov.org

ADOPTING FINDINGS RELATING TO THE APPROVAL OF LARGE PROJECT AUTHORIZATION PURSUANT TO PLANNING CODE SECTIONS 134(F) AND 329 TO ALLOW THE DEMOLITION OF THE EXISTING COMMERCIAL BUILDING AND PARKING LOT AND THE CONSTRUCTION OF A 6-STORY, 68-FOOT TALL MIXED USE BUILDING CONTAINING 71 DWELLING UNITS, APPROXIMATELY 1,700 SQUARE FEET OF GROUND FLOOR RETAIL SPACE, AND UP TO 48 GROUND FLOOR RESIDENTIAL PARKING SPACES, AND REQUESTING A MODIFICATION TO THE REAR YARD REQUIREMENT OF SECTION 134, WITHIN A UMU (URBAN MIXED USE) ZONING DISTRICT, THE LIFE SCIENCE AND MEDICAL SPECIAL USE DISTRICT, AND 68-X HEIGHT AND BULK DISTRICT, AND ADOPTING FINDINGS UNDER THE CALIFORNIA ENVIRONMENTAL QUALITY ACT.

#### **PREAMBLE**

On September 6, 2011, Stephen Antonaros, on behalf of Pier Point, LLC (hereinafter "Project Sponsor"), filed an application with the Planning Department (hereinafter "Department") for a Large Project Authorization under Planning Code Sections 134(f) and 329. The application was subsequently revised by Michael Yarne, on behalf of the project Sponsor, to allow the demolition of the existing commercial building and parking lot and the construction of a 6-story, 68-foot tall mixed use building containing 71 dwelling units, approximately 1,700 square feet of ground floor retail space, and up to 48 ground floor

residential parking spaces within a UMU (Urban Mixed Use) Zoning District, the Life Science and Medical Special Use District, and 68-X Height and Bulk District.

The environmental effects of the project were determined by the San Francisco Planning Department to have been fully reviewed under the Eastern Neighborhoods Area Plan Environmental Impact Report (hereinafter "EIR"). The EIR was prepared, circulated for public review and comment, and, at a public hearing on August 7, 2008, by Motion No. 17661, certified by the Commission as complying with the California Environmental Quality Act (Cal. Pub. Res. Code Section 21000 et seq., (hereinafter "CEQA"). The Commission has reviewed the Final EIR, which has been available for this Commission's review as well as public review.

The Eastern Neighborhoods EIR is a Program EIR. Pursuant to CEQA Guideline 15168(c)(2), if the lead agency finds that no new effects could occur or no new mitigation measures would be required of a proposed project, the agency may approve the project as being within the scope of the project covered by the program EIR, and no additional or new environmental review is required. In approving the Eastern Neighborhoods Plan, the Commission adopted CEQA Findings in its Motion No. 17661 and hereby incorporates such Findings by reference.

Additionally, State CEQA Guidelines Section 15183 provides a streamlined environmental review for projects that are consistent with the development density established by existing zoning, community plan or general plan policies for which an EIR was certified, except as might be necessary to examine whether there are project–specific effects which are peculiar to the project or its site. Section 15183 specifies that examination of environmental effects shall be limited to those effects that (a) are peculiar to the project or parcel on which the project would be located, (b) were not analyzed as significant effects in a prior EIR on the zoning action, general plan or community plan with which the project is consistent, (c) are potentially significant off–site and cumulative impacts which were not discussed in the underlying EIR, or(d) are previously identified in the EIR, but which are determined to have a more severe adverse impact than that discussed in the underlying EIR. Section 15183(c) specifies that if an impact is not peculiar to the parcel or to the proposed project, then an EIR need not be prepared for that project solely on the basis of that impact.

On July 30, 2013 the Department determined that the proposed application did not require further environmental review under Section 15183 of the CEQA Guidelines and Public Resources Code Section 21083.3. The project is consistent with the adopted zoning controls in the Eastern Neighborhoods Area Plan and was encompassed within the analysis contained in the Eastern Neighborhoods Final EIR. Since the Eastern Neighborhoods Final EIR was finalized, there have been no substantial changes to the Eastern Neighborhoods Area Plan and no substantial changes in circumstances that would require major revisions to the Final EIR due to the involvement of new significant environmental effects or an increase in the severity of previously identified significant impacts, and there is no new information of substantial importance that would change the conclusions set forth in the Final EIR. The file for this project, including the Eastern Neighborhoods Final EIR and the Community Plan Exemption certificate, is available for review at the San Francisco Planning Department, 1650 Mission Street, Suite 400, San Francisco, California.

Planning Department staff prepared a Mitigation Monitoring and Reporting Program (MMRP) setting forth mitigation measures that were identified in the Eastern Neighborhoods Plan EIR that are applicable to the project. These mitigation measures are set forth in their entirety in the MMRP attached to the draft Motion as Exhibit C.

On August 8, 2013, the San Francisco Planning Commission (hereinafter "Commission") conducted a duly noticed public hearing at a regularly scheduled meeting on Large Project Authorization Application No. 2005.0408X.

The Commission has heard and considered the testimony presented to it at the public hearing and has further considered written materials and oral testimony presented on behalf of the applicant, Department staff, and other interested parties.

**MOVED**, that the Commission hereby authorizes the Large Project Authorization requested in Application No. 2005.0408X, subject to the conditions contained in "EXHIBIT A" of this motion, based on the following findings:

#### **FINDINGS**

Having reviewed the materials identified in the preamble above, and having heard all testimony and arguments, this Commission finds, concludes, and determines as follows:

- 1. The above recitals are accurate and constitute findings of this Commission.
- 2. **Site Description and Present Use.** The approximately 14,050-square-foot project site is located on the northwest corner of the intersection of Third and 20<sup>th</sup> Streets within the Central Waterfront Area in the Dogpatch neighborhood, within the UMU (Urban Mixed-Use) Zoning District, and a 68-X height and bulk district. The project site contains a vacant 4,125 square-foot, one-story, 21-foot-tall commercial building and a 24-space surface parking lot.
- 3. **Surrounding Properties and Neighborhood.** The proposed building fronts on the northwest corner of 3<sup>rd</sup> and 20<sup>th</sup> Streets, and is within a large cluster of UMU zoning that runs from Mission Bay to 22<sup>nd</sup> Street. The lot directly west of the project site is occupied by a single-story K-8 private school (d.b.a. La Scuola Internazionale di San Francisco) and an adjoining playground. The lot directly north of the project site is occupied by a two-story live/work building with two units. There is no street parking on the Third Street side of the project site and the 22 Fillmore bus route terminus is located on the 20<sup>th</sup> Street side of the project.

The northeast border of the Dogpatch Historic District is located across the street at the southwest corner of 20<sup>th</sup> and 3<sup>rd</sup> Streets. More specifically, that southwestern corner site is occupied by the former Potrero Hill Police Station at 2300 3<sup>rd</sup> Street. While not located within the Dogpatch Historic District, the American Can Co. Building at 2301 3<sup>rd</sup> Street is located on the southeast corner of 20<sup>th</sup> and 3<sup>rd</sup> Streets. Esprit Park, an 80,000-square-foot rectangular grassy park, is also located two blocks west of the project site.

- 4. **Project Description.** The proposed project includes demolition of the existing 4,125 square-foot building and removal of a 24-space surface parking lot on the project site, and construction of a new 68-foot-tall, five-story-over-17-foot-tall-podium, 59,682 square-foot residential mixed-use building with up to 71 residential units and approximately 1,783 square feet of ground-floor neighborhood-serving retail, and a ground floor parking garage containing up to 48 residential spaces arranged on automated stackers and one car share space. The ground floor along 3<sup>rd</sup> Street includes six 17-foot-tall, townhome-style residential units. The project would also include an approximately 2,670-square-foot semi-subterranean basement containing about 71 Class 1 bicycle parking spaces and assorted building services and storage. Five Class 2 bicycle spaces would be located near the lobby and retail areas.
- 5. **Public Comment**. The Department received 8 letters of support for the project, and no letters of opposition.
- 6. **Planning Code Compliance:** The Commission finds that the project is consistent with the relevant provisions of the Planning Code in the following manner:
  - A. Land Uses. Dwelling units and up to 3,999 square feet of retail space (per unit) are permitted as of right in the UMU Zoning District.

The project includes 71 dwelling units and less than 3,999 square feet of ground floor retail space.

B. Inclusionary Affordable Housing Program. Planning Code Section 415 sets forth the requirements and procedures for the Inclusionary Affordable Housing Program. Under Planning Code Section 415.3, these requirements would apply to projects that consist of 10 or more units, where the first application (EE or BPA) was applied for on or after July 18, 2006. Pursuant to Planning Code Section 419 (Tier B), the Inclusionary Affordable Housing Program requirement for the On-site Affordable Housing Alternative is to provide 20% of the proposed dwelling units as affordable. Pursuant to San Francisco Charter Section 16.110 (g), adopted by the voters in November, 2012, beginning on January 1, 2013, the City shall reduce by 20% the on-site inclusionary housing obligation for all on-site projects subject to the Inclusionary Affordable Housing, but in no case below 12%. Thus, under Charter Section 16.110 (g) all the on-site requirements here are reduced by 4% (20% of 20%) to 16%.

In order for the project Sponsor to be eligible for the On-Site Affordable Housing Alternative, the project Sponsor must submit an 'Affidavit of Compliance with the Inclusionary Affordable Housing Program: Planning Code Section 415,' to the Planning Department stating that any affordable units designated as on-site units shall be sold as ownership units and will remain as ownership units for the life of the project. The project Sponsor submitted such Affidavit on July 15, 2013 that demonstrates it is eligible for the On-Site Affordable Housing Alternative under Planning Code Section 419. The EE application was submitted on April 26, 2005. Pursuant to San Francisco Charter Section 16.110 (g) the 20% on-site requirement stipulated in Planning Code Section 419 (Tier B), is reduced by 4% (20% of 20%) to 16%. Eleven units (1 three-bedroom, 4 two-bedroom, 3 one-bedroom, and 3 studios) of the 71 units provided will be affordable units. If the project becomes ineligible to meet its Inclusionary

Affordable Housing Program obligation through the On-site Affordable Housing Alternative, it must pay the Affordable Housing Fee with interest, if applicable.

C. **Rear Yard**. Planning Code Section 134 requires residential developments in the UMU Zoning District to provide a rear yard of at least 25 percent of the depth of the property at the lowest story containing a dwelling unit, and at each succeeding level or story of the building.

The project provides at least 25 percent of the lot depth for the rear yard at the second story and above. However, Section 134 requires the rear yard to be provided at the first story containing a dwelling unit. The project includes ground floor dwelling units that front 3<sup>rd</sup> Street that are consistent with the Ground Floor Residential Design Guidelines. Therefore, the project requests a modification of the rear yard requirement of Section 134 to allow the rear yard to begin at the second story instead of the ground floor.

D. **Residential Open Space**. Planning Code Section 135 requires at least 80 square feet of private and/or common open space for each dwelling unit in the UMU Zoning District.

The project meets the minimum open space requirements by providing six private decks of at least 80 square feet each in the rear yard, four private rooftop decks of at least 80 square feet each, and 4,880 square foot common rooftop deck that provides at least 80 square feet of open space for the remaining 61 dwelling units. All of the proposed open space meets the minimum requirements of Section 135.

E. **Dwelling Unit Exposure**. Planning Code Section 140 requires dwelling units to front a public street, public alley at least 25 feet in width, side yard at least 25 feet in width, a codecomplying rear yard, or a sufficient open area.

All of the dwelling units in the project front either on  $3^{rd}$  or  $20^{th}$  Street, or on the rear yard, which meets the dimensional requirements of Section 134.

F. Commercial Open Space. Planning Code Section 135.1 requires commercial space in newly constructed buildings in Eastern Neighborhoods Mixed Use Districts to provide a minimum amount of publicly accessible open space, or pay an associated in-lieu fee.

The project will meet the requirements of Section 135.1 by paying the appropriate in-lieu fee, which calculation is based on the approved rates at the time of issuance of the first construction document.

G. **Dwelling Unit Mix**. Planning Code Section 207.6 requires at least 40 percent of the total number of proposed dwelling units to contain two or more bedrooms. Any fraction resulting from this calculation shall be rounded to the nearest whole number of dwelling units.

The project will provide 41 percent of the dwelling units as 2-bedroom units or larger (29 units).

H. **Height Limit**. Planning Code Section 260 requires that the height of buildings not exceed the limits specified in the Zoning Map and defines rules for the measurement of height. The project site is within a 68-foot Height District.

The height of the roof is no higher than 68 feet measured from 3<sup>rd</sup> Street per Planning Code Section 260.

I. **Streetscape Plan**. Planning Code Section 138.1(c)(2) requires projects with a collective street frontage of more than 250 feet to provide a streetscape plan that meets the minimum requirements of the Better Streets Plan.

The project includes a combined street frontage of 255 feet. A streetscape plan is included as part of the proposal and it includes the appropriate standard features required by the Better Streets Plan (i.e. street trees, planting strips, bicycle parking, etc.). Due to the unique characteristics of the location of the subject property (intersection of two significant MUNI routes – the T-Third Light Rail and the 22 Fillmore bus route), no sidewalk widening or bulb-outs are required.

J. Shadow. Planning Code Section 147 requires reduction of substantial shadow impacts on public plazas and other publicly accessible spaces other than those protected under Planning Code Section 295. Section 295 restricts new shadow, cast by structures exceeding a height of 40 feet, upon property under the jurisdiction of the Recreation and Park Commission.

The Shadow Analysis conducted for the project indicates that the project will not cast shadow upon Public, Publicly Accessible or Publicly Financed or Subsidized Open Space.

K. **Parking**. Planning Section 151.1 does not require any parking for projects in the UMU Zoning District. However, up to .75 parking spaces may be provided per dwelling unit.

The project includes 71 dwelling units, and therefore could include up to 53 off-street parking spaces. However, the project only includes up to 48 parking spaces, the majority of which will be located in stackers.

L. Car Share. Planning Code Section 166 requires newly constructed buildings containing between 50 and 200 dwelling units to provide at least one car share space, at no cost, to a certified car-share organization for purposes of providing car-share services for its car-share service subscribers.

The project includes one car share space as required in the ground floor parking garage.

M. **Bicycle parking**. Planning Code Section 155.5 requires projects with up to 50 dwelling units to provide at least one Class 1 bicycle parking space for every two dwelling units, which would require this project to provide 36 Class 1 bicycle parking spaces. However, new bicycle parking legislation (Board File No. 130528) was adopted by the Board of Supervisors

on July 27<sup>th</sup>, 2013. Under that legislation, the project is required to provide 71 Class 1 bicycle parking spaces and 4 Class 2 bicycle parking spaces.

The provides 71 Class 1 bicycle parking spaces in the basement level and more than 4 Class 2 bicycle parking spaces on the sidewalk adjacent to the subject property.

N. Eastern Neighborhoods Infrastructure Impact Fee. Planning Code Section 423 et seq. establishes specific impact fees that are required for new developments within the Central Waterfront Plan Area.

The project is subject to the Eastern Neighborhoods Infrastructure Impact Fee, which calculation is based on the approved rates at the time of issuance of the first construction document.

- 7. General Compliance with the Large Project Authorization in Eastern Neighborhoods Mixed Use District Objectives. Planning Code Section 329(c) lists nine aspects of design review in which a project must comply; the Planning Commission finds that the project is compliant with these nine aspects as follows:
  - A. Overall building massing and scale;

The project conforms to the applicable height and bulk requirements. The neighborhood in the vicinity of the project is evolving with the recent approval of the Eastern Neighborhoods Area Plans, and is of mixed character. Proximate parcels contain a variety of building scales and uses ranging from a onestory school, two and three story mixed-use structures, the recently completed six-story Potrero Launch residential development, and the 72-foot tall American Can Building across Third Street. The project, with residential and commercial uses, will be consistent with the evolving character of the area.

The project massing is proposed to be 68-feet tall as measured from its centerline along Third Street. Its frontage there is visually divided in half with an entry lobby and an outer court above. The façade is further modulated by 3-level high volumes that reference the lower building fabric along Third Street. The tallest portion of the façade marks the corner at 20th Street.

The project improves the character of the neighborhood with a number of elements including 1) the provision of a double-height commercial space at the corner of 20<sup>th</sup> and Third Streets that augments the existing neighborhood commercial district along 20<sup>th</sup> Street, 2) the massing emphasizes the corner consistent with the Central Waterfront Area Plan, 3) complying with the Ground Floor Residential Design Guidelines. The 7-foot setback for the first two levels along Third Street improves the pedestrian experience there.

A defining trend in the area has been the redevelopment and adaptive reuse of underutilized parcels to meet the increased demand for housing and service-based businesses. The project falls within this trend and will be compatible with its surroundings.

B. Architectural treatments, facade design and building materials;

The 3-level high volumes that anchor the ends of the Third Street frontage and turn the corner onto 20<sup>th</sup> Street are rendered in a warm color/material palette that references the lower existing masonry building fabric across Third and 20<sup>th</sup> Streets. The façade is further articulated by bay windows of varied heights that step up the façade with the tallest one marking the corner at 20<sup>th</sup> Street.

The design proposes different architectural skins to accentuate the varied planes of the façade. Colored cement board and terra-cotta panels are complimented by dark metal set into recesses, and white bay windows that project out from the façade. These elements provide a rich articulation and a sense of scale using high-quality materials.

The project's articulation and material palette mediates between the expressions of the larger commercial warehouse buildings, the older historic masonry structures, the ground floor retail uses, and the fine-grain residential uses; all building languages characteristic of the immediate vicinity and district.

C. The design of lower floors, including building setback areas, commercial space, townhouses, entries, utilities, and the design and siting of rear yards, parking and loading access;

The design of the lower floors and street frontages of the project are responsive to the needs of the neighborhood. Located on a corner lot at a transit heavy intersection (the T-Third Light Rail and 22 Fillmore bus lines stop at this intersection), the placement and accentuation of a double-height commercial space at the corner is appropriate and desirable. The setback of this storefront from Third Street responds to the narrow sidewalk there while its long dimension held to the property line along 20th Street responds to the wider sidewalk on that frontage, and visually draws activity up 20th Street. A wrapping canopy also accents the corner, providing shelter to business patrons and pedestrians.

North of this commercial space, the Third Street frontage is activated by six townhouses that frame a building lobby and are set back 7-feet from the property line. This setback is consistent with the Ground Floor Residential Design Guidelines and the Central Waterfront Area Plan. It continues up two levels and improves the pedestrian experience along Third Street where the sidewalk is otherwise only 9 feet in width. The first two feet of this setback are given over to a planting buffer with a row of street trees opposite at the curb line. Behind this two-foot planting zone, low gates further protect the ground-floor residential uses while maintaining transparency.

At the western edge of the 20<sup>th</sup> Street frontage is the Project's parking garage access. This access will be set-back nearly 19 feet so that waiting cars won't block the sidewalk or the bus loading zones along 20<sup>th</sup> street. Utilities are located to minimize their effect on active street frontages. A gas room is located along 20<sup>th</sup> Street and a basement access to other utilities is provided along Third Street. Electrical transformers are located in a sub-grade vault along 20<sup>th</sup> Street.

The project design places the rear yard setback at the western side of the site, providing a buffer to the adjacent school yard and beginning a pattern of mid-block open space on a block that currently contains none. This orientation also minimizes the size and exposure of windowless property line blind-walls.

D. The provision of required open space, both on- and off-site. In the case of off-site publicly accessible open space, the design, location, access, size, and equivalence in quality with that otherwise required on-site;

The project provides adequate open space, all of which is on site. The open spaces are provided in the form of private decks and a large common roof deck.

E. The provision of mid-block alleys and pathways on frontages as required by the criteria set forth in Section 270.1, and the design of mid-block alleys and pathways as required by and pursuant to the criteria set forth in Section 270.2;

*The project is not subject to the mid-block controls of Sections 270.1 and 270.2.* 

F. Streetscape and other public improvements, including tree planting, street furniture, and lighting;

The project proposes the installation of street trees, planting strips, and Class 2 bicycle parking along both frontages in accordance with the Better Streets Plan.

G. Circulation, including streets, alleys and mid-block pedestrian pathways;

The existing curb cut on 3<sup>rd</sup> Street will be removed, and no new curb cuts are permitted on this portion of 3<sup>rd</sup> Street. The project will provide a single ingress/egress on 20<sup>th</sup> Street that was reviewed and approved by the MTA because of its adjacency to the existing terminus of the 22 Fillmore bus route. The garage is inset at the curb cut to allow a queuing space for entering vehicles to help minimize impacts on the bus route and traffic circulation in general.

#### H. Bulk limits;

The project site is located in an "X" Bulk District, which provides no bulk restrictions.

I. Other changes necessary to bring a project into conformance with any relevant design guidelines, Area Plan or Element of the General Plan.

The project generally meets the Objectives and Policies of the General Plan and is compliant with the Central Waterfront Area Plan.

- 9. **Exceptions.** Proposed Planning Code Section 329 allows exceptions for Large Projects in the Eastern Neighborhoods Mixed Use Districts.
  - A. Planning Code Section 134 requires a minimum rear yard equal to 25 percent of the total lot depth beginning at the lowest story containing a dwelling unit. Planning Code Section 329(d)

allows an exception for the rear yard requirement pursuant to requirements of Planning Code Section 134(f).

1. Residential uses are included in the new or expanding development and a comparable amount of readily accessible usable open space is provided elsewhere on the lot:

The project is primarily a residential building. The proposed rear yard meets the code requirement of 25 percent of the lot depth. However, the rear yard in the UMU Zoning District is required to be provided at the lowest story containing a dwelling unit. Ground floor dwelling units are proposed along 3<sup>rd</sup> Street, but the rear yard is provided at the second story and above. Additionally, the project otherwise meets the useable open space requirements of Section 135.

2. The proposed new or expanding structure will not significantly impede the access to light and air from adjacent properties:

The project will occupy the northwestern corner of the block and the tallest portions of the building will front 3<sup>rd</sup> Street, which is an approximately 100-foot right-of-way. The proposed structure steps down to two stories as it extends west toward the mid-block along 20<sup>th</sup> Street, which reduces the impact to light an air in the interior of the block. Additionally, the 20<sup>th</sup> Street right-of-way is approximately 65 feet. As a result, the project will have no significant impact on light and air to adjacent properties.

3. The proposed new or expanding structure will not adversely affect the interior block open space formed by the rear yards of adjacent properties:

The existing block is primarily commercial and industrial, and there is no existing mid-block open space. Additionally, the project will provide a code-complying rear yard in terms of depth and size, and therefore will not adversely affect the existing block, nor any future pattern of mid-block open space.

8. **General Plan Compliance.** The project is, on balance, consistent with the following Objectives and Policies of the General Plan:

#### HOUSING

#### **Objectives and Policies**

#### **OBJECTIVE 1:**

IDENTIFY AND MAKE AVAILABLE FOR DEVELOPMENT ADEQUATE SITES TO MEET THE CITY'S HOUSING NEEDS, ESPECIALLY PERMANENTLY AFFORDABLE HOUSING.

#### Policy 1.1:

Plan for the full range of housing needs in the City and County of San Francisco, especially affordable housing.

#### Policy 1.8:

Promote mixed use development, and include housing, particularly permanently affordable housing, in new commercial, institutional or other single use development projects.

The project will develop an underused parcel and provide much needed housing, including 11 on-site affordable housing units, and will further activate the corner of 3<sup>rd</sup> and 20<sup>th</sup> Streets. The area around the project site was recently rezoned to UMU as part of a long range planning goal to create a cohesive, higher density residential and mixed-use neighborhood. The project includes eleven on-site affordable housing units, which complies with the UMU Zoning District's goal to provide a higher level of affordability.

#### **TRANSPORTATION**

#### **Objectives and Policies**

#### **OBJECTIVE 24:**

IMPROVE THE AMBIENCE OF THE PEDESTRIAN ENVIRONMENT.

#### **Policy 24.2:**

Maintain and expand the planting of street trees and the infrastructure to support them.

#### **Policy 24.3:**

Install pedestrian-serving street furniture where appropriate.

The project will install street trees at approximately 20 foot intervals along frontages on 3<sup>rd</sup> and 20<sup>th</sup> Streets. Other street features, including planting strips and Class 2 bicycle parking spaces, will be provided pursuant to the Better Streets Plan. Both frontages are designed with active spaces oriented at the pedestrian level.

#### **OBJECTIVE 28:**

PROVIDE SECURE AND CONVENIENT PARKING FACILITIES FOR BICYCLES.

#### **Policy 28.1:**

Provide secure bicycle parking in new governmental, commercial, and residential developments.

#### **Policy 28.3:**

Provide parking facilities which are safe, secure, and convenient.

The project includes 71 Class 1 bicycle parking spaces in a secure basement.

#### **OBJECTIVE 34:**

RELATE THE AMOUNT OF PARKING IN RESIDENTIAL AREAS AND NEIGHBORHOOD

COMMERCIAL DISTRICTS TO THE CAPACITY OF THE CITY'S STREET SYSTEM AND LAND USE PATTERNS.

#### **Policy 34.1:**

Regulate off-street parking in new housing so as to guarantee needed spaces without requiring excesses and to encourage low auto ownership in neighborhoods that are well served by transit and are convenient to neighborhood shopping.

#### **Policy 34.3:**

Permit minimal or reduced off-street parking supply for new buildings in residential and commercial areas adjacent to transit centers and along transit preferential streets.

#### **Policy 34.5:**

Minimize the construction of new curb cuts in areas where on-street parking is in short supply and locate them in a manner such that they retain or minimally diminish the number of existing on-street parking spaces.

The project has a parking to dwelling unit ratio of .67 space per unit, which is less than the permitted maximum of .75 space per unit. The project will remove the existing curb cut on  $3^{rd}$  Street and the new parking spaces will be accessed by one curb cut on  $20^{th}$  Street that was fully vetted by the MTA to ensure minimal impact on the adjacent terminus of the 22 Fillmore bus line.

#### CENTRAL WATERFRONT AREA PLAN

#### **Objectives and Policies**

#### **Land Use**

#### **OBJECTIVE 1.1:**

ENCOURAGE THE TRANSITION OF PORTIONS OF THE CENTRAL WATERFRONT TO A MORE MIXED-USE CHARACTER, WHILE PROTECTING THE NEIGHBORHOOD'S CORE OF PDR USES AS WELL AS THE HISTORIC DOGPATCH NEIGHBORHOOD.

#### **Policy 1.1.1:**

Permit and encourage greater retail uses on the ground floor on parcels that front 3rd Street to take advantage of transit service and encourage more mixed uses, while protecting against the wholesale displacement of PDR uses.

#### **OBJECTIVE 1.2:**

IN AREAS OF THE CENTRAL WATERFRONT WHERE HOUSING AND MIXED-USE IS ENCOURAGED, MAXIMIZE DEVELOPMENT POTENTIAL IN KEEPING WITH NEIGHBORHOOD CHARACTER.

#### **Policy 1.2.1:**

Ensure that infill housing development is compatible with its surroundings.

The project responds to its surrounding context, continues the transition of the area into a mixed-use character, and provides neighborhood-serving retail space at the corner of 3<sup>rd</sup> and 20<sup>th</sup> Streets.

#### **Built Form**

#### **OBJECTIVE 3.1:**

PROMOTE AN URBAN FORM THAT REINFORCES THE CENTRAL WATERFRONT'S DISTINCTIVE PLACE IN THE CITY'S LARGER FORM AND STRENGTHENS ITS PHYSICAL FABRIC AND CHARACTER.

#### **Policy 3.1.3:**

Relate the prevailing heights of buildings to street and alley width throughout the plan area.

#### **Policy 3.1.4:**

Heights should reflect the importance of key streets in the city's overall urban pattern, while respecting the lower scale development of Dogpatch.

#### **Policy 3.1.6:**

New buildings should epitomize the best in contemporary architecture, but should do so with full awareness of, and respect for, the height, mass, articulation and materials of the best of the older buildings that surrounds them.

#### **OBJECTIVE 3.2:**

PROMOTE AN URBAN FORM AND ARCHITECTURAL CHARACTER THAT SUPPORTS WALKING AND SUSTAINS A DIVERSE, ACTIVE AND SAFE PUBLIC REALM.

#### **Policy 3.2.1:**

Require high quality design of street-facing building exteriors.

#### **Policy 3.2.2:**

Make ground floor retail and PDR uses as tall, roomy and permeable as possible.

#### **Policy 3.2.3:**

Minimize the visual impact of parking.

#### **Policy 3.2.4:**

Strengthen the relationship between a building and its fronting sidewalk.

#### **Policy 3.2.5:**

Building form should celebrate corner locations.

#### **Transportation**

#### **OBJECTIVE 4.3:**

ESTABLISH PARKING POLICIES THAT IMPROVE THE QUALITY OF NEIGHBORHOODS AND REDUCE CONGESTION AND PRIVATE VEHICLE TRIPS BY ENCOURAGING TRAVEL BY NON-AUTO MODES.

#### **Policy 3.1.3:**

Encourage, or require where appropriate, innovative parking arrangements that make efficient use of space, particularly where cars will not be used on a daily basis.

- 9. **Planning Code Section 101.1(b)** establishes eight priority-planning policies and requires review of permits for consistency with said policies. On balance, the project does comply with said policies in that:
  - A. That existing neighborhood-serving retail uses be preserved and enhanced and future opportunities for resident employment in and ownership of such businesses be enhanced.

The project will replace the approximately 4,000 square foot commercial building that includes little transparency with a mixed use building containing a 1,700 square foot corner commercial space that meet the street frontage and transparency requirements of the Planning Code and will provide a neighborhood-serving retail use.

B. That existing housing and neighborhood character be conserved and protected in order to preserve the cultural and economic diversity of our neighborhoods.

The subject property currently contains a 4,125 square-foot building and a 24-space surface parking lot. The proposed project will provide much needed housing, including 11 on-site affordable housing units, and ground floor neighborhood-serving retail space in a building of high quality modern design and materials that also relates to the surrounding context of the existing neighborhood.

C. That the City's supply of affordable housing be preserved and enhanced,

The subject property currently contains no housing. The project will include 71 dwelling units, 11 of which will be on-site affordable units.

D. That commuter traffic not impede MUNI transit service or overburden our streets or neighborhood parking.

The Planning Code does not require parking or loading for the project, but it is providing 32-48 off-street parking spaces, off-street loading for a 20-foot truck for resident move-in, and 71 Class 1 bicycle parking spaces. The area is well served by transit (Third T Light Rail, 22 and 48 MUNI bus lines), bike routes, and pedestrian facilities. The arrangement of parking garage ingress/egress was developed with the MTA to minimize obstruction to the 22 Fillmore bus line terminus.

E. That a diverse economic base be maintained by protecting our industrial and service sectors from displacement due to commercial office development, and that future opportunities for resident employment and ownership in these sectors be enhanced.

The project will not displace any service or industry establishment, and does not include any office space. Additionally, the new neighborhood-serving retail space will present an opportunity for resident employment and business ownership.

F. That the City achieve the greatest possible preparedness to protect against injury and loss of life in an earthquake.

The project will comply with all seismic requirements of the San Francisco Building Code.

G. That landmarks and historic buildings be preserved.

The subject building was determined to not be a historic resource by the Central Waterfront Historic Survey.

H. That our parks and open space and their access to sunlight and vistas be protected from development.

The project will have no impact on existing parks and open spaces.

- 10. The project is consistent with and would promote the general and specific purposes of the Code provided under Section 101.1(b) in that, as designed, the project would contribute to the character and stability of the neighborhood and would constitute a beneficial development.
- 11. The Commission hereby finds that approval of the Large Project Authorization would promote the health, safety and welfare of the City.

#### **DECISION**

That based upon the Record, the submissions by the Applicant, the staff of the Department and other interested parties, the oral testimony presented to this Commission at the public hearings, and all other written materials submitted by all parties, the Commission hereby **APPROVES Large Project Authorization Application No. 2005.0408X** subject to the following conditions attached hereto as "EXHIBIT A" in general conformance with plans on file, dated August 1, 2013, and stamped "EXHIBIT B", which is incorporated herein by reference as though fully set forth.

The Planning Commission hereby adopts the MMRP attached hereto as Exhibit C and incorporated herein as part of this Motion by this reference thereto. All required mitigation measures identified in the Eastern Neighborhoods Plan EIR and contained in the MMRP are included as conditions of approval.

APPEAL AND EFFECTIVE DATE OF MOTION: Any aggrieved person may appeal this Large Project Authorization to the Board of Appeals within fifteen (15) days after the date of this Motion No. XXXXX. The effective date of this Motion shall be the date of this Motion if not appealed (after the 15-day period has expired) OR the date of the decision of the Board of Appeals if appealed to the Board of Appeals. For further information, please contact the Board of Appeals at 1650 Mission Street, 3rd Floor (Room 304), San Francisco, CA 94103, or call 575-6880.

I hereby certify that the Planning Commission ADOPTED the foregoing Motion on August 8, 2013.

Jonas P. Ionin
Acting Commission Secretary

AYES:

NAYS:

ABSENT:

ADOPTED: August 8, 2013

### **EXHIBIT A**

#### **AUTHORIZATION**

This authorization is for a Large Project Authorization to allow the demolition of the existing commercial building and parking lot and the construction of a 6-story, 68-foot tall mixed use building containing 71 dwelling units, approximately 1,700 square feet of ground floor retail space, and 42 ground floor parking spaces located at 2290 3rd St, Block 4059, and Lot 009, pursuant to Planning Code Sections 134(f) and 329 within the UMU District, Life Science and Medical Special Use District, and a 68-X Height and Bulk District; in general conformance with plans, dated August 1, 2013, and stamped "EXHIBIT B" included in the docket for Case No. 2005.0408X and subject to conditions of approval reviewed and approved by the Commission on August 8, 2013 under Motion No. XXXXXX. This authorization and the conditions contained herein run with the property and not with a particular Project Sponsor, business, or operator.

#### RECORDATION OF CONDITIONS OF APPROVAL

Prior to the issuance of the building permit or commencement of use for the project the Zoning Administrator shall approve and order the recordation of a Notice in the Official Records of the Recorder of the City and County of San Francisco for the subject property. This Notice shall state that the project is subject to the conditions of approval contained herein and reviewed and approved by the Planning Commission on August 8, 2013 under Motion No XXXXXX.

#### PRINTING OF CONDITIONS OF APPROVAL ON PLANS

The conditions of approval under the 'Exhibit A' of this Planning Commission Motion No. XXXXXX shall be reproduced on the Index Sheet of construction plans submitted with the Site or Building permit application for the Project. The Index Sheet of the construction plans shall reference to the Large Project Authorization and any subsequent amendments or modifications.

#### **SEVERABILITY**

The project shall comply with all applicable City codes and requirements. If any clause, sentence, section or any part of these conditions of approval is for any reason held to be invalid, such invalidity shall not affect or impair other remaining clauses, sentences, or sections of these conditions. This decision conveys no right to construct, or to receive a building permit. "Project Sponsor" shall include any subsequent responsible party.

#### CHANGES AND MODIFICATIONS

Changes to the approved plans may be approved administratively by the Zoning Administrator. Significant changes and modifications of conditions shall require Planning Commission approval of a new Large Project Authorization.

# **Conditions of Approval, Compliance, Monitoring, and Reporting PERFORMANCE**

1. **Validity.** The authorization and right vested by virtue of this action is valid for three (3) years from the effective date of the Motion. The Department of Building Inspection shall have issued a Building Permit or Site Permit to construct the project and/or commence the approved use within this three-year period.

For information about compliance, contact Code Enforcement, Planning Department at 415-575-6863, www.sf-planning.org.

2. Expiration and Renewal. Should a Building or Site Permit be sought after the three (3) year period has lapsed, the project sponsor must seek a renewal of this Authorization by filing an application for an amendment to the original Authorization or a new application for Authorization. Should the project sponsor decline to so file, and decline to withdraw the permit application, the Commission shall conduct a public hearing in order to consider the revocation of the Authorization. Should the Commission not revoke the Authorization following the closure of the public hearing, the Commission shall determine the extension of time for the continued validity of the Authorization.

For information about compliance, contact Code Enforcement, Planning Department at 415-575-6863, www.sf-planning.org.

3. **Diligent pursuit.** Once a site or Building Permit has been issued, construction must commence within the timeframe required by the Department of Building Inspection and be continued diligently to completion. Failure to do so shall be grounds for the Commission to consider revoking the approval if more than three (3) years have passed since this Authorization was approved.

For information about compliance, contact Code Enforcement, Planning Department at 415-575-6863, www.sf-planning.org.

4. **Extension.** All time limits in the preceding three paragraphs may be extended at the discretion of the Zoning Administrator where implementation of the project is delayed by a public agency, an appeal or a legal challenge and only by the length of time for which such public agency, appeal or challenge has caused delay.

For information about compliance, contact Code Enforcement, Planning Department at 415-575-6863, www.sf-planning.org.

5. **Conformity with Current Law.** No application for Building Permit, Site Permit, or other entitlement shall be approved unless it complies with all applicable provisions of City Codes in effect at the time of such approval.

For information about compliance, contact Code Enforcement, Planning Department at 415-575-6863, www.sf-planning.org.

6. **Mitigation Measures**. Mitigation measures described in the MMRP for the Eastern Neighborhoods Plan EIR (Case No. 2004.0160E) attached as Exhibit C are necessary to avoid

potential significant effects of the proposed project and have been agreed to by the project sponsor.

For information about compliance, contact Code Enforcement, Planning Department at 415-575-6863, www.sf-planning.org.

- 7. **Final Materials.** The project Sponsor shall continue to work with Planning Department on the building design. Final materials, glazing, color, texture, landscaping, and detailing shall be subject to Department staff review and approval. The architectural addenda shall be reviewed and approved by the Planning Department prior to issuance.
  - For information about compliance, contact the Case Planner, Planning Department at 415-558-6378, www.sf-planning.org.
- 8. **Streetscape Plan.** Pursuant to Planning Code Section 138.1, the project Sponsor shall continue to work with Planning Department staff, in consultation with other City agencies, to refine the design and programming of the Streetscape Plan so that the plan generally meets the standards of the Better Streets Plan and all applicable City standards. The project Sponsor shall complete final design of all required street improvements, including procurement of relevant City permits, prior to issuance of first architectural addenda, and shall complete construction of all required street improvements prior to issuance of first temporary certificate of occupancy.

For information about compliance, contact the Case Planner, Planning Department at 415-558-6378, www.sf-planning.org.

#### **PARKING AND TRAFFIC**

- 9. Parking for Affordable Units. All off-street parking spaces shall be made available to Project residents only as a separate "add-on" option for purchase or rent and shall not be bundled with any Project dwelling unit for the life of the dwelling units. The required parking spaces may be made available to residents within a quarter mile of the project. All affordable dwelling units pursuant to Planning Code Section 415 shall have equal access to use of the parking as the market rate units, with parking spaces priced commensurate with the affordability of the dwelling unit. Each unit within the project shall have the first right of refusal to rent or purchase a parking space until the number of residential parking spaces are no longer available. No conditions may be placed on the purchase or rental of dwelling units, nor may homeowner's rules be established, which prevent or preclude the separation of parking spaces from dwelling units.
  - For information about compliance, contact Code Enforcement, Planning Department at 415-575-6863, <a href="https://www.sf-planning.org">www.sf-planning.org</a>.
- 10. **Car Share.** Pursuant to Planning Code Section 166, no fewer than **one (1)** car share space shall be made available, at no cost, to a certified car share organization for the purposes of providing car share services for its service subscribers.
  - For information about compliance, contact Code Enforcement, Planning Department at 415-575-6863, <a href="https://www.sf-planning.org">www.sf-planning.org</a>.

- 11. Bicycle Parking. The project shall provide no fewer than 71 Class 1 bicycle parking spaces and 4 Class 2 bicycle parking spaces as required by Planning Code Sections 155.1 and 155.5, as currently proposed for amendment by Board File No. 130528.
  - For information about compliance, contact Code Enforcement, Planning Department at 415-575-6863, www.sf-planning.org.
- 12. **Parking Maximum.** Pursuant to Planning Code Section 151.1, the project shall provide no more than fifty-three (53) off-street parking spaces.

For information about compliance, contact Code Enforcement, Planning Department at 415-575-6863, www.sf-planning.org.

#### **PROVISIONS**

13. First Source Hiring. The project shall adhere to the requirements of the First Source Hiring Construction and End-Use Employment Program approved by the First Source Hiring Administrator, pursuant to Section 83.4(m) of the Administrative Code. The project Sponsor shall comply with the requirements of this Program regarding construction work and on-going employment required for the project.

For information about compliance, contact the First Source Hiring Manager at 415-581-2335, www.onestopSF.org.

#### **Affordable Units**

- 14. Number of Required Units. Pursuant to Planning Code Section 419 (Tier B), the project is required to provide 20% of the proposed dwelling units as affordable to qualifying households. Pursuant San Francisco Charter Section 16.110 (g) the 20% on-site requirement stipulated in Planning Code Section 419 (Tier B) is reduced by 4% (20% of 20%) to 16%. The project contains 71 units; therefore, 11 affordable units are required. The project Sponsor will fulfill this requirement by providing the 11 affordable units on-site. If the number of market-rate units change, the number of required affordable units shall be modified accordingly with written approval from Planning Department staff in consultation with the Mayor's Office of Housing ("MOH"). For information about compliance, contact the Case Planner, Planning Department at 415-558-6378,
  - www.sf-planning.org or the Mayor's Office of Housing at 415-701-5500, www.sf-moh.org.
- 15. Unit Mix. The project contains 20 studios, 22 one-bedroom, 25 two-bedroom, and 4 threebedroom units; therefore, the required affordable unit mix is 3 studios, 3 one-bedroom, 4 twobedroom, and 1 three-bedroom units. If the market-rate unit mix changes, the affordable unit mix will be modified accordingly with written approval from Planning Department staff in consultation with MOH.
  - For information about compliance, contact the Case Planner, Planning Department at 415-558-6378, www.sf-planning.org or the Mayor's Office of Housing at 415-701-5500, www.sf-moh.org.
- 16. Unit Location. The affordable units shall be designated on a reduced set of plans recorded as a Notice of Special Restrictions on the property prior to the issuance of the first construction permit.

For information about compliance, contact the Case Planner, Planning Department at 415-558-6378, www.sf-planning.org or the Mayor's Office of Housing at 415-701-5500, www.sf-moh.org.

- 17. **Phasing.** If any building permit is issued for partial phasing of the Project, the project Sponsor shall have designated not less than sixteen percent (16%) of the each phase's total number of dwelling units as on-site affordable units.
  - For information about compliance, contact the Case Planner, Planning Department at 415-558-6378, www.sf-planning.org or the Mayor's Office of Housing at 415-701-5500, www.sf-moh.org.
- 18. **Duration.** Under Planning Code Section 415.8, all units constructed pursuant to Section 415.6, must remain affordable to qualifying households for the life of the project.

  For information about compliance, contact the Case Planner, Planning Department at 415-558-6378, <a href="www.sf-planning.org">www.sf-planning.org</a> or the Mayor's Office of Housing at 415-701-5500, <a href="www.sf-moh.org">www.sf-moh.org</a>.
- 19. Other Conditions. The project is subject to the requirements of the Inclusionary Affordable Housing Program under Sections 415 et seq. and 419 of the Planning Code and City and County of San Francisco Inclusionary Affordable Housing Program Monitoring and Procedures Manual ("Procedures Manual"). The Procedures Manual, as amended from time to time, is incorporated herein by reference, as published and adopted by the Planning Commission, and as required by Planning Code Section 415. Terms used in these conditions of approval and not otherwise defined shall have the meanings set forth in the Procedures Manual. A copy of the Procedures Manual can be obtained at the MOH at 1 South Van Ness Avenue or on the Planning Department or Mayor's Office of Housing's websites, including on the internet at: <a href="http://sf-planning.org/Modules/ShowDocument.aspx?documentid=4451">http://sf-planning.org/Modules/ShowDocument.aspx?documentid=4451</a>. As provided in the

Inclusionary Affordable Housing Program, the applicable Procedures Manual is the manual in effect at the time the subject units are made available for sale.

For information about compliance, contact the Case Planner, Planning Department at 415-558-6378, <a href="https://www.sf-planning.org">www.sf-planning.org</a> or the Mayor's Office of Housing at 415-701-5500, <a href="https://www.sf-moh.org">www.sf-moh.org</a>.

- a. The affordable unit(s) shall be designated on the building plans prior to the issuance of the first construction permit by the Department of Building Inspection ("DBI"). The affordable unit(s) shall (1) reflect the unit size mix in number of bedrooms of the market rate units, (2) be constructed, completed, ready for occupancy and marketed no later than the market rate units, and (3) be evenly distributed throughout the building; and (4) be of comparable overall quality, construction and exterior appearance as the market rate units in the principal project. The interior features in affordable units should be generally the same as those of the market units in the principal project, but need not be the same make, model or type of such item as long they are of good and new quality and are consistent with then-current standards for new housing. Other specific standards for on-site units are outlined in the Procedures Manual.
- b. If the units in the building are offered for sale, the affordable unit(s) shall be sold to first-time home buyer households, as defined in the Procedures Manual. The units shall be priced to be affordable to households whose gross annual income, adjusted for household size, does not

exceed ninety (90) percent of Area Median Income under the income table called "Maximum Income by Household Size derived from the Unadjusted Area Median Income for HUD Metro Fair Market Rent Area that contains San Francisco." The initial sales price of such units shall be calculated according to the Procedures Manual. Limitations on (i) reselling; (ii) renting; (iii) recouping capital improvements; (iv) refinancing; and (v) procedures for inheritance apply and are set forth in the Inclusionary Affordable Housing Program and the Procedures Manual.

- c. The project Sponsor is responsible for following the marketing, reporting, and monitoring requirements and procedures as set forth in the Procedures Manual. MOH shall be responsible for overseeing and monitoring the marketing of affordable units. The project Sponsor must contact MOH at least six months prior to the beginning of marketing for any unit in the building.
- d. Required parking spaces shall be made available to initial buyers or renters of affordable units according to the Procedures Manual.
- e. Prior to the issuance of the first construction permit by DBI for the Project, the project Sponsor shall record a Notice of Special Restriction on the property that contains these conditions of approval and a reduced set of plans that identify the affordable units satisfying the requirements of this approval. The project Sponsor shall promptly provide a copy of the recorded Notice of Special Restriction to the Department and to MOH or its successor.
- f. The project Sponsor has demonstrated that it is eligible for the On-site Affordable Housing Alternative under Planning Code Section 415.6 instead of payment of the Affordable Housing Fee, and has submitted the Affidavit of Compliance with the Inclusionary Affordable Housing Program: Planning Code Section 415 to the Planning Department stating that any affordable units designated as on-site units shall be sold as ownership units and will remain as ownership units for the life of the Project.
- g. If the project Sponsor fails to comply with the Inclusionary Affordable Housing Program requirement, the Director of DBI shall deny any and all site or building permits or certificates of occupancy for the development project until the Planning Department notifies the Director of compliance. A Project Sponsor's failure to comply with the requirements of Planning Code Section 415 et seq. shall constitute cause for the City to record a lien against the development project and to pursue any and all available remedies at law.

If the project becomes ineligible at any time for the On-site Affordable Housing Alternative, the project Sponsor or its successor shall pay the Affordable Housing Fee prior to issuance of the first construction permit. If the project becomes ineligible after issuance of its first construction permit, the project Sponsor shall notify the Department and MOH and pay interest on the Affordable Housing Fee at a rate equal to the Development Fee Deferral Surcharge Rate in Section 107A.13.3.2 of the San Francisco Building Code and penalties, if applicable.

20. **Eastern Neighborhoods Infrastructure Impact Fee.** Pursuant to Planning Code Section 423 (formerly 327), the project Sponsor shall comply with the Eastern Neighborhoods Public Benefit Fund provisions through payment of an Impact Fee pursuant to Article 4.

For information about compliance, contact the Case Planner, Planning Department at 415-558-6378, www.sf-planning.org.

#### **MONITORING**

- 21. **Enforcement.** Violation of any of the Planning Department conditions of approval contained in this Motion or of any other provisions of Planning Code applicable to this Project shall be subject to the enforcement procedures and administrative penalties set forth under Planning Code Section 176 or Section 176.1. The Planning Department may also refer the violation complaints to other city departments and agencies for appropriate enforcement action under their jurisdiction. For information about compliance, contact Code Enforcement, Planning Department at 415-575-6863, www.sf-planning.org.
- 22. **Revocation due to Violation of Conditions.** Should implementation of this Project result in complaints from interested property owners, residents, or commercial lessees which are not resolved by the project Sponsor and found to be in violation of the Planning Code and/or the specific conditions of approval for the project as set forth in Exhibit A of this Motion, the Zoning Administrator shall refer such complaints to the Commission, after which it may hold a public hearing on the matter to consider revocation of this authorization.

For information about compliance, contact Code Enforcement, Planning Department at 415-575-6863, www.sf-planning.org.

#### **OPERATION**

- 23. **Sidewalk Maintenance.** The project Sponsor shall maintain the main entrance to the building and all sidewalks abutting the subject property in a clean and sanitary condition in compliance with the Department of Public Works Streets and Sidewalk Maintenance Standards.

  For information about compliance, contact Bureau of Street Use and Mapping, Department of Public Works, 415-695-2017, <a href="http://sfdpw.org">http://sfdpw.org</a>.
- 24. **Community Liaison.** Prior to issuance of a building permit to construct the project and implement the approved use, the project Sponsor shall appoint a community liaison officer to deal with the issues of concern to owners and occupants of nearby properties. The project Sponsor shall provide the Zoning Administrator with written notice of the name, business address, and telephone number of the community liaison. Should the contact information change, the Zoning Administrator shall be made aware of such change. The community liaison shall report to the Zoning Administrator what issues, if any, are of concern to the community and what issues have not been resolved by the project Sponsor.

For information about compliance, contact Code Enforcement, Planning Department at 415-575-6863, www.sf-planning.org.

# EXHIBIT C: MITIGATION MONITORING AND REPORTING PROGRAM (includes text of improvement measures as well)

,	MONITORING AND REPORTING PROGRAM					
Adopted Mitigation Measures	Responsibility for Implementation	Mitigation Schedule	Mitigation Action	Monitoring/ Reporting Responsibility	Monitoring Schedule	
MITIGATION MEASURES						
AIR QUALITY Mitigation Massage 1 Construction Air Quality	Project sponsor,	During	Ensure	Project sponsor,	Considered	
Mitigation Measure 1 – Construction Air Quality The City would also condition project approval such that each subsequent project sponsor would require the contractor(s) to maintain and operate construction equipment so as to minimize exhaust emissions of particulates and other pollutants, by such means as a prohibition on idling motors when equipment is not in use or when trucks are waiting in queues, and implementation of specific maintenance programs to reduce emissions for equipment that would be in frequent use for much of the construction period.	contractor(s)	construction	construction equipment is properly maintained and operated to minimize exhaust emissions	contractor(s) to provide Planning Department with monthly reports during construction period	complete when upon receipt of	
HAZARDS AND HAZARDOUS MATERIALS  Mitigation Measure 2 – Hazardous Building Materials						
The City shall condition future development approvals to require that the subsequent project sponsors ensure that any equipment containing PCBs or DEHP, such as fluorescent light ballasts, are removed and properly disposed of according to applicable federal, state, and local laws prior to the start of renovation, and that any fluorescent light tubes, which could contain mercury, are similarly removed and properly disposed of. Any other hazardous materials identified, either before or during work, shall be abated according to the applicable federal, state, and local laws.	Project sponsor, contractor(s)	Prior to demolition of structures	Ensure equipment containing PCBs or DEHP and other hazardous materials is properly disposed	Project sponsor, contractor(s), DPH, various federal and state agencies	Considered complete when equipment containing PCBs or DEHP or other hazardous materials is properly disposed	

MONITORING AND REPORTING PROGRAM							
Responsibility			Monitoring/				
for	Mitigation	Mitigation	Reporting	Monitoring			
Implementation	Schedule	Action	Responsibility	Schedule			

#### **IMPROVEMENT MEASURES**

#### TRANSPORTATION AND CIRCULATION

Improvement Measures 1: Timing of Proposed On-Street Commercial Loading Spaces

**Adopted Mitigation Measures** 

As an improvement measure to ensure that SFMTA's approval and legislation phase for conversion of three unrestricted on-street parking spaces to commercial loading spaces is completed and new curb regulations implemented prior to the Proposed project's opening, the project sponsor should apply for the commercial vehicle loading zone on 20th Street at the start of construction. The project sponsor would need to apply through the SFMTA's Parking and Traffic Color Curb Program.

Improvement Measure 2: Installation of Eyebolts

As an improvement measure to reduce pole clutter, the project sponsor could review with SFMTA whether it would be appropriate to install eyebolts in the renovated building to support Muni's overhead wire system on 20th Street and/or Third Street would be appropriate.

Improvement Measure 3: Installation of Bicycle Racks on the Adjacent Sidewalk

As an improvement measure to accommodate retail visitors arriving by bicycle, the project sponsor would request that SFMTA install bicycle rack(s) on the sidewalks adjacent to the project site on 20th Street and/or Third Street. The project sponsor would work with SFMTA as to the final number and location of the bicycle racks.

# MONITORING AND REPORTING PROGRAM Responsibility Monitoring/ for Mitigation Mitigation Reporting Monitoring Implementation Schedule Action Responsibility Schedule

# Improvement Measure 4: Coordination of Move-In/Move-Out Activities

and Large Deliveries

As an improvement measure to reduce the potential for parking of delivery vehicles within the travel lane adjacent to the curb lane on Third Street or within the Muni bus layover on 20th Street, residential move-in and move-out activities should be scheduled. Moving trucks should be parked on the south side of 20th Street within the proposed commercial loading zone, and curb parking should be reserved through SFMTA. In addition, larger deliveries should be scheduled and coordinated through building management.

**Adopted Mitigation Measures** 

415 551.7610 T 415 551.7611 F

July 30, 2013

To: San Francisco Planning Commissioners

From: Partners, Build Inc.

Re: Request for Section 329 Large Project Authorization for 2290 3rd Street Project

#### Commissioners,

Build Inc. is requesting that the Planning Commission review and approve the Large Project Authorization for the abovementioned project at its August 8<sup>th</sup> Planning Commission meeting. The project is described below:

#### **Key Facts:**

- 71-unit, 68'-tall project, with 6 ground-level townhomes and 1,517-sf corner retail space
- The project is fully Code compliant and seeks one Section 329 modification. This
  modification is required because of the rear yard being higher than the level of the lowest
  residential units.
- 16% Inclusionary BMR unit requirement provided on-site
- The design includes 4 three-bedroom units (as part of the 40% two-bedroom requirement)
- All open space is provided on-site in a combination of rear yard gardens and roof-top decks
- Approx. 0.6 parking spaces per unit provided in a podium garage wrapped with active uses.
- Provides substantial pedestrian streetscape and active use improvements to 3<sup>rd</sup> Street, including a seven-foot-deep garden setback adjacent to ground floor townhomes
- Rear yard design incorporates several "good neighbor" features suggested by the Little Italian School to protect and even enhance the adjoining playground area
- The 20<sup>th</sup> Street garage entrance was designed in close cooperation with SFMTA staff to
  ensure that auto access would not interfere with operations at the 22-Fillmore trolley bus
  terminus and to include a new on-site restroom dedicated to MUNI drivers
- The existing 14,050-sf parcel is currently occupied by a single-story, 4,014-sf building and surface parking lot and located in an UMU, 68-X Height & Bulk District

#### Design Inspiration:

The history of Dogpatch is a story of transformations. Serpentine ridges were flattened to fill meandering coves; the hillside communities of Potrero Point and Irish Hill sprouted and then

dispersed to make way for burgeoning maritime industries at Pier 70. With the rise of the automobile and the City's southward expansion, Kentucky Street became Third Street and was widened, stripping its western frontage of its previous character (including eliminating about 20 feet of depth from our project site). By the 1990's new developments began filling in gaps along the 3<sup>rd</sup> Street corridor with unremarkable, repetitive structures.

Dogpatch is transforming again. With the passage of the Eastern Neighborhoods Plan in 2008, the planned transition of the slow and circuitous T-light rail into the more timely, direct and frequent Central Subway line, the future re-development of Pier-70, our proposed development site, located at the corner of 20<sup>th</sup> and Third Streets immediately adjacent to a light rail stop and the terminus of the 22-Fillmore trolley bus, is now an important transit and pedestrian gateway: a cross-roads linking the Dogpatch Historic District and Pier-70 to Mission Bay and Downtown San Francisco. The design of 2290 3<sup>rd</sup> Street gives expression to this important node along what has been to date, an unremarkable but crucial transit boulevard.

#### Marking the Corner:

The design begins with the streets and a carefully calibrated response to them. Wrapping the corner, a double-height commercial / retail space extends across Third the existing commercial district to the east along 20<sup>th</sup>. At the terminus of the 22 Fillmore trolley bus line and the future turnaround of the "T-short" Central Subway light-rail line, this retail location will become a nighttime beacon and neighborhood-gathering place.

#### Activating the Streets:

Along Third Street, the experience of the existing narrow sidewalk is visually broadened with a generous 7-foot garden setback fronting six double-height townhomes. Each townhome is expressed on the street by individual gateway entrances through a 4'-tall wall and railing system providing a clear delineation between the public and private realm. Car and loading access has been fine-tuned to have minimum impact on the street scape and transit operations.

#### Different Rhythms:

65 new homes are lifted above a 17'-tall podium of activated street frontage. Over the lobby on Third Street, the building massing is split open with a 15-foot wide verdant courtyard. This court is planted with a specimen tree and framed by vertical gardens along its walls extending up to the roof. This vertical landscape spreads laterally across common roof decks and garden plots for residents.

Far from a routine stack of identical apartments, the dwellings are varied and expressed in two, three, and four story bay windows and alcoves that push and pull from the face of the building. Each of the three planes —the bay, the alcove and the building face— is rendered in its own material palette: patinated zinc in the alcoves, crisp white framed bay windows, and polychromatic panels along the building's property line face that pick-up hues from the surroundings. Four of the bay windows, including the corner at 3<sup>rd</sup> and 20<sup>th</sup>, extend up past the 68'-roofline into roof access penthouses and give the building a jaunty profile against the sky. The overall effect is heterogeneous but ultimately unifying—like the character of the neighborhood itself.

#### **Project History:**

Build Inc. took control of the project from its prior owners in December 2012, inheriting an EE application and project design that was originally submitted to the Planning Department in 2005. The original project suffered a series of delays and setbacks over the past seven years, in part because it was submitted prior to final adoption of the Central Waterfront Eastern Neighborhoods Plan. Within weeks of starting work, Build Inc. met with Planning staff, reviewed the original PPA response, and completely redesigned the project to eliminate the need for any exceptions and/or modifications from the Planning Code and to successfully address concerns raised by the neighborhood and SFMTA.

#### **Strong Neighborhood Support:**

Build Inc. has a long history working creatively, cooperatively and successfully with the Dogpatch community, beginning with our groundbreaking 142-unit *Homes at Esprit Park* project immediately adjacent to Esprit Park and recently completed in 2008. One of our partners, Loring Sagan, spearheaded the successful restoration and redevelopment of "The Yellow Building," located at the corner of 22<sup>nd</sup> Street and Minnesota Streets, which is now home to his wife's *Piccino Restaurant and Café*, now a beloved neighborhood institution.

As part of our design process, we met extensively with key stakeholders from the community, including presenting multiple times at Dogpatch Neighborhood Association (DNA) meetings, ultimately earning their unanimous support. We have also met extensively with the staff and Board of the *La Piccola Scuola Italiana*, a private preschool through first-grade Italian language school located immediately to the west of the project site. We have earned their Board's support by thoughtfully addressing their design and construction-related concerns.

Finally, it bears repeating that we worked extensively with SFMTA staff to resolve potential transit conflicts related to the project's original design submittal. We are proud of the 'win-win' solution we devised, especially because we avoided having to locate the building's garage entrance on 3<sup>rd</sup> Street, which would have severely impaired the safety and attractiveness of this newly emerging transit boulevard for generations.

Thanks for your attention to this matter.

Sincerely,

Lou Vasquez Build Inc.

From:

Joe Wadcan <joe@wadcan.com>

Sent:

Wednesday, July 31, 2013 12:48 PM

To:

Teague, Corey

Cc:

planning@rodneyfong.com; cwu.planning@gmail.com; wordweaver21@aol.com;

plangsf@gmail.com; richhillissf@yahoo.com; mooreurban@aol.com;

hs.commish@yahoo.com

Subject:

2290 Third Street Project - Letter of support

Mr. Teague,

As a resident and Dogpatch Neighborhood Association (DNA) member, I wanted to express my support for this housing project. While a few loud members of DNA are against any development, myself and many others are in support such a development. Our neighborhood is in dire need to basic services and bringing more housing is the way to do it, so long as it is responsibly done. I personally like the way this building uses space, as well as the exterior. It's a good thing for Dogpatch and in a small way, SF as a whole. I hope it gets approved,

Joe (Resident of 25th St)

From:

Michaela Hug-Nelsen < mhugnelsen@gmail.com>

Sent:

Tuesday, July 30, 2013 4:58 PM

To:

Teague, Corey

Cc:

planning@rodneyfong.com; cwu.planning@gmail.com; wordweaver12@aol.com;

plangsf@gmail.com; richhillissf@yahoo.com; mooreurban@aol.com;

hs.commish@yahoo.com

Subject:

2290 Third St.

Dear Mr Teague and Planning Commissioners,

As a resident of Dogpatch, I am writing to express my support for Build Inc's residential project at 2290 Third Street.

The Build Inc team has been forthcoming, inclusive and responsive to the local community. They have shared their concepts every step of the way, and have listened to the neighbors and incorporated many of our suggestions. The have consistently been open and responsive to us as a community, and I am confident that they will continue to do so, if they move forward with this project.

This project will be a positive addition to our neighborhood, as it will uphold the standard for high-quality design that our neighborhood currently supports. We are an eclectic neighborhood, rich in art, creativity and design and I am confident that Build Inc has held that as a priority throughout their design process. Our neighborhood is definitely growing, and I think it is so very important that we carefully review any sizable additions to it. When this proposal is heard on August 8th, I hope that you will approve this project so that work may commence soon, and we may set a standard for other additions to the neighborhood.

Thank you for all that you do for us as a community!

Sincerely,
Michaela Hug-Nelsen
mhugnelsen@gmail.com

From: Amy Kepler <amydkepler@gmail.com>

**Sent:** Tuesday, July 30, 2013 10:54 AM

**To:** Teague, Corey

**Cc:** planning@rodneyfong.com; cwu.planning@gmail.com; wordweaver21@aol.com;

plangsf@gmail.com; richhillissf@yahoo.com; mooreurban@aol.com;

hs.commish@yahoo.com

**Subject:** Support for Plans for 2290 Third Street (Dogpatch)

Dear Mr. Teague and Planning Commissioners,

As a resident of the Dogpatch, I am writing to express my enthusiastic support for Build Inc's proposed residential project at 2290 Third Street that will be heard at Planning Commission on August 8.

I have attended the Dogpatch Neighborhood Association meetings when Build Inc has presented the 2290 Third Street project, and have appreciated the extraordinary patience and dedication Build has demonstrated in hearing neighbors' questions and concerns.

The development team has been forthcoming, inclusive and responsive to the local community, from sharing their initial concepts to incorporating specific suggestions from the neighbors. They have consistently been responsive and creative as they develop and refine their plans

I am in enthusiastic support of the project for a variety of reasons:

- It's an example of smart, sustainable urban development. Many Dogpatch residents have adopted a NIMBY attitude to any development and don't want to be part of the solution to San Francisco's housing shortage. I am, in fact, excited to have this project in my backyard!
- More people = a safer Dogpatch. As a woman who commutes on Caltrain and needs to walk around my neighborhood after dark, I would love to feel as confident walking down 3<sup>rd</sup> street at 9 pm as I do on Valencia or Fillmore. Let's work to make our neighborhood more activated!
- The design contributes to the architectural diversity and interest of the Dogpatch.

#### I hope that you will approve this project so that work may commence as soon as possible!

Thank you for your support for a positive addition to our neighborhood.

Sincerely,

Amy Kepler 895 Indiana St. San Francisco, CA 94107 phone: 802-233-7226

From: Julie Hamilton <juliebethhamilton@gmail.com> Sent: Tuesday, July 30, 2013 11:13 AM To: Teague, Corey Cc: planning@rodneyfong.com; wordweaver21@aol.com; richhillissf@yahoo.com; hs.commish@yahoo.com; cwu.planning@gmail.com; plangsf@gmail.com; mooreurban@aol.com Subject: 2290 Third St. - Build Inc. Dear Mr. Teague and Planning Commissioners, As a resident in Dogpatch, I am writing to express my support for Build Inc's proposed residential project at 2290 Third Street that will be heard at Planning Commission on August 8. This project will be a positive addition to our neighborhood and help set a standard for high-quality design along the 3rd Street transit corridor. Dogpatch is a great neighborhood and we love living there. I would feel much safer and enjoy the neighborhood even more without the abandoned and/or rundown buildings that I pass on my walk home from the T stop at this corner. This is a great step forward. I hope that you will approve this project so that work may commence as soon as possible! Thanks very much for your support for a positive addition to our neighborhood.

968 Minnesota Street

Sincerely,

Julie Hamilton

From:

Dianne Riccomini < diannericcomini@gmail.com>

Sent:

Monday, July 29, 2013 2:32 PM planning@rodneyfong.com

To: Cc:

Teague, Corey; cwu.planning@gmail.com; wordweaver21@aol.com; plangsf@gmail.com; richhillissf@yahoo.com; mooreurban@aol.com;

hs.commish@yahoo.com

Subject:

2290 Third Street residential project

Dear President Fong, Commissioners Wu, Antonini, Borden, Hillis, Moore, and Sugaya, and Mr. Teague:

We are co-owners of commercial and residential property in Dogpatch. We write in connection with the proposal by Build, Inc. for a residential project at 2290 Third Street. This proposal will be heard by the Commission on August 8, 2013.

Build, Inc. has substantial roots in the Dogpatch District, as do we. Build, Inc. has been forthcoming in its outreach to the community and has been responsive to comments, questions, and concerns expressed during the refinement of its project.

We are confident that the project will be a positive enhancement to the District and will inspire other developers to match its high quality. We thus strongly support this project, and we urge the staff to recommend approval and the Commission to approve the project.

Thank you for your consideration.

Dianne Riccomini diannericcomini@gmail.com

Silvano Marchesi silvano.basson@gmail.com

From: Sher Rogat <sher@piccinocafe.com>

**Sent:** Thursday, July 18, 2013 6:42 PM

**To:** Teague, Corey

**Cc:** planning@rodneyfong.com; cwu.planning@gmail.com; wordweaver21@aol.com;

plangsf@gmail.com; richhillissf@yahoo.com; mooreurban@aol.com;

hs.commish@yahoo.com

**Subject:** 2290 Third Street

#### Dear Mr. Teague and Planning Commissioners,

As a Dogpatch business owner, I'm writing to express my support for Build Inc's proposed residential project at 2290 Third Street that will be heard at Planning Commission on August 8.

The Build Inc team has been completely forthcoming and responsive to the local community, from sharing their initial concepts to incorporating specific suggestions from the neighbors. They have consistently been responsive to the neighborhood as they develop and refine their plans.

This project will be a wonderful addition to our neighborhood and help set a standard for high-quality design along the 3rd Street transit corridor. I hope that you will approve this project so that work may commence as soon as possible!

Thanks very much for your support for a positive addition to our neighborhood.

Sincerely,

Sheryl Rogat

Piccino 1001Minnesota SF, CA. 94107 415.824.4224 xt 11

From:

Margherita Sagan <margherita@piccinocafe.com>

Sent:

Thursday, July 18, 2013 4:37 PM

To:

Teague, Corey

Subject:

2290 Third Street Project

Dear Mr. Teague and Planning Commissioners,

As a business owner in Dogpatch, I am writing to express my support for Build Inc.'s proposed residential project at 2290 Third Street that will be heard at Planning Commission on August 8.

The Build Inc. team has been forthcoming, inclusive and responsive to the local community, from sharing their initial concepts to incorporating specific suggestions from the neighbors. Over several years they have developed understanding and appreciation for the unique character of this neighborhood.

This project will be a positive addition to our neighborhood and help set a standard for high-quality design along the 3rd Street transit corridor. I hope that you will approve this project so that work may commence as soon as possible!

Thanks very much for supporting a positive addition to our neighborhood.

Sincerely,

Margherita Stewart Sagan Co-Owner Piccino

Margherita Stewart Piccino 1001 Minnesota Street San Francisco, CA 94107 415.824.4224 ext. 12 www.piccinocafe.com

From:

Wayne Garcia <wayne@digwinesf.com>

Sent:

Thursday, July 18, 2013 1:31 PM

To:

Teague, Corey

Cc:

planning@rodneyfong.com; cwu.planning@gmail.com; wordweaver21@aol.com;

plangsf@gmail.com; richhillissf@yahoo.com; mooreurban@aol.com;

hs.commish@yahoo.com

Subject:

2290 Third Street

**Attachments:** 

Dig card final.pdf

Dear Mr. Teague and Planning Commissioners,

As a Dogpatch business owner, I'm writing to express my support for Build Inc's proposed residential project at 2290 Third Street that will be heard at Planning Commission on August 8.

The Build Inc team has been forthcoming, inclusive and responsive to the local community, from sharing their initial concepts to incorporating specific suggestions from the neighbors. They have consistently been responsive and creative as they develop and refine their plans.

This project will be a positive addition to our neighborhood and help set a standard for high-quality design along the 3rd Street transit corridor. I hope that you will approve this project so that work may commence as soon as possible!

Thanks very much for your support for a positive addition to our neighborhood.

Sincerely, Wayne Garcia DIGWine SF 1005 Minnesota Street

SAN FRANCSICO, CALIFORNIA

PLANNING COMMISSION GRAPHICS PACKAGE 30 JULY 2013





### SAN FRANCSICO, CALIFORNIA

#### TABLE OF CONTENTS

Project data Summary Sheet	Page 2
Design narrative:	Page 3-4
Project Context	Page 5
Site Photographs:	Pages 6
Site Aerial:	Page 7
Street Montage:	Page 8
Architectural Renderings:	Pages 9-12
Architectural Drawings:	Page 13-30

#### SAN FRANCSICO, CALIFORNIA

#### PROJECT DATA SUMMARY SHEET

Parcel: Block/Lot 4059/009

Parcel Dimensions / Area 81' x 170' / 14,050 sq.ft.

Zoning: Use District UMU;

Life Science and Medical Special Use District

Zoning: Height/Bulk District 68-X

Gross Building Area: approximate 59,682 sq.ft.

Residential Floor Area: 66,841 sq.ft.

Commercial Floor Area: 1,517 sq.ft.

Residential Dwelling Units: 71 total

3 bedroom units46% of total2 bedroom units2535% of total1 bedroom units2231% of totalStudio units2028% of total

Residential Useable Open Space

Private Useable Open Space 800 sq.ft.

Common Useable Open Space 4,880 sq.ft.

Building Height / Stories 68' / 6 stories not including parapets, access or

mechanical penthouses.

Occupancy Class / Construction Type R-2,B,S / Type III-A Sprinkered

SAN FRANCSICO, CALIFORNIA

DESIGN NARRATIVE

#### Introduction

The history of Dogpatch is a story of transformations. Serpentine ridges were flattened to fill meandering coves; the hillside communities of Potrero Point and Irish Hill sprouted and then dispersed to make way for burgeoning maritime industries at Pier 70. With the rise of the automobile and the City's southward expansion, Kentucky Street became Third Street and was widened by 20-feet, stripping its western frontage (including the Project site), of its previous character. By the 1990's new developments began filling in gaps along the 3<sup>rd</sup> Street corridor with unremarkable, repetitive structures.

Dogpatch is transforming again. With the passage of the Eastern Neighborhoods Plan in 2008, the planned transition of the slow and circuitous T-light rail into the more timely, direct and frequent Central Subway line, the future re-development of Pier-70, our proposed development site, located at the corner of 20<sup>th</sup> and Third Streets immediately adjacent to a light rail stop and the terminus of the 22-Fillmore trolley bus, is now an important transit and pedestrian gateway: a cross-roads linking the Dogpatch Historic District and Pier-70 to Mission Bay and Downtown San Francisco. The design of 2290 3<sup>rd</sup> Street gives expression to this important node along what has been to date, an unremarkable but crucial transit boulevard.

#### Activating the Streets

The design begins with the streets and a carefully calibrated response to them. Wrapping the corner, a double-height commercial / retail space extends across the existing commercial district along 20<sup>th</sup> Street. At the terminus of the 22 Fillmore trolley bus line and the future turnaround of the "T-short" Central Subway light-rail line, this retail location will become a nighttime beacon and neighborhood-gathering place.

Along Third Street, the experience of the existing narrow sidewalk is visually broadened with a generous 7-foot garden setback fronting six double-height townhomes. Each townhome is expressed on the street by individual gateway entrances through a 4'-tall wall and railing system providing a clear delineation between the public and private realm. Car and loading access has been fine-tuned to have minimum impact on the street scape and transit operations.

#### Massing & Contextual Response

65 additional homes are lifted above the 17'-tall podium of activated street frontage. The massing along Third street is 68 feet tall and compliments the 72-foot tall American Can Building and the six story Potrero Launch development. Along the Third street frontage, the building massing is split in half by a 15-foot wide verdant courtyard. This court is planted with a specimen tree and framed by vertical gardens along its walls extending up to the roof. This vertical landscape then spreads laterally across common roof decks and garden plots for residents.

Anchoring the north and south ends of the Third Street frontage, three story volumes clad in warmhued terra cotta panels reflects the scale and height of the older masonry structures across Third and 20<sup>th</sup> streets. At the corner, this volume wraps over the retail and along the 20<sup>th</sup> street frontage establishing a dialog with the adjacent school, the historic police station and the older warehouse building across 20<sup>th</sup>.

#### Different Rhythms

Far from a routine stack of identical apartments, the dwellings are varied and expressed in two, three, and four story bay windows and alcoves that push and pull from the face of the building. Each of the three planes –the bay, the alcove and the building face— is rendered in its own material palette: patinated zinc in the alcoves, crisp white framed bay windows, and polychromatic panels along the building's property line face that pick-up hues from the surroundings. Four of the bay windows, extend up past the 68'-roofline into roof access penthouses. The tallest of these marks the corner of 3<sup>rd</sup> street and 20<sup>th</sup> street. The overall effect is heterogeneous but ultimately unifying—like the character of the neighborhood itself.

# **Project Context**



key transit & key routes



# Site Photographs



View of Site facing West along 20th Street



American Can Building with Historic Police Station



Potrero Launch Development







## Street Montage





#### 3rd Street East Side Elevation



#### 3rd Street West side Elevation









20th Street-South side Elevation



Perspective Looking North-West from Third Street

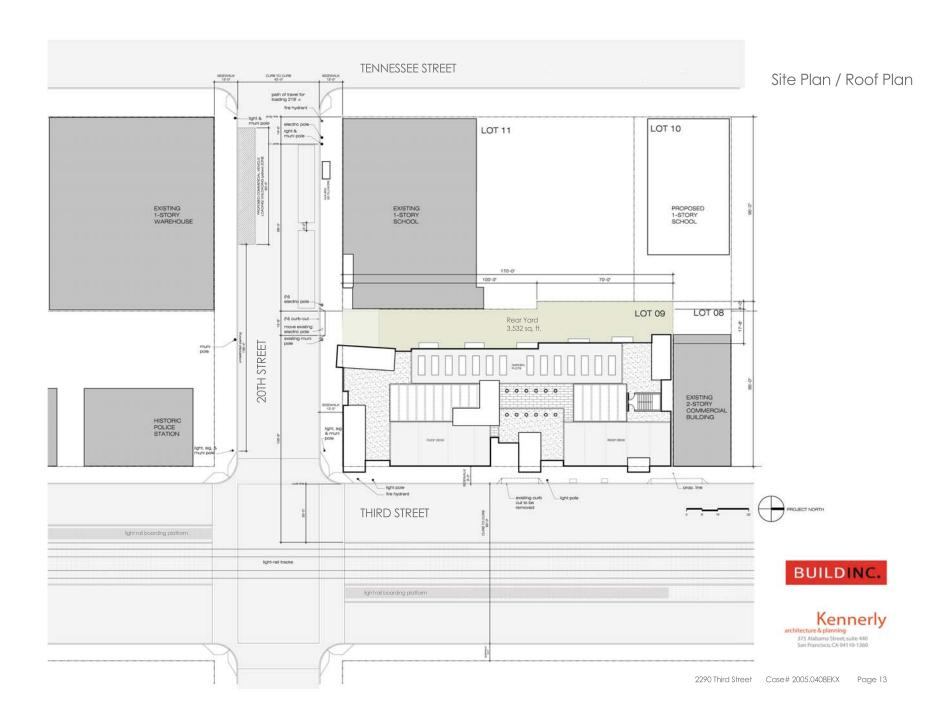




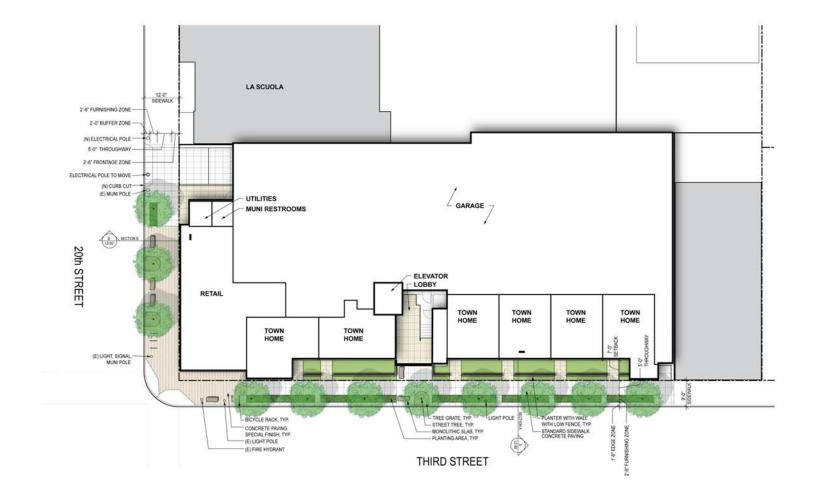
Detail View of Vertical Gardens from Third Street

View of Third Street Frontage at Townhomes





### Ground Floor Streetscape







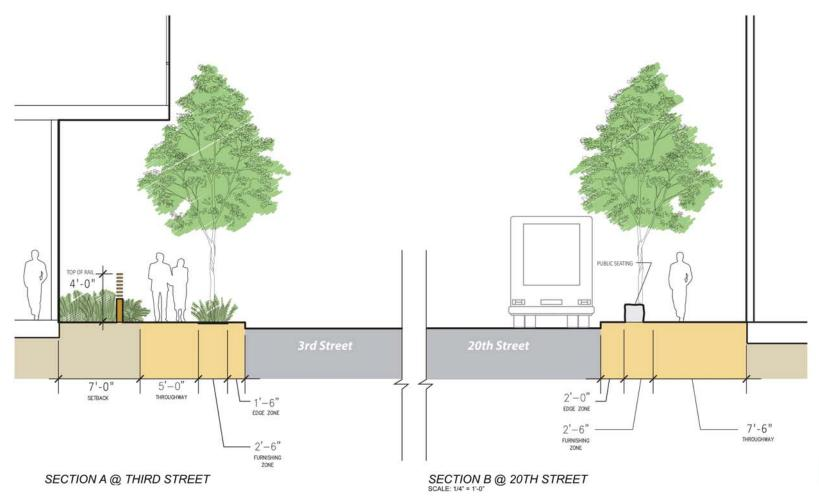
### Podium Rear Yard Landscape







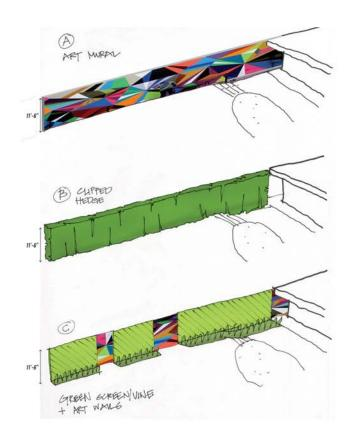
### Streetscape Sections

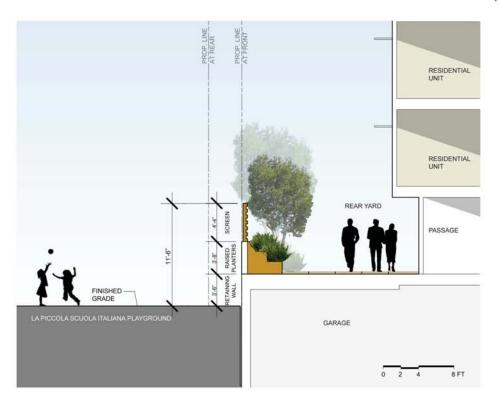






Rear Yard and Playground Section/Privacy Screen Design Options

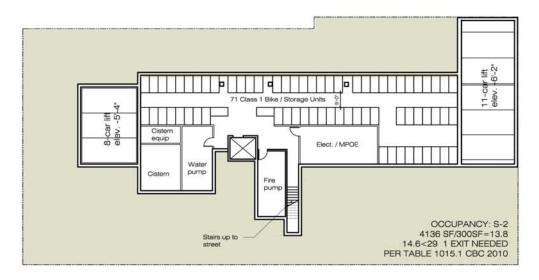








## **Basement Floor Plan**



Approximate Excavation Volumes:

Numbers are based on an additional 18-inch depth between finished floor and sub-grade with no overage, and no other structural slabs, footings, utilities or site drainage excavation factored in.

North Parking Pit: 1,153 s.f. x 3' depth =

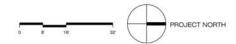
3,459 cf = 128 cy

South Parking Pit: 614 s.f. x 3' depth =

1,842 cf = 68 cy

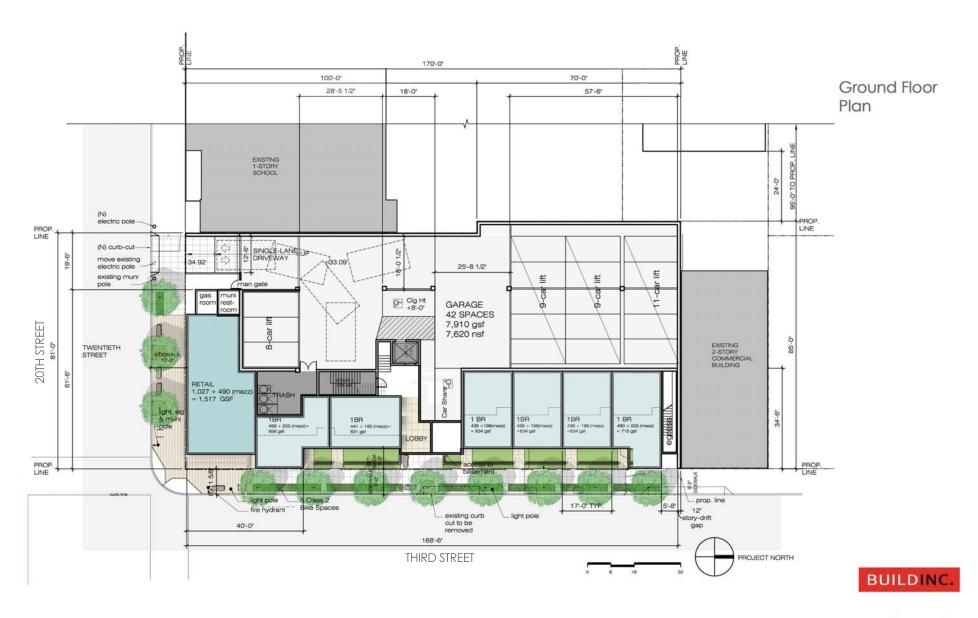
3,427 s.f. x 6'-6" depth = Basement:

22,618 cf = 838 cy



















### Fourth Floor Plan





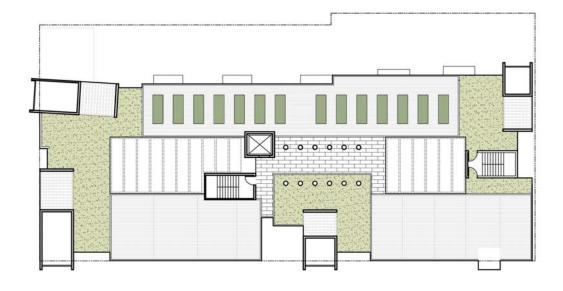




### Sixth Floor Plan











# 3rd Street Elevation







## 20th Street Elevation







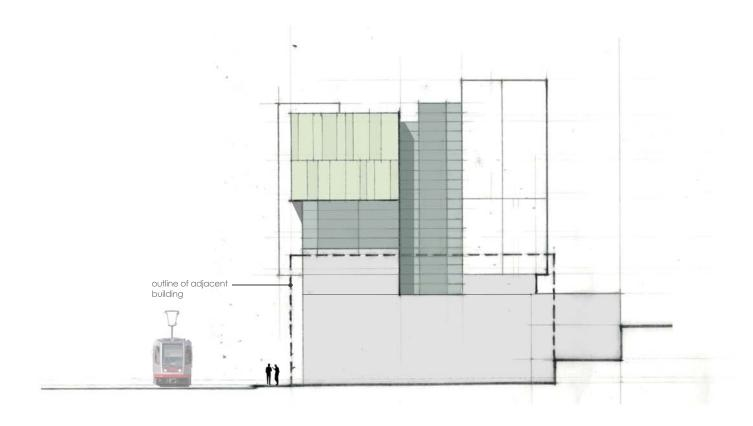
Rear Yard Elevation







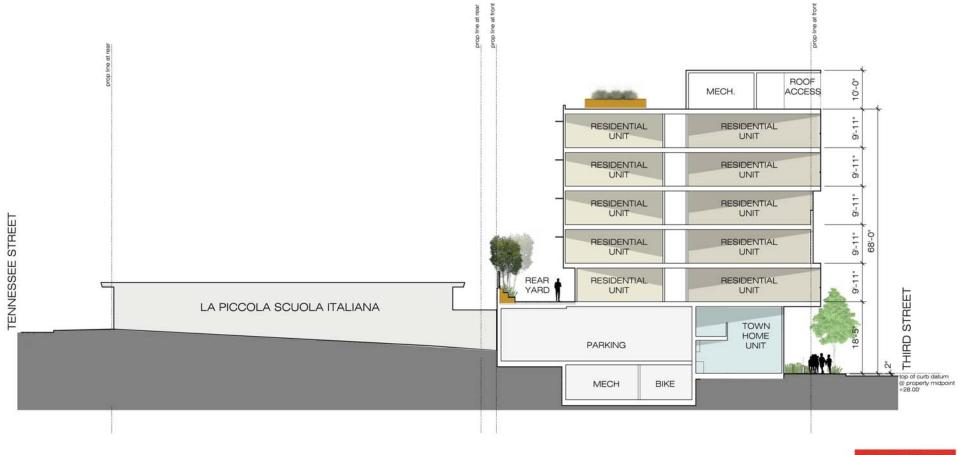
# North Elevation







## Section - A







## Section-B

