16TH ST BART PLAZA STATIONARY ACTIVITY

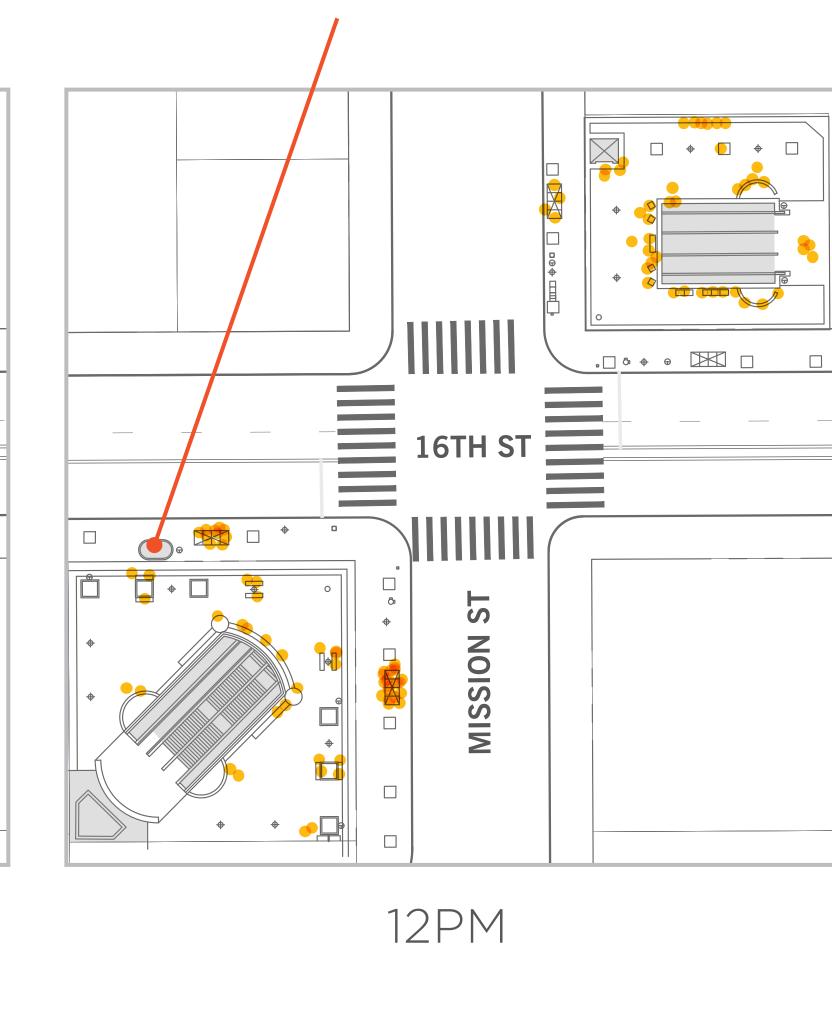
In May 2014, the Planning Department engaged in a significant effort of conducting a Public Life Survey on 16th street and 24th Street BART plazas. As part of this survey, volunteers observed and documented activities on both plazas between 8 am to 8 pm. The series of maps below indicate where people were observed on these plazas at each hour. (Please note that for today's presentation we are only showing information until 4 pm).

The goal of these observations is to inform any programming or design ideas that the community would like to pursue on the plazas and the surrounding areas. The *Mission Public Life* team has held multiple community focus groups specifically on the 16th Street BART plazas to help spur a community driven effort to introduce new programming and new potential design elements. Please read about this effort on the 16th Street Plazas Focus Group Summary flyer.

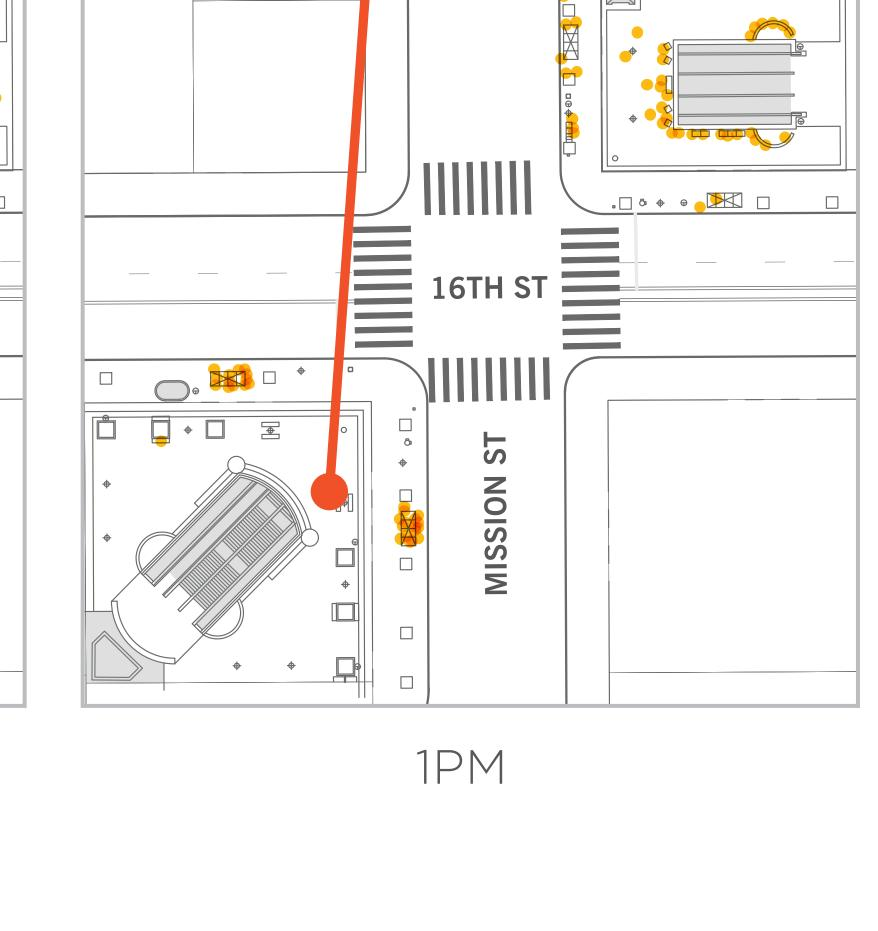
WEEKDAY (ONE COLORED CIRCLE REPRESENTS ONE PERSON)

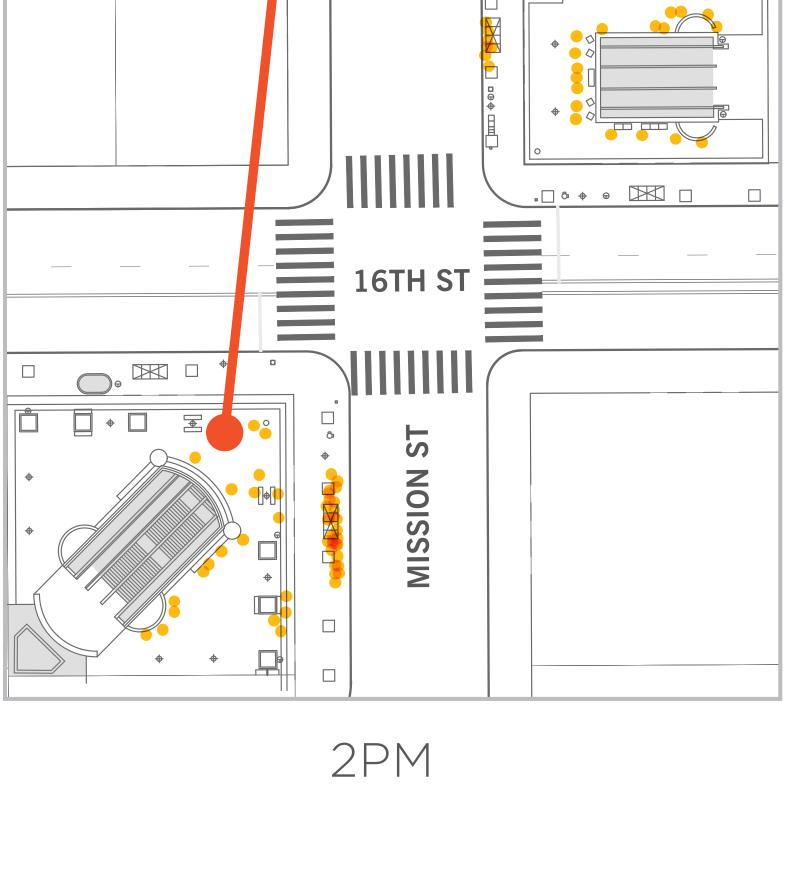


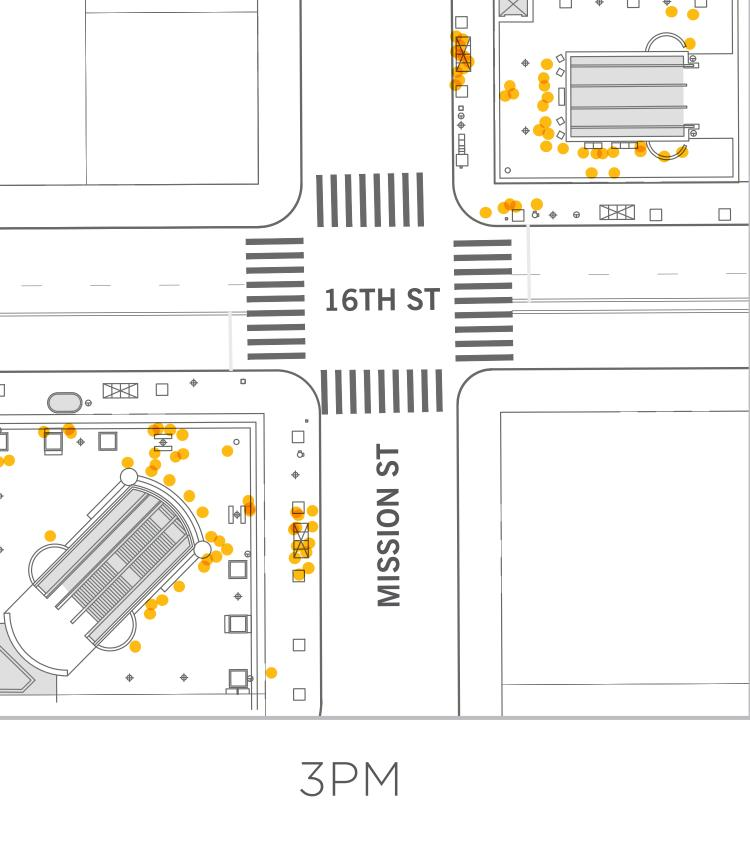


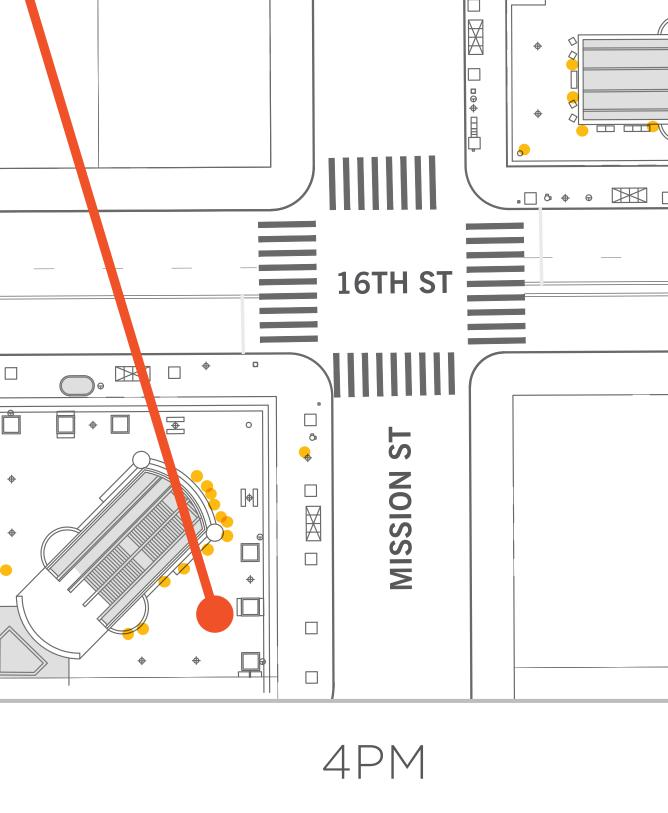


PUBLIC TOILET

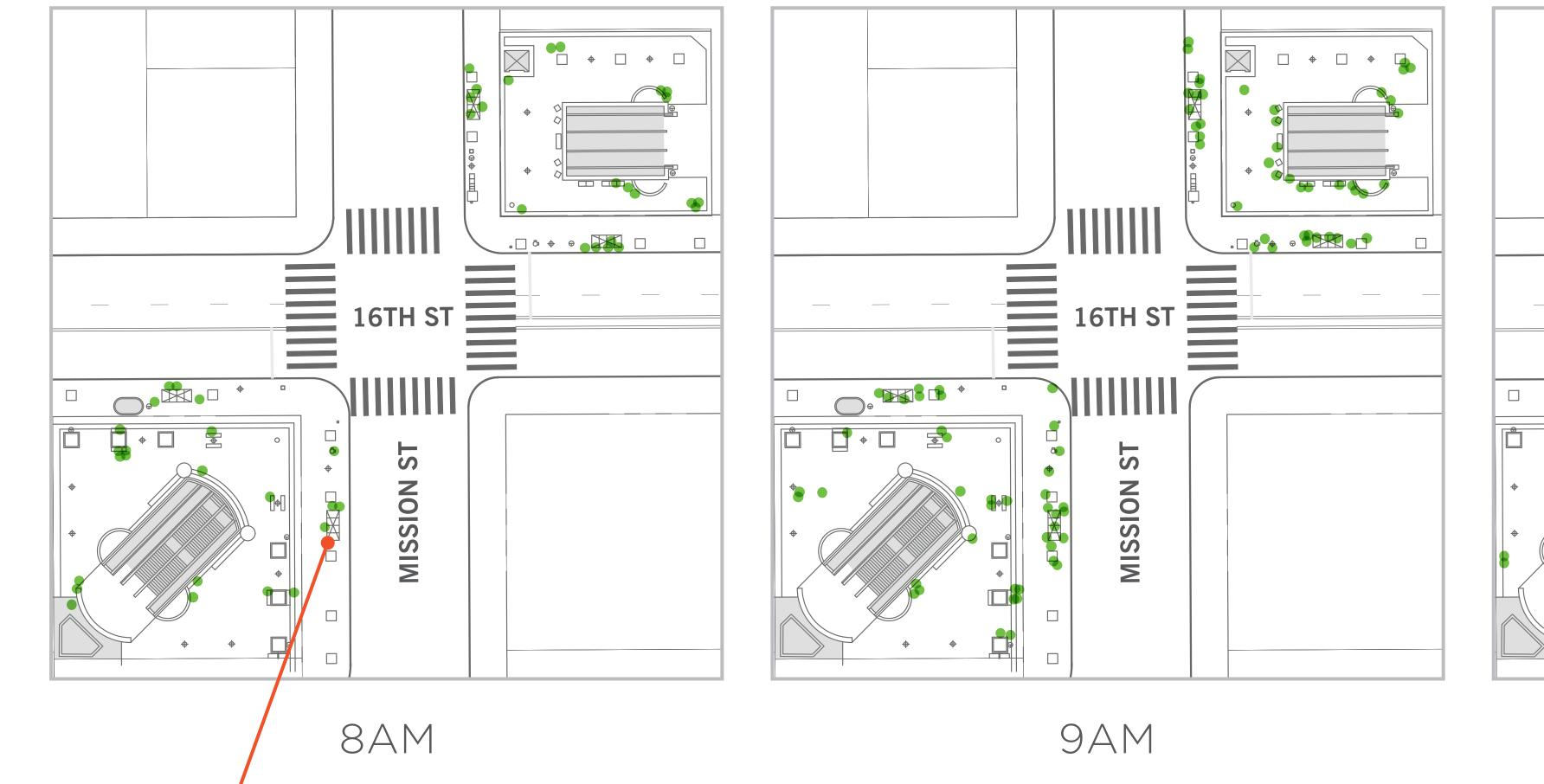








WEEKEND (ONE COLORED CIRCLE REPRESENTS ONE PERSON)







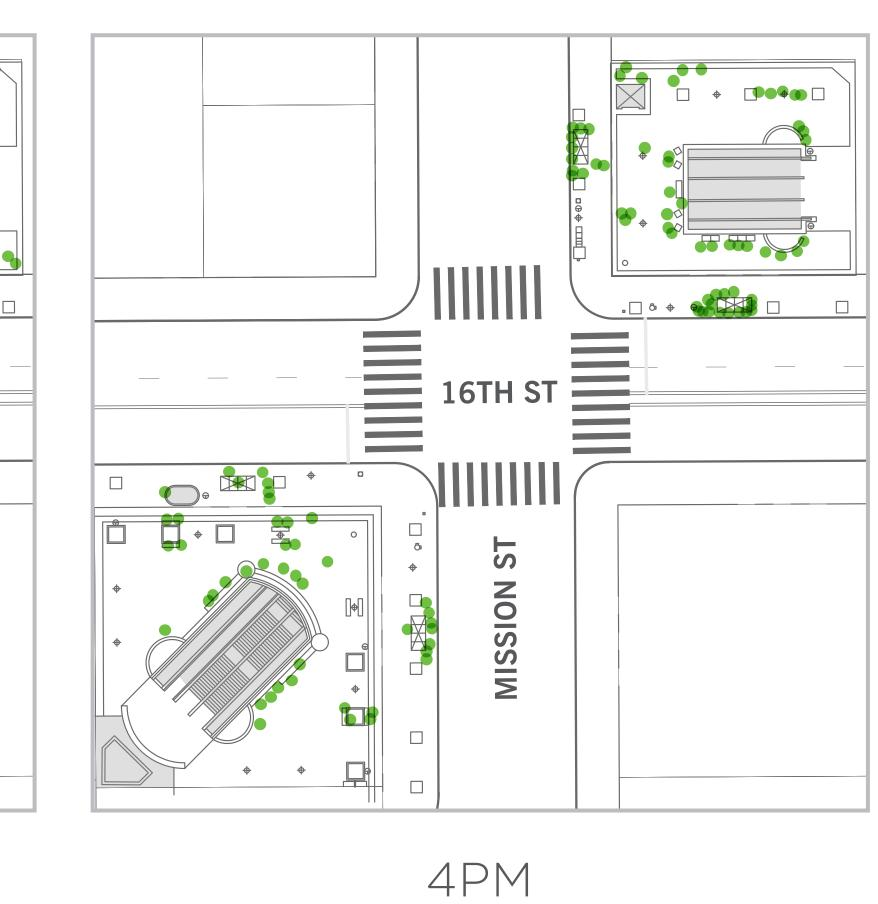






BUS SHELTER





PUBLIC LIFE PLAN









BUS SHELTER